

Statement of Environmental Particulars for The Wash Shoreline Management Plan 2

Issued August 2010

Contents

Section 1 – Introduction	3
Purpose of this SEA Statement of Environmental Particulars	3
Section 2 – Background	3
The Wash Shoreline Management Plan 2	3
Strategic Environmental Assessment	
Section 3 - Alternatives	
Section 4 – Integration of Environmental Considerations	
The Scoping Report (April 2009)	
The Environmental Report (August 2009) and Addendum (March 2010)	
Section 5 – Influence of the Environmental Report	
Section 6 – Consultation	
Consultation Relating to the Historic Environment	
Section 7 - Environmental Monitoring Measures for the Implementation of this Projection	
Effects on the integrity of international sites	22
Effects on condition of SSSIs	
Effects on UKBAP habitat	
Effects on coastal cultural and archaeological sites	
References	24
Appendix 1 – Historic Environment Addendum	A1
Introduction	
Historic Environment Baseline	
Designated Sites and Monuments	
Scheduled Monuments	
Protected Wrecks	
Listed Buildings	
Conservation Areas	
Historic Parks and Gardens	
Non-Designated Sites and Historic Landscape Character	A6
Key Risks to Historic Environment Assets in relation to Coastal Management	
Primary Analysis: a detailed assessment of PDZs	
PDZ 1	
Epoch 1	
Epochs 2 and 3	
PDZ 2	
Epochs 1, 2 and 3	
PDZ 3	
Epochs 1, 2 and 3	A17

PDZ 4	A18
Epochs 1, 2 and 3	A18

Section 1 – Introduction

This Statement of Environmental Particulars indicates how environmental considerations and the views of interested parties (consultees) were taken into account during the preparation of the second Shoreline Management Plan (SMP) for The Wash. It explains how the Environment Agency and their partners (local authorities, Natural England, English Heritage and other organisations) selected the preferred options within the plan. This statement goes on to set out the monitoring procedures that have been set in place to monitor the significant environmental effects of implementing the plan.

This statement also includes a detailed account of how the historic environment has been considered within the Strategic Environmental Assessment (SEA) in response to dialogue with Norfolk Landscape Archaeology and English Heritage (see Appendix 1).

Purpose of this SEA Statement of Environmental Particulars

This Statement of Environmental Particulars is a requirement under the Environmental Assessment of Plans and Programmes Regulations 2004. It sets out how the findings of the SEA have been taken into account and how views expressed during the consultation period have been considered as The Wash SMP2 has been finalised.

Section 2 - Background

The Wash Shoreline Management Plan 2

A SMP is a large-scale assessment of the risks associated with coastal processes and aims to reduce the risks to the social, economic, natural and historical environment through effective and sustainable shoreline management.

The SMP for The Wash addressed these issues in the context of its location, covering the largest estuarine system in the UK. The Wash SMP covers approximately 105 km of coastline, stretching from Gibraltar Point to Old Hunstanton. As well as the large-scale subtidal and intertidal habitats, The Wash has a number of valuable fringing habitats of conservation significance. These are characterised by saline lagoons, low-lying marshes, shingle beaches, dune complexes and farmland. The environmental values of The Wash are reflected in the numerous national and international nature conservation and other designations covering the area.

More land has been reclaimed from The Wash than any other British estuary, with large amounts of swamp and marshland having been reclaimed through

drainage and embankment that began in Roman times. The Wash also contains some of the most productive farmland in the country with over 31,000 hectares (ha) of Grade 1 agricultural land. It is estimated that the production of food in the area is worth in the region of £250 million, which contributes significantly to the regional economy.

The Wash SMP is based on a division of the coast into four Policy Development Zones (PDZ), with supporting policy for each PDZ provided for three time periods (epochs). Epoch 1 covers the period from the present day to 2025, epoch 2 from 2025 to 2055 and epoch 3 from 2055 to 2105.

Strategic Environmental Assessment

In order to ensure environmental considerations were integrated throughout the development of the SMP, a non-statutory SEA was undertaken following the requirements of the SEA Regulations (The SEA Directive 2001/42/EC is transposed into United Kingdom law by the Environmental Assessment of Plans and Programmes Regulations 2004) and the Environment Agency's internal SEA procedure. This assessment seeks to ensure that any potentially significant effects of the SMP on the environment are considered throughout its development.

Within the SEA process, and in a manner analogous to that used throughout the SMP process, the term 'environment' has been used to cover the following receptors (as defined in Environmental Assessment of Plans and Programmes Regulations, SI 1633 2004):

- Population and communities (including human health, critical infrastructure, etc.);
- Cultural heritage, including architectural and archaeological heritage;
- Material assets;
- Biodiversity, fauna and flora;
- Soil;
- Water:
- Air;
- Climatic factors; and
- Landscape.

The SEA process for The Wash SMP has included: a Scoping Report; an Environmental Report (Appendix K of the draft SMP2, August 2009) and an Addendum to the Environmental Report (March 2010).

The requirement for an addendum stemmed from discussions with Natural England and the Environment Agency (after the provision of the Environmental Report) which sought to ensure that the assessment of the SMP under the

Habitats Regulations (The Conservation of Habitats and Species Regulations 2010) accounted for the uncertainties inherent within a long term strategic plan. This meant that the Habitats Regulations Assessment (HRA) (also known as the Appropriate Assessment) was finalised after the SEA Environmental Report was published. The Addendum provided an up-to-date account of the assessment tables where they related to matters influenced by the HRA and incorporated a consideration of the results of an assessment in accordance with the requirements of the Water Framework Directive (Council Directive 2000/60/EC establishing a framework for Community action in the field of water policy). In addition, the Addendum addressed specific points which were raised through the consultation exercise on the draft SMP. This concerns:

- The manner in which the consultation process has driven the SMP process and the SEA;
- An enhanced account of how geology and hydrology have been considered within the SEA;
- An expanded account of how effects of the SMP, and their significance, has been determined;
- A clear expression of how potential cumulative effects with other plans and projects has been assessed; and
- A detailed account of the mitigation and monitoring measures required to support the SEA.

The Post adoption statement will provide details of how to view and obtain copies of these documents.

Section 3 - Alternatives

This section sets out the reasons for selecting the preferred policy option for each PDZ (across all three epochs) in the light of other reasonable alternatives. Policy options available under the SMP are outlined in **Table 3.1**.

Table 3.1 Options used in SMP development

SMP option	Description of option
Hold the line (HTL)	Hold the existing defence line by maintaining or changing the standard of protection. This policy will cover those situations where work or operations are carried out in front of the existing defences (such as beach recharge, rebuilding the toe of a structure, building offshore breakwaters and so on), to improve or maintain the standard of protection provided by the existing defence line. This policy also includes other policies that involve operations to the back of existing defences (such as building secondary floodwalls) where they form an essential part of maintaining the current coastal defence system.

SMP option	Description of option		
Advance the line (ATL)	Advance the existing defence line by building new defences on the seaward side of the original defences. Using this policy should be limited to those policy units where significant land reclamation is considered.		
Managed realignment (MR)	Managed realignment by allowing the shoreline to move backwards or forwards, with management to control or limit movement (such as reducing erosion or building new defences on the landward side of the original defences).		
No active intervention (NAI)	No active intervention, where there is no investment in coastal defences or operations.		

When considered in relation to the PDZs, policy options were ruled out immediately if they were not applicable or if it was obvious that there were no clear drivers but significant constraints. This was the case for Advance the Line policies. Additionally, in PDZ 3 only one policy was considered realistic as all others would result in the loss of Hunstanton. The policies selected and the alternative options considered (where these were available) are presented below (**Table 3.2**). For a detailed consideration of how SMP options were evaluated, please see Appendix 1a of the Addendum to the SEA Environmental Report (March 2010) and Appendix G of the SMP – Policy Appraisal. Section 2.5 of the addendum explains how the significance of the effects was determined.

Table 3.2 Policy options evaluated in the SEA Environmental Report

Policy Option	Assessment Summary		
PDZ 1 (epoch 1)		
Gibraltar Point to	Wolferton Creek		
Preferred policy for this epoch is HTL.	This option maintains all environmental		
	values for this frontage with one		
	exception; the principle of HTL does not		
	work with natural coastal process.		
The alternative policy option considered for	The MR option would lead to the loss of		
this epoch is MR.	infrastructure and agricultural land and would		
	threaten the viability of coastal settlements.		
	No driver exists for the pursuit of this option.		
PDZ 1 (epoch 2 to 3)			
Gibraltar Point to	Wolferton Creek		
Preferred policy is HTL with an option for	This option maintains all environmental		
MR if an erosional scenario develops. The	values for this frontage with one		
trigger for the MR option is if monitoring	exception; the principle of HTL does not		
indicates that coastal habitat will be lost	work with natural coastal process. In an		
due to sea level rise.	erosional scenario, a MR policy would		
	maintain coastal habitat (through		
	compensation) but this would result in the		
	loss of infrastructure and agricultural land		
	and would threaten the viability of coastal		
	settlements.		

Assessment Summary This option would lead to the loss of habitat designated under the Habitats and Birds Directives ¹ , which would constitute an
adverse effect on the integrity of designated sites and therefore require compensation for any features lost or reduced in extent. This option would maintain infrastructure and agricultural land.
och 1 to 3) South Hunstanton
This option maintains all environmental values for this frontage with one exception; the policy of HTL does not work with natural coastal processes by having to maintain the shingle ridge in an artificial profile and location.
The MR option would lead to the loss of agricultural land and a change in landscape character.
och 1 to 3)
on Town
The HTL policy on this frontage maintains the town community and coastal assets at Hunstanton. A negative effect is that the policy does not work with coastal processes.
Any other policy option on this frontage would lead to the loss of the town, community and coastal assets. The only benefit would be to allow the coast to behave naturally (despite it having been defended for over a hundred years).
och 1 to 3)
ton Cliffs
The policy of NAI for all three epochs is based on the intent to allow the cliffs to erode naturally, while continuing to provide their defence function (which is expected to extend beyond the lifetime of the plan in epoch 3). In addition, by allowing the cliffs to erode, the sediment supply to the beach at Hunstanton will be maintained. The HTL policy would be

¹ The Habitats Directive EC Directive 92/43/EEC on the conservation of habitats and wild flora and fauna, the Birds Directive European Council Directive 79/409/EEC on the conservation of wild birds

Policy Option	Assessment Summary
	either the properties or infrastructure located above Hunstanton Cliffs, but with the condition that its sustainability is confirmed. On the whole, a HTL policy at the cliff would protect the community above the cliff line, but could reduce sediment supply to the south, impacting one of Hunstanton's key tourism assets, its beach.
The only possible alternative option would be to HTL from an earlier epoch by defending the toe of the cliffs.	Earlier implementation of HTL could lead to earlier onset of the impact mentioned above: reduced sediment supply to the south, impacting a key tourism asset, Hunstanton beach.

Section 4 – Integration of Environmental Considerations

The decision to provide a stand alone SEA for The Wash SMP was taken after the commencement of the SMP process. Up to that point, SMPs had been accompanied by an SEA signposting exercise. This highlighted those elements of the SMP which addressed the requirements of the SEA Regulations. Accordingly, the use of the SEA in the development, refinement and selection of policy was limited in the context of The Wash SMP. Nevertheless, the SMP followed the Defra SMP Guidelines (Defra, 2006) which are intended to ensure that a consideration of environmental, social and economic factors is central to the development of policy options. A detailed account of how environmental issues have shaped the development of policy in The Wash SMP is provided in Appendix G of the SMP - Policy Appraisal. Further to the Policy Appraisal process within the SMP, the subsequent assessment of preferred policy options provided in the SEA Environmental Report (and Addendum) confirmed that a balanced approach was taken to select policy which has the most beneficial outcomes for the environment (across the range of receptors specified) (See Section 2).

The SEA process has developed two distinct documents: a Scoping Report; and an Environmental Report and Addendum. These are described below.

The Scoping Report (April 2009)

The Scoping Report established an environmental baseline for the coastline of The Wash and in doing so informed the development of a series of SEA assessment criteria by which SMP policies could be assessed. The suite of environmental concerns considered is as follows:

- Threats from tidal inundation to approximately ten percent of the nation's high quality agricultural land;
- Protection of vulnerable, low lying coastal communities and the socioeconomic features and issues which support them in regard to the effects of sea level rise;
- The loss of designated intertidal habitat located seaward of existing defences due to sea level rise;
- Threat to biodiversity due to sea level rise and the interactions between various coastal habitat types;
- Maintenance of environmental conditions to support biodiversity and quality of life; and
- Potential threats to low lying historic and archaeological features located behind current defences, in areas adjacent to early defences and the loss of the record this provides of settlement in The Wash.

The Environmental Report (August 2009) and Addendum (March 2010)

Following the completion of the Scoping Report (and accompanying consultation period) the preferred policy options for The Wash SMP were assessed within the Environmental Report. The Environmental Report was then supplemented by an Addendum as previously detailed in Section 2. On the basis of the assessment provided in the SEA Environmental Report and the Addendum, The Wash SMP was considered to have been successful in providing a balance of considering the range of environmental values and only two major negative impacts were identified. Although there were minor negative impacts, the majority of the remaining impacts are considered to be either minor positive or neutral.

In general, the negative impacts of the SMP related to:

- 1) Where a HTL policy was pursued, which would not work with natural coastal processes (coastal processes being important for a range of habitats and species); and
- Where a MR policy was pursued, which would lead to the loss of agricultural land or community assets (such as access roads to the foreshore).

In both these instances, negative impacts were anticipated due to the effects of policies which were selected in order to maintain wider environmental values. For example, a HTL policy maintains coastal communities and agricultural land, while a MR policy provides compensatory habitat for intertidal habitat projected to be lost due to anticipated sea level rise. The negative impacts are therefore the product of a policy which provides a wider, more extensive range of positive environmental impacts – this is detailed within the Environmental Report and the supporting Addendum.

The SMP can therefore be concluded to have provided a range of positive benefits to the environment and where negative impacts have been identified, monitoring has been devised to assess these impacts and determine necessary mitigation (as outlined in Section 7).

Table 4.1 summarises the SEA assessment tables. In situations where the SEA criteria has included assessment of two or more SEA indicators the most negative effect has been shown. For PDZ 1 the policies for epochs 2 and 3 are conditional and an assessment of both options has been shown. The table is colour-coded, as in previous documents, according to the legend below.

Signific	Significance of SMP policy				
++	SMP policy is likely to result in a significant positive effect on the environment.				
	SMP policy is likely to have a positive or minor positive effect on the environment				
+	(depending on scheme specifics at implementation).				
0	SMP policy is likely to have a neutral or negligible effect on the environment.				
	SMP policy is likely to have a negative or minor negative effect on the				
-	environment (depending on scheme specifics at implementation).				
	SMP policy is likely to have a significant negative effect on the environment.				
N/A	The assessment criterion does not apply to the SMP policy.				

Table 4.1 Summary of significance of effects of The Wash SMP policies

				SEA ass	essment un	it	
SEA receptor (based on SI 1633)	SEA assessment criteria	PDZ1 (Epoch 1) - HTL	PDZ1 (Epoch 2 and 3) – MR*	PDZ1 (Epoch 2 and 3) – HTL*	PDZ2 (All epochs) - HTL	PDZ3 (All epochs) - HTL	PDZ4 (All epochs) - NAI2
Threats from tidal inunda	tion to approximately ten percent of the nation's	s high qual	ity agricult	ural land			
Soils	Will SMP policy result in a change in extent of Grade 1 and 2 agricultural land?	+		+	+	N/A	N/A
Protection of vulnerable, effects of sea level rise	low lying coastal communities and the socio-ed	onomic fea	atures and	issues whic	ch support t	hem in regar	d to the
Water	Will the SMP policy result in a change to the drainage function of discharging rivers?	0	0	0	N/A	N/A	N/A
Protection of vulnerable, effects of sea level rise	low lying coastal communities and the socio-ed	onomic fea	atures and	issues whic	ch support t	hem in regar	d to the
Population, human health	Will the SMP policy result in a change in flood and erosion risk to coastal communities?	+	+	+	+	N/A	N/A
Material assets	Will the SMP policy result in a change in flood and erosion risk to coastal communities?	+	+		N/A	+	0
	Will the SMP policy affect the access to operation of ports?	+	+	+	N/A	N/A	N/A
	Will the SMP policy result in a change in flood or erosion risk to key transport, utilities and public infrastructure?	+	-	+	+	N/A	0
	Will the SMP policy result in a change to key tourism and recreation features?	+	++	+	+	+	+
Landscape	Will the SMP policy result in a change in the quality of the coastal landscape?	0	0	0	+	+	+
The loss of designated intertidal habitat located seaward of existing defences due to sea level rise							
Biodiversity, flora and fauna	Will SMP policy result in a change to conditions of European sites or habitats?	0	++		0	0	0

² Note there is potential for a HTL policy in epoch 3.

				SEA ass	essment un	it	
SEA receptor (based on SI 1633)	SEA assessment criteria	PDZ1 (Epoch 1) - HTL	PDZ1 (Epoch 2 and 3) – MR*	PDZ1 (Epoch 2 and 3) – HTL*	PDZ2 (All epochs) - HTL	PDZ3 (All epochs) - HTL	PDZ4 (All epochs) - NAI2
	Will SMP policy result in a change to SSSI condition?	0	++	-	0	0	(where HTL is adopted in epoch 3, otherwise neutral)
	Will SMP policy result in a net change in priority BAP habitat extent?	0	++	-	0	0	0
Threat to biodiversity due	to sea level rise and the interactions between	various coa	astal habita	t types			
Biodiversity, flora and fauna	Will the SMP policy result in a change in the operation of coastal processes?	-	0	-	-	-	+
Maintenance of environme	ental conditions to support biodiversity and the	quality of	life				
Water	Will SMP policy result in changes to features covered by local WFD objectives?	+	0	+	+	+	+
Potential threats to low lying historic and archaeological features located behind current defences, in areas adjacent to early defences and the loss of the record this provides of settlement in The Wash							
Cultural heritage, including architectural and archaeological heritage	Will the SMP policy result in a change to designated and non-designated historic features?	+		+	+	+	-

Section 5 – Influence of the Environmental Report

As described previously, the SMP was progressed in advance of the SEA and as such it cannot be demonstrated that the SEA influenced the development of SMP policy. However, the consideration of environmental factors has played a crucial role in the development of the SMP, as documented in Appendix G of the SMP – Policy Appraisal. The consideration of environmental factors in the development of the SMP was based on adherence to SMP guidance, which has previously been considered sufficient to attend the requirements of the SEA Regulations. The environmental elements of the SMP process (such as the Theme Review and Policy Appraisal) had full regard to how the policy may affect the environment. This process informed the development of the SMP. Although the Environmental Report and Addendum followed this process, they confirm that it achieved its intentions.

The Environmental Report and Addendum confirmed that The Wash SMP provides a wide range of positive environmental benefits, through the maintenance of key coastal settlements, defence of agricultural land, management of coastal habitat and protection of the coastal landscape. The consideration of environmental issues can therefore be shown to have influenced SMP policy development.

The provision of a potential MR policy for PDZ1 in epoch 2 has the sole driver of seeking compliance with the Habitats Regulations. The use of a conditional policy reflects the intent to maintain (through a HTL policy) the range of environmental values that exist landward of defences in PDZ1, unless the requirement for realignment due to coastal squeeze is anticipated (based on monitoring). Such a requirement would stem from the loss of intertidal habitat designated under the Habitats Regulations, should it be shown that The Wash has entered an erosional state. In PDZ2 and PDZ3, the HTL policy is provided to maintain environmental values. Negative impacts are confined to preventing the natural development of the coastline or to maintaining coastal processes. PDZ4 provides for the unconstrained development of the cliff system, which enables the cliff to erode naturally and to maintain the geological and ecological values of this area.

PDZ4 does contain a historic lighthouse, which may be under threat through the pursuit of any policy which does not hold the line (the preferred policy is NAI). Whilst this factor was considered, it did not influence policy to the extent that a HTL policy was pursued. English Heritage did not suggest that such a course of action was required, but instead it was agreed that recognition of this impact would be included in the appraisal and narrative. This was one of the reasons to include an action to improve our understanding of the positive and negative aspects of NAI on the cliffs, in preparation for SMP3.

The mitigation and monitoring required based on the conclusions of the Environmental Report and Addendum and policy appraisal is discussed in Section 7. It should be noted that further assessment of environmental impacts and Habitat Regulation Assessments will be carried out at strategy and scheme level, and the monitoring and mitigation requirements will be reviewed as part of the development of shoreline management plan 3 (SMP3).

Section 6 - Consultation

The Scoping Report underwent a four week consultation period with The Wash SMP CSG from 13 January until 10 February 2009. **Table 6.1** outlines the consultation responses at this stage and sets out how these have influenced the assessment. Following the consultation period and the provision of feedback by the statutory consultees, the environmental assessment of preferred SMP policy was undertaken using the SEA assessment criteria agreed through the consultation period.

The Environmental Report underwent a 3 month public consultation period, from 12 October 2009 until 15 January 2010, as part of the public consultation for the Draft SMP for The Wash. **Table 6.2** outlines the consultation responses and subsequent actions.

The Addendum to the Environmental Report underwent a 3 week consultation period, from 1 to 22 April 2010. **Table 6.3** outlines the consultation responses and subsequent actions.

The overall SMP's consultation and stakeholder engagement is described in the SMP (Environment Agency, 2010: Appendix B - Stakeholder Engagement).

Table 6.1 Consultation responses and actions for the Scoping Report

Organisation	Response	Action/Comment
English Heritage	Heritage features include other features which are not designated or even 'discovered'.	In response to consultation on the Environmental Report, additional work was undertaken on impacts on heritage assets. This work provided an expanded baseline and assessment as detailed later in this section.
Natural England	The Scoping Report had correctly identified the major issues, the baseline provided an appropriate level of detail and the assessment criteria were appropriate.	Agree – no action.
	The cost of policy options in the assessment.	It was agreed that there was a need to identify that all policy options have a cost element and that MR policy is also likely to provide an additional ongoing commitment to maintenance and improvement; amendments to the Scoping Report were made accordingly
	The need to have regard to fisheries in The Wash	It was agreed that no pathway had been identified by which SMP policy would be likely to affect shell fisheries
	The role of sediment supply to the Wash and its impact on shoreline morphology - Natural England provided an account of the degree to which the effect of policy would be assessed based on projections of future coastal response or observation on the effect of previous defences	Subsequent discussions have followed based on establishing the degree to which SMP policy or previous foreshore management impacts, for example, saltmarsh or mudflat extent in the Wash. This discussion has shaped the consideration of policy options, based on the uncertainty which exists relating to how coastal processes operate as a system in this area.
	It was suggested by Natural England that the impacts of policy on the coastal landscape be supported by a quantitative/qualitative approach to assessment, rather than a simple qualitative assessment.	Comment noted. Wherever possible this was factored into the assessment process.

Table 6.2 Consultation responses and actions for the Environmental Report

Organisation	Response	Action/Comment
Norfolk Landscape Archaeology	The draft SMP or the accompanying SEA do not adequately covered the historic environment.	These concerns have subsequently been addressed by an additional assessment which is described later in this section and included in detail as Appendix 1.
Lincolnshire Wildlife Trust	Lincolnshire Wildlife Trust accepts that the proposal to HTL in PDZ1 for the first epoch (to 2025) should have no adverse effect on biodiversity. Lincolnshire Wildlife Trust can	Agree – no action.
	Lincolnshire Wildlife Trust can support the HTL policy for PDZ1 only if it does not preclude managed realignment schemes to create new wildlife habitat and increase the resilience of habitats and species to climate change.	Agree. A MR option will be provided for the creation of compensatory habitat if supported by the findings of ongoing monitoring.
English Heritage	For PDZ1 – 3, the proposed policy is HTL. English Heritage supported the proposed policy choice as it protected heritage assets. A more thorough appraisal of the historic environment is required to support policy in PDZ 4.	These concerns have subsequently been addressed by an additional assessment which is described later in this section and included in detail as Appendix 1.
RSPB	The RSPB expects that where SMP policy has changed, sites for compensatory habitat should be identified as soon as possible to ensure that these can be secured in advance of any habitat losses from erosional forces. Where policy has not changed but extent of SPA features will be lost, replacement habitat should be provided in accordance with Article 6(2) of the Habitats Directive.	The preferred policy for PDZ1 provides for compensatory habitat (if required). Specification of how such habitat will be provided; its location and scale will be informed by ongoing monitoring. If MR is required for the provision of compensatory habitat a scheme level environmental assessment and Habitats Regulation Assessment would be undertaken.
	PDZ1 – SMP text does not commit to compensation in the case of habitat loss and goes against national guidance.	The preferred policy for PDZ1 specifies that MR will be provided to create compensatory habitat in the event of an erosional scenario. This conditional policy is clear: if the loss of habitat is anticipated (due to sea level rise), then a MR option to provide compensation will be provided.

Organisation	Response	Action/Comment
	PDZ2 - RSPB do not support conditional policies for SMP. With respect to PDZ2, the SMP should provide clear strategic direction as to the policies that will be selected in the event of occurrence of each of the possible outcomes.	As above.
Eastern Sea Fisheries Joint Committee	Shell fisheries were omitted from consideration in the SEA of the SMP. The ESFJC would request clarification that the potential for impacts on shellfisheries in the Wash is appropriately considered.	Shellfisheries would only be impacted by a loss of intertidal habitat. Compensation for intertidal habitat loss is provided for by the conditional policy in PDZ1.
Natural England	Natural England does not believe that the requirements of defending settlements and agricultural land on one hand and ensuring that areas of Wash coast are kept wild, etc., are mutually exclusive. The habitats such as saltmarsh and mudflat also provide low-cost and sustainable defence.	Agree – no action.
	Various comments relating to formatting of Tables 5.1 to 5.4.	All tables amended accordingly.
	For clarity, is the policy for all 3 epochs for PDZ4 NAI?	Yes – NAI is the preferred policy, however the policy in epoch 3 is conditional and if the road or properties are threatened then HTL is the preferred option if considered sustainable at that time. A HTL policy at the cliff would protect the community above the cliff line, but would reduce sediment supply to the south, impacting a key tourism assets, Hunstanton beach. Additionally, the impact of a HTL policy at the toe of the cliffs would be detrimental to all receptors considered.

Table 6.3 Consultation responses and actions for the Environmental Report

Organisation	Response	Action/Comment
Lincolnshire Wildlife Trust	We query why Table 1 starts with reference to agricultural land rather than protection of life, communities or internationally protected habitats	This was identified by the Client Steering Group of the SMP2 as being one of the primary issues with regards to the SMP and the order shown agreed. It is acknowledged that the order shown is not typical.
	Under 'change in priority BAP habitat' – if loss of habitat results in negative scoring, surely gains in habitat should be scored positively as a contribution to UK, regional and/or local BAP targets? This would also be in accord with EA Outcome Measure 5.	For the purpose of the SMP, where there is no net loss of the overall area of BAP habitat and/or increases in the overall area of BAP habitat positive scores have been assigned. Gains in habitat are often based on the conversion of one BAP habitat to another type and as such the principle of no net loss is applicable.
	Page 10 – under 'change to conditions of EU sites or habitats' – the second sentence is unclear	A minor negative score would be provided if an indirect adverse effect occurs through coastal processes or sea level rise.
	It would be clearer if there was separate text for SSSI scenario landward and seaward of sea wall (as per historic and archaeological features).	The criteria developed were done so in consultation with Natural England and the Client Steering Group. It is important in the SEA process to provide a balance across all of the issues, and to avoid double counting across issues. Habitat is covered by a range of criteria (relating to differing designations).
Fenland Wildfowlers Association	We note that work in progress with stakeholders may see a change to either wording or policy to define the effects of MR applied to PDZ1 in epoch 2.	The wording of the policy in PDZ1 has now been finalised.
	We would welcome further clarification of the significance of the effects as the composite of significance becomes apparent. The draft SMP did not provide certainty for the assumptions made concerning PDZ1 in epoch 2 where an erosional scenario develops.	The aggregated impacts of the SMP are described in the Environmental Report, and final assessment is addressed within this document. The preferred policy now provides such certainty. Its assessment is addressed within this document.

Organisation	Response	Action/Comment
	The assumption is that a number of revisions of SMP and SMP Action Plan will have taken place in each epoch.	Agree – no action.
	The SMP Action Plan is currently being developed and assumes that this will provide future opportunities for further assessment of variables and their effect on the designated receptor.	The Action Plan will seek to ensure that the impacts of SMP policy are monitored and also the response of the system to sea level rise. Such monitoring will inform the selection of PDZ1 policy in epoch 2 and also subsequent SMPs.

Within the course of developing the SMP2, consideration was given to the wording which accompanied the policy for PDZ1 in epoch 2. Discussions related to the degree of certainty associated with the selection of managed realignment in the event of an erosional scenario. The actual policy remained consistent throughout this process, and the supporting text for policy is not considered to have any effect on the SEA. The text clarifies that in the event of an erosional scenario in PDZ1 in epoch 2, realignment would be provided assuming that legislative drivers remained for the pursuit of such a policy.

In response to final comments received from the SMP Quality Review Group, two points require clarification/confirmation.

- It is acknowledged that conservation objectives form Natural England's (NE) statutory advice to operators and to competent authorities and are used as the baseline against which to evaluate possible damaging operations. They set out the detailed habitat and environmental conditions necessary to maintain favourable conservation status and site integrity. This has informed assessment of impacts of the SMP on designated sites.
- The value of hydrological and geological concerns have been fully considered through the SEA process. Although not specifically identified as SEA receptors (since these are defined in the SEA Regulations as shown in Section 2) it is considered that the Water Framework Directive assessment, and SEA criteria applied, ensure that the impact on SMP policy on these issues is considered appropriately.

The SEA did not identify any significant environmental effects that required transboundary consultation on this plan. Due to this no consultation responses were received via this consultation route.

Consultation Relating to the Historic Environment

As a result of consultation comments on the SEA ER from English Heritage and Norfolk Landscape Archaeology, a fuller consideration of the historic environment has been undertaken to expand the baseline provided in the original ER. An account of how the historic environment has been considered is now complete and is provided below.

The historic environment baseline for PDZ1 was extensively informed by the Rapid Coastal Zone Assessment (RCZA³) and survey, which reported on all sites and features within PDZ1. This element of the historic environment baseline and assessment was considered appropriate by the consultees.

In order to further inform the baseline and assessment of the historic environment for the eastern end of PDZ1, and PDZs 2, 3, and 4 further data was collected and collated from the Historic Environment Record (HER) maintained by Norfolk Landscape Archaeology. Norfolk Landscape Archaeology also provided the digital Historic Landscape Characterisation data for the study area. In addition, the records of Scheduled Monuments, Listed Buildings and Historic Parks and Gardens were also obtained from English Heritage to ensure that the records were up to date.

Following data collection, the historic environment data was included into the SMP Geographic Information System (GIS) database and the information on designated and non-designated sites and historic landscape character, were extracted on an individual PDZ basis. Using this data, the SMP Theme Review (The Wash SMP2, Appendix D) was updated, which entailed input from Norfolk Landscape Archaeology and English Heritage to identify:

- The issues associated with all the historic environment features;
- Whether they would affect policy;
- The benefits associated with each feature:
- The scale (or value) of each feature;
- The beneficiaries for each feature;
- What could affect the value of each feature; and
- The objective for each feature.

³ The RCZA aims to establish a more comprehensive and reliable database assessment of the range and scope of the archaeological resource than is currently available. Not only should this lead to a significant improvement in the archaeological coverage within the various Local Authority HERs, but it is also intended to inform long-term strategies for the management of the cultural heritage resource, especially in the light of the current SMPs. The results have been published in the form of a series of reports, arranged by coastal section, and supported by maps showing distributions of sites. A digital archive is also available, including a GIS-based record of the NMP data (Norfolk Archaeological Unit, 2005 and Humber Field Archaeology, 2007).

Norfolk Landscape Archaeology and English Heritage were then consulted on the final version of the Theme Review tables, which was used to update the SMP Theme Review.

The data presented in the Theme Review were then combined with data extracted from the GIS tool, which identified the historic environment features which were likely to fall within either the erosion lines or flood zone for each epoch. Using this, coupled with an indication of where a MR policy was the preferred option, the policies of the SMP were appraised and assessed against the historic environment resource. Where significant historic environment features were identified as being at risk as a result of SMP policy, the assessment results and their potential impact on policy appraisal were discussed with the EA and partner authorities. On completion, an assessment was carried out. This assessment is included at **Appendix 1**, and details the work undertaken and the relevant findings. Where relevant, mitigation measures or recommendations for survey and recording are provided.

The updated work identified that the preferred policies could result in the disturbance of around twenty-five non-designated historic environment sites and had the potential to affect the setting of a Conservation Area, if mitigation was not undertaken. Furthermore, as a result of erosion due to NAI policies, eighty-two historic environment sites or features had the potential to be affected, including designated sites (two Listed Buildings, part of a Conservation Area), and six regionally important sites that were not designated.

Section 7 – Environmental Monitoring Measures for the Implementation of this Project

The Wash SMP is primarily based on the principle of holding the existing line (HTL). In PDZ1 MR may be required to provide compensation for habitat lost due to projected sea level rise and an NAI approach is adopted in PDZ4. Schemes to implement the SMP will be confined to potential managed realignments (if required).

Management approaches in PDZ2 will be established through a separate process once an approach to the management of Snettisham lagoons has been established, based on gaining further understanding of the impacts of coastal processes on habitats seaward of the defence line and on the behaviour of the shingle ridge. The SMP Action Plan (Chapter 5 of the main SMP document) specifies the need for a collaborative approach to management, which will need to be established in a management agreement.

Monitoring for the SMP2 will primarily include:

- Monitoring the response of The Wash, to establish whether the system will either accrete or erode in response to sea level rise; and
- Monitoring the rate of erosion of Hunstanton Cliffs to ensure that the houses at the cliff tops are not threatened due to unforeseen levels of erosion.

The SMP Action Plan provides for both these actions. Monitoring of landward receptors may be required if a MR policy is adopted for PDZ1. More detailed assessments will also be carried out at both the Coastal Strategy and scheme level – for instance realignment schemes will be supported by the environmental impact assessment process. These will include HRA and other assessments to determine and mitigate environmental impacts, which will be informed by the knowledge and information developed through the monitoring programme.

With respect to the historic environment resource, Appendix 1 to this document provides a listing of features that would be at risk of erosion throughout the lifetime of the SMP and recommendations for surveying these sites.

The monitoring requirements of the SEA Environmental Report, the Addendum, and the historic environment addendum (Appendix 1) are provided for by the SMP Action Plan.

Effects on the integrity of international sites

Due to the options based approach to epoch 2 and 3, there will be a need to ensure that the manner in which intertidal habitat responds to the epoch 1 HTL policy and the projected rise in sea level is monitored and assessed. The consideration of the extent of intertidal habitat and the ratio of mudflat to saltmarsh will therefore require ongoing consideration (which is linked to the monitoring of United Kingdom Biodiversity Action Plan (UKBAP) habitat – see below).

The Action Plan provides a specific programme of monitoring and evaluation to determine in detail the response of the system to SMP policy and to sea level rise. Actions are provided for each PDZ and epoch; however, the approach specified is as follows (i.e. this text is repeated for each PDZ):

Action – a study to reduce the uncertainty with respect to the predictions of saltmarsh / mudflat development and to enable predictions of saltmarsh and mudflat loss / gain to be more accurate. This will be informed by monitoring

Action – continue / increase monitoring of saltmarsh and mudflat areas. This needs to inform understanding of the intertidal areas' flood defence function, the

sustainability of the earth embankments and its habitat function. To be integrated with Strategic Regional Shoreline Monitoring Programme. This programme should also aim to collate information relating to dredging (locations, timings, volumes, etc.) within The Wash.

Effects on condition of SSSIs

The SMP has the potential to affect the condition of SSSIs through changes in habitat and coastal management (due to the number of SSSIs on the coast), with knock-on effects on the high level targets relating to SSSIs in favourable condition. A key tool, therefore, in managing and monitoring change on The Wash is the continued monitoring of SSSI units, which enables an early determination of where favourable condition may be threatened by inappropriate coastal management (SMP policy). It is considered that the existing monitoring programme undertaken by Natural England would be sufficient for this purpose, but there is a need to feed any initial findings into the SMP Action Plan and the development of subsequent SMP policy at the earliest stage.

The actions provided for monitoring in the Action Plan, coupled with the monitoring programmes established by Natural England and the Environment Agency will ensure that impacts on SSSIs are considered and serve to inform the development of future SMP policy.

Effects on UKBAP habitat

One of the main effects of SMP policy will be the shift in transitional habitat composition (particularly the loss or gain of intertidal habitat and the relative ratios of mudflat to saltmarsh). The actual effect will be dependent on the selection of policy for epochs 2 and 3. There is a need, therefore, to ensure that existing monitoring of UKBAP habitat in the plan area is provided in a manner which will highlight shifts in UKBAP habitat extent and informs the UKBAP recording process. This mechanism is required to ensure that wider mechanisms exist for UKBAP habitat creation which addresses emerging requirements based on the effects of the SMP.

The actions provided for monitoring in the Action Plan, coupled with Natural England and the Environment Agency's monitoring programmes will ensure that impacts on UKBAP habitat are considered and inform the development of future SMP policy.

Effects on coastal cultural and archaeological sites

The updated work identified that the preferred policies could result in the disturbance of around twenty-five non-designated historic environment sites, in addition to potentially affect the setting of a Conservation Area, if mitigation was not employed.

As a result of erosion due to the proposed policies, fifty-six historic environment sites or features could be affected, including two Listed Buildings, part of a

Conservation Area (not included in the site numbers), and one nationally and three regionally important site that are not designated. The remaining forty-nine sites are non-designated.

In addition, it must be accepted that other 'unknown' sites could be at risk, but would only come to light as the SMP is implemented and the coastline erodes. Within the SMP Action Plan therefore, English Heritage will be instrumental in establishing what the specific nature of losses may be and where losses are known, a figure for investigation established so that this funding can be sought from Government. The intent of addressing this matter within the SMP Action Plan will be to ensure that English Heritage is provided with the necessary funds, in advance to investigating sites at risk. This element of work would tie in with the monitoring and survey recommendations for the historic environment and provide a framework for flexible and rapid response to the discovery of sites or features of importance that become exposed as a result of coastal erosion.

The HTL policies implemented by the SMP will maintain the protection from erosion for heritage assets and maintain the current level of flood protection, benefiting 249 locally important, 11 regionally important, and 126 nationally important non-designated heritage assets, as well as 25 Listed Buildings, 5 Scheduled Monuments, and 3 Conservation Areas.

References

Environment Agency (2010) The Wash Shoreline Management Plan 2 (including appendices).

Humber Field Archaeology (2007) Rapid Coastal Zone Assessment Yorkshire and Lincolnshire - Gibraltar Point to Sutton Bridge English Heritage Project 3729.

Norfolk Archaeological Unit (2005) Report No. 1045 Norfolk Rapid Coastal Zone Archaeological Survey Assessment Report and Updated Project Design Part One: Assessment Report NHER 40310 and NHER 41012 to NHER 41020, prepared for English Heritage.

Appendix 1 – Historic Environment Addendum

Introduction

This addendum addresses gaps in the historic environment assessment identified by English Heritage and Norfolk Landscape Archaeology (NLA) as necessary to enable an appropriate level of baseline and assessment for the Wash SMP2 Review. The gaps identified were incomplete identification of HER sites, Listed Buildings and Conservation Areas.

This addendum focuses on the provision of historic environment baseline data for the Norfolk side of the Wash SMP area, as well as inclusion of all listed buildings within the whole Wash study area. The Lincolnshire Rapid Coastal Zone Assessment and Survey (RCZAS) was completed during the early stages of the SMP review. That document provided sufficient baseline information and assessment and was incorporated within the Strategic Environmental Assessment (SEA). This approach avoids any repetition in relation to the historic environment on the Lincolnshire side of the study area.

Historic Environment Baseline

The Wash coastline has evolved over many thousands of years, especially since the end of the last glaciation, as ice sheets retreated and sea level rose. Over time, areas which were previously land during earlier historic and prehistoric periods have become inundated. However, significant drainage channels and flood embankments have also been constructed over time. The greatest period of management was that designed by Vermuyden in the 17th Century, though some of the earliest examples occur inland, and date to the Saxon period. The prevention of tidal inundation has turned what were formerly large expanses of fen and reedbeds into some of the largest areas of productive agricultural land in the UK. However, as a consequence of sea level rise and subsequent increased or continued erosion, many sites and finds providing evidence of early settlement and activity are either at risk of erosion or could experience increased flooding due to extreme tidal events.

The Wash coastline and intertidal zones have been researched by archaeologists for many years, resulting in a large amount of information on sites and finds. The baseline for the Lincolnshire side of the study area was extensively informed by the RCZAS, which reported on all sites and features within the majority of Policy Development Zone (PDZ) 1 of the SMP study area. However, further data have been collected and collated for the Norfolk side of the SMP study area; this covers the eastern end of PDZ1, and PDZs 2, 3, and 4. These data are based on the Historic Environment Record (HER), provided to Royal Haskoning by NLA for the search areas shown in Figure 1. Records of Scheduled Monuments (SMs), Listed Buildings, and Historic Parks

and Gardens from datasets provided by English Heritage have also been reviewed.

The coastal historic environment for the Norfolk side of the Wash SMP study area comprises a wide range of sites, structures and landscapes. These include:

- Mesolithic and Neolithic flint finds, that are also linked to multiperiod sites:
- Bronze Age finds including barrows;
- Scattered Iron Age finds, enclosures and settlements;
- Roman settlements linked to Late Iron Age settlement, along with numerous scatters of Roman finds (coins, jewellery, and pottery), as well as salterns and metalworking sites;
- A small number of Saxon finds and infrequent evidence of salt production, and implied settlements (identified by cemetery sites);
- Medieval settlements and ports (e.g. Maindenhouse, Wolferton), and numerous salterns indicating saltmaking, oyster beds, along with a large number of finds (including pottery, coins, and a cauldron), these include two listed buildings (a cross and St Margarets Church);
- Post-medieval settlements such as Terrington St Clement, Clenchwarton, West Lynn, the Port and town of King's Lynn, South Wootton, North Wootton, Castle Rising, Wolferton, Dersingham, Ingoldisthorpe, Snettisham, Heacham, and Hunstanton, many of which contain preserved structures that are Listed. However, along the coastal strip there are large numbers of post-medieval sea defences; and
- A large number of structures relating to World War II defences.

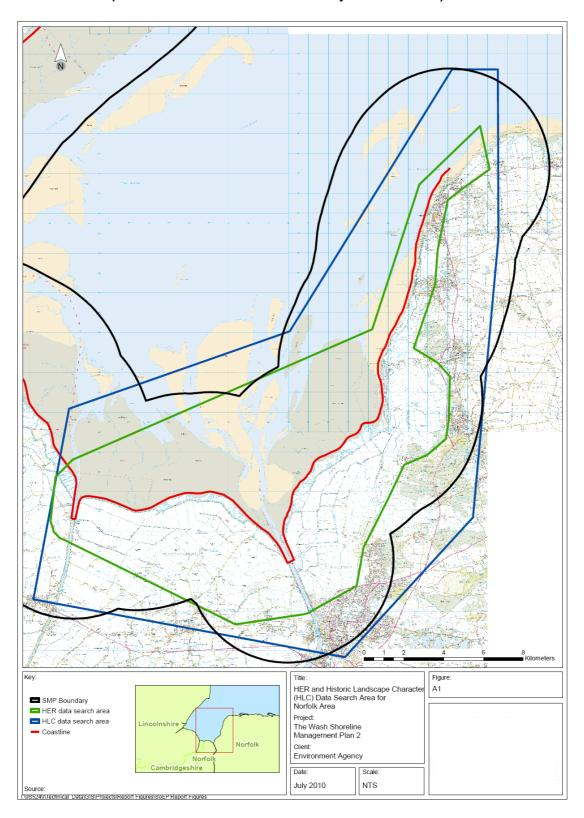
Designated Sites and Monuments

Only a very small proportion of recognised and recorded historic assets (less than 5%) receive statutory protection and many more archaeological sites, perhaps the majority, remain undiscovered. Designated sites include:

- **Scheduled Monuments** (SMs) designated under the Ancient Monuments and Archaeological Areas Act 1979;
- Historic shipwrecks designated under the Protection of Wrecks Act 1973; and
- Listed Buildings and Conservation Areas designated under the terms of the Town and Country Planning Act 1990 (listed buildings are graded I, II*, or II).

Other historic sites that need to be considered include Historic Parks and Gardens.

Figure A1 HER and Historic Landscape Character (HLC) Data Search Area for Norfolk area (the Lincolnshire section was covered by a recent RCZAS)



Scheduled Monuments

A SM is a man-made structure of national importance that receives legal protection under the Ancient Monuments and Archaeological Areas Act 1979.

There are 20 SMs in the SMP search area, although only 5 fall within the flood zone and none are immediately adjacent to the coast. The SMs could be at risk of flooding, erosion, managed realignment policies or be in the vicinity or locations of coastal management measures that could result in disturbance, deterioration, or changes to their setting. The SMs within the flood zone are presented in **Figure 2** and **Figure 3**, and include:

PDZ and Risk	ID	Description
PDZ 1 Flood Zone	20823	Medieval Settlement remains North of Kenwick Farm House
PDZ 1 Flood Zone	30610	Medieval Settlement of Babingley
PDZ 1 Flood Zone	31121	Cross in St Margaret's Churchyard
PDZ 2 Flood Zone	30617	Moated Site and associated Earthworks 200m south west of St Nicholas's Church
PDZ 2 Flood Zone	30618	Moated Site and associated Earthworks at Sherborne Hall

Protected Wrecks

Protected Wrecks are protected by UK legislation which includes: the Protection of Wrecks Act 1973; Protection of Military Remains Act 1986; and the Ancient Monuments and Archaeological Areas Act 1979. There are no protected wrecks in or near to the SMP study area.

Listed Buildings

Buildings that have been recognised for their special architectural or historic interest can be 'listed', and have legal protection under "The Planning (Listed Buildings and Conservation Areas) Act 1990". This results in the need to obtain listed building consent for works of demolition, alteration or extension which affect its character as a building of special architectural or historic interest. Listed buildings are of national interest. There are 204 Listed Buildings identified within the SMP study area. Of these, 74 Listed Buildings (3 are Grade I, 10 are Grade II*, and 61 are Grade II) are located within the coastal zone and flood zone. These structures could be at risk of flooding, erosion, managed realignment policies or be in the vicinity or locations of coastal management measures that could result in disturbance, deterioration, or changes to their setting. The listed buildings in the SMP Study Area are presented on **Figures 2 to 4** and are listed in **Annex A1** the list below identifies those that are potentially at risk from coastal flooding and erosion.

Listed Buildings within the flood zone within the Lincolnshire area of the Wash SMP Study Area are presented in **Annex A2**.

PDZ and Risk	ID	Description
PDZ 1 Flood zone	428314	Tower to Church of Saint Clement
PDZ 1 Flood zone	428313	Church of St Clement
PDZ 1 Flood zone	488047	The Church Hall
PDZ 1 Flood zone	428318	Terrington Lodge
PDZ 1 Flood zone	428319	Stable Block North of Terrington Lodge
PDZ 1 Flood zone	428322	Barn 20m north of Emorsgate Farm
PDZ 1 Flood zone	428315	Old Beams
PDZ 1 Flood zone	428326	Lovells Cottage
PDZ 1 Flood zone	428616	17 and 19 Marshland Street
PDZ 1 Flood zone	428321	Emorsgate Farmhouse
PDZ 1 Flood zone	428324	Stable Block to Terrington Court
PDZ 1 Flood zone	428320	Tower House
PDZ 1 Flood zone	428323	Terrington Court including Walls and Entrance
PDZ 1 Flood zone	428316	Old Post Office
PDZ 1 Flood zone	428312	Memorial to C Hudson
PDZ 1 Flood zone	428311	Medieval cross
PDZ 1 Flood zone	384303	114 and 116 St Peter's Road
PDZ 1 Flood zone	384306	Marlborough House
PDZ 1 Flood zone	428310	St Margaret's Church, Clenchwarton
PDZ 1 Flood zone	384305	Church of St Peter
PDZ 2 Flood zone	221421	The Round House
PDZ 2 Flood zone	221277	Sedgeford Hall
PDZ 2 Flood zone	221278	Barn
PDZ 2 Flood zone	221279	West Hall Farm House
PDZ 2 Flood zone	221199	Millbridge Nursing Home, 4 Lynn Road (formerly listed as Loo Water)
PDZ 4 Erosion	221212	St Edmund's Chapel
PDZ 4 Erosion	221217	Hunstanton Lighthouse

Conservation Areas

Local Planning Authorities have a duty under The Planning (Listed Buildings & Conservation Areas) Act 1990 to designate as conservation areas any areas considered to be of special architectural or historic interest, the character or appearance of which it is desirable to protect or enhance. There are 9 Conservation Areas within the SMP Study Area as listed below, and shown on **Figures 2 to 4**. Those in **bold** in the table below are at risk from either erosion or extreme coastal flooding.

Conservation Areas - PDZ Location and Risk	
Terrington St Clement (PDZ 1 Flood Zone)	
King's Lynn	
Castle Rising	
Snettisham	
Sedgeford (PDZ 2 Flood Zone)	

Dersingham	
Heacham (PDZ 2 Flood Zone)	
Hunstanton (PDZ 3 and 4 Erosion Risk)	
Old Hunstanton	

Historic Parks and Gardens

There are 3 Historic Parks and Gardens (designated under Section 8C of the Historic Buildings and Ancient Monuments Act 1953 (inserted by section 33 of, and paragraph 10 of Section 4, to the National Heritage Act 1983)) located within the SMP study area, as follows:

- Sandringham (Grade II*);
- Hunstanton Hall (Grade II); and
- The Walks, King's Lynn (Grade II).

Non-Designated Sites and Historic Landscape Character

As mentioned earlier there is a wide variety of non-designated sites, finds and features recorded in the Norfolk (and Lincolnshire HERs). These may be of local, regional and some may even be of national significance. Data within this addendum have been drawn from the Norfolk HER. Over 1100 records were received from the Norfolk HER and other datasets, as presented in Annex A1 and shown on Figures 2 to 4. These data were collated and those sites situated within the areas at risk from long term erosion (based on the SMP erosion lines) or flooding (based on flood risk outlines) were extracted to form the gazetteer of sites to be examined against SMP policies. Annex A3 presents the gazetteer of sites at risk of the related SMP effects, together with the SMP PDZ within which they are located and the potential risks to each record (such as flooding, erosion, a combination of these, or in some cases no risk except from possible coastal management measures). As some sites may be at risk from a number of threats, these records will be repeated in one Consequently, the total number of records/sites (502) or more units. presented in the gazetteer actually represents 462 recorded sites and monuments within the Norfolk area of the Wash SMP.

Because of the nature of site and find designation and recording, the list of sites and finds at risk was reviewed and a determination of importance undertaken alongside confirmation and review by NLA for the Norfolk section. A similar exercise was carried within the RCZAS for the Lincolnshire part of the SMP area, prior to the development of the SMP review. These reviews identified whether there were any specific sites that were not designated but which could be of greater value than their presence on the HER indicates. A number of sites were identified as being of significant national or international importance. The indication of site importance is present within **Annex A3**.

Key Risks to Historic Environment Assets in relation to Coastal Management

Archaeological sites and finds are at risk from a number of activities that are linked to or that could arise from the policies of coastal management and the SMP itself. The following impacts could therefore arise and are therefore considered within the assessment of the effects of the SMP on the historic environment:

- Erosion resulting in the disturbance, deterioration, and eventual damage and destruction of sites, finds and features (including peat deposits);
- Flooding leading to deterioration of sites and finds, in particular buildings;
- Tidal inundation leading to the alteration of the preservation environment of buried sites, finds and features;
- Coastal management measures resulting in the physical disturbance to sites, finds and features;
- Coastal management measures leading to the alteration of the historic landscape; and
- Coastal management measures leading to the alteration of the visual setting of important designated structures including SMs, Listed Buildings, and Conservation Areas.

The latter two potential risks identified above relate to the potential impact of natural coastal processes or coastal management measures on the visual setting of monuments and structures, or disturbance to the historic landscape character of a given area. Consequently, HLC data was provided by NLA and included in the SEA dataset; however, given the volume of the data it has not been presented on maps. Similar work has not been carried out on HLC data from the Lincolnshire part of the SMP area. Key character areas and sites are the SMs, Listed Buildings, and Conservation Areas. Additional important HLC features include:

- Parliamentary fen enclosure with features such as boundaries removed by modern agricultural activities in the western (PDZ1) study area;
- Enclosure and drainage of the fens from during the 19th and 20th Century characterises the shore: and
- 18th Century enclosure and woodland plantations with occasional medieval and post-medieval settlements (such as Castle Rising, Wolferton, Snettisham, Heacham and Hunstanton).

King's Lynn is a town of medieval origin that has functioned as a port for centuries. It contains a large number of historic buildings, many situated within its Conservation Area, as well as a Registered Historic Parks and Gardens. Key designated landscape features within the SMP study area are:

- the Conservation Area and Listed Buildings in Terrington St Clement;
- the Church and Cross in Clenchwarton which are Listed and Scheduled;

- the collection of Listed Buildings in North Wootton and South Wootton;
- the numerous sites and buildings particularly the SM in Castle Rising;
- the medieval settlement at Babingley which is Scheduled;
- the collection of Listed Buildings relating to the Railway Station at Wolferton;
- the Historic Park and Garden at Sandringham;
- the SM and Listed Building at the east end of Dersingham;
- the collection of Listed Buildings in Ingoldisthorpe and Snettisham supported by the Conservation Area in Snettisham;
- the wooded landscape and associated Listed Buildings in Ken Hill Wood:
- the Listed Buildings and Conservation Area in Heacham;
- the Listed Buildings and Conservation Area in Hunstanton;
- the Listed Buildings and Conservation Area in Old Hunstanton; and
- the Parks and Gardens of the Listed Hunstanton Hall.

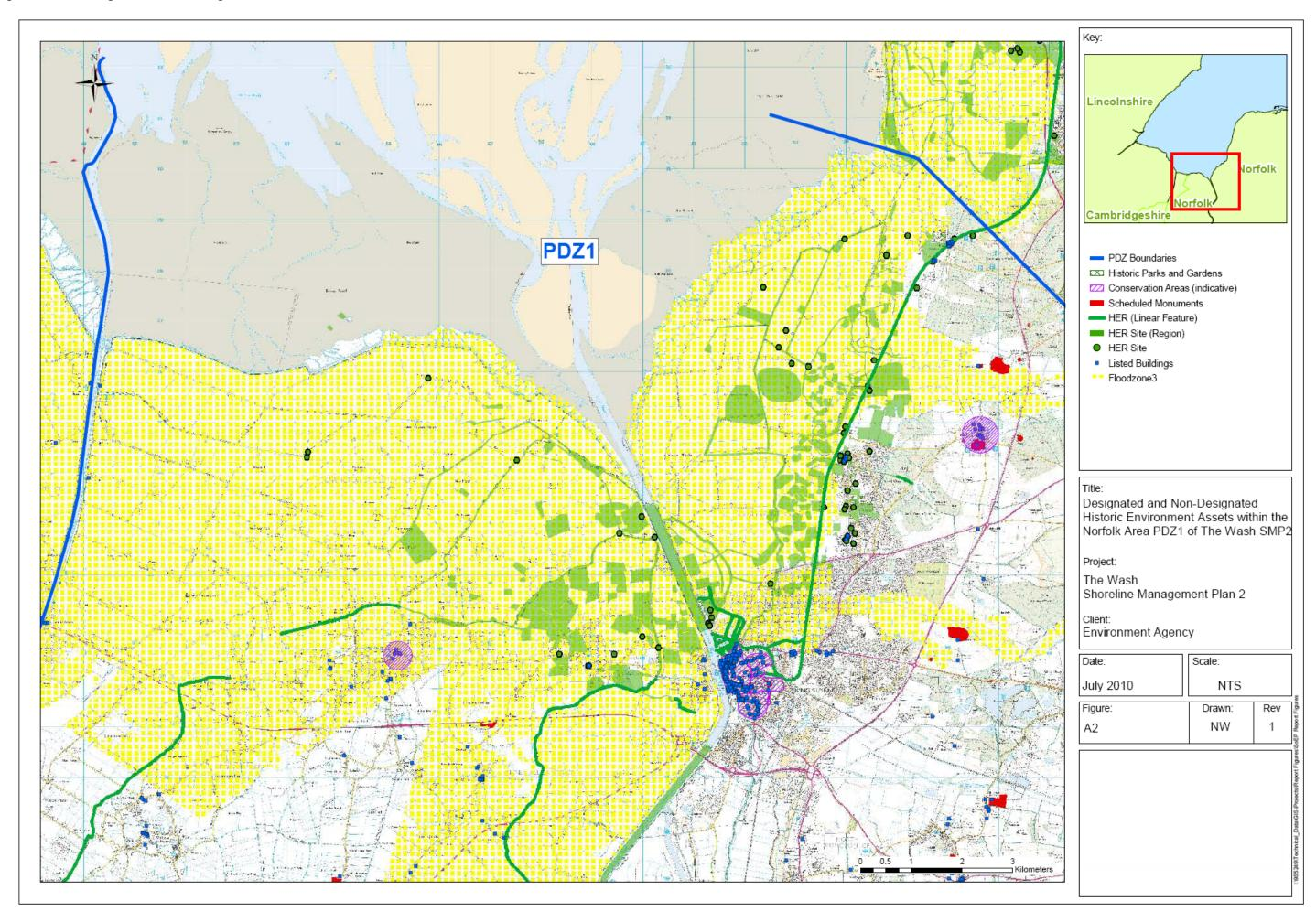
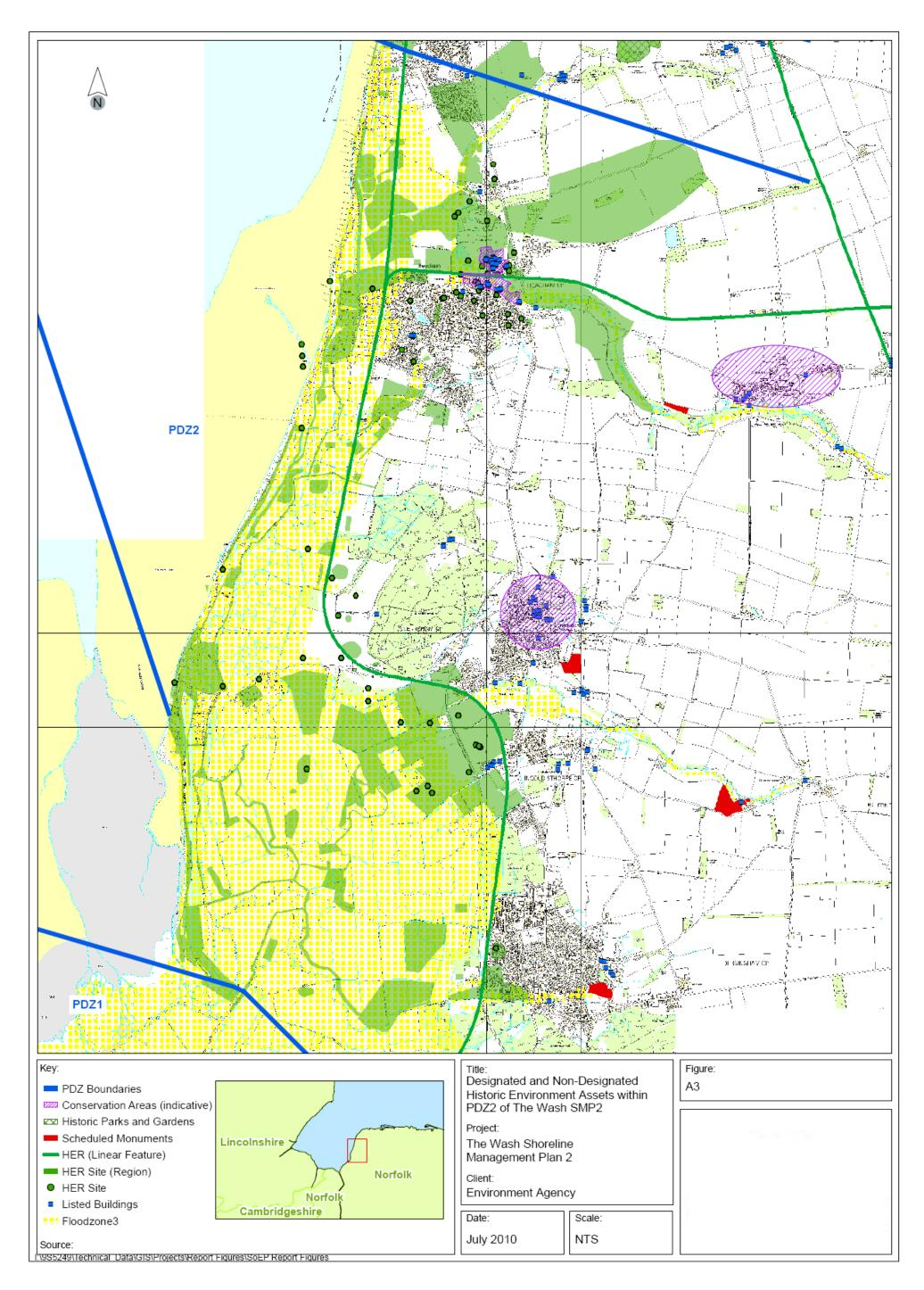
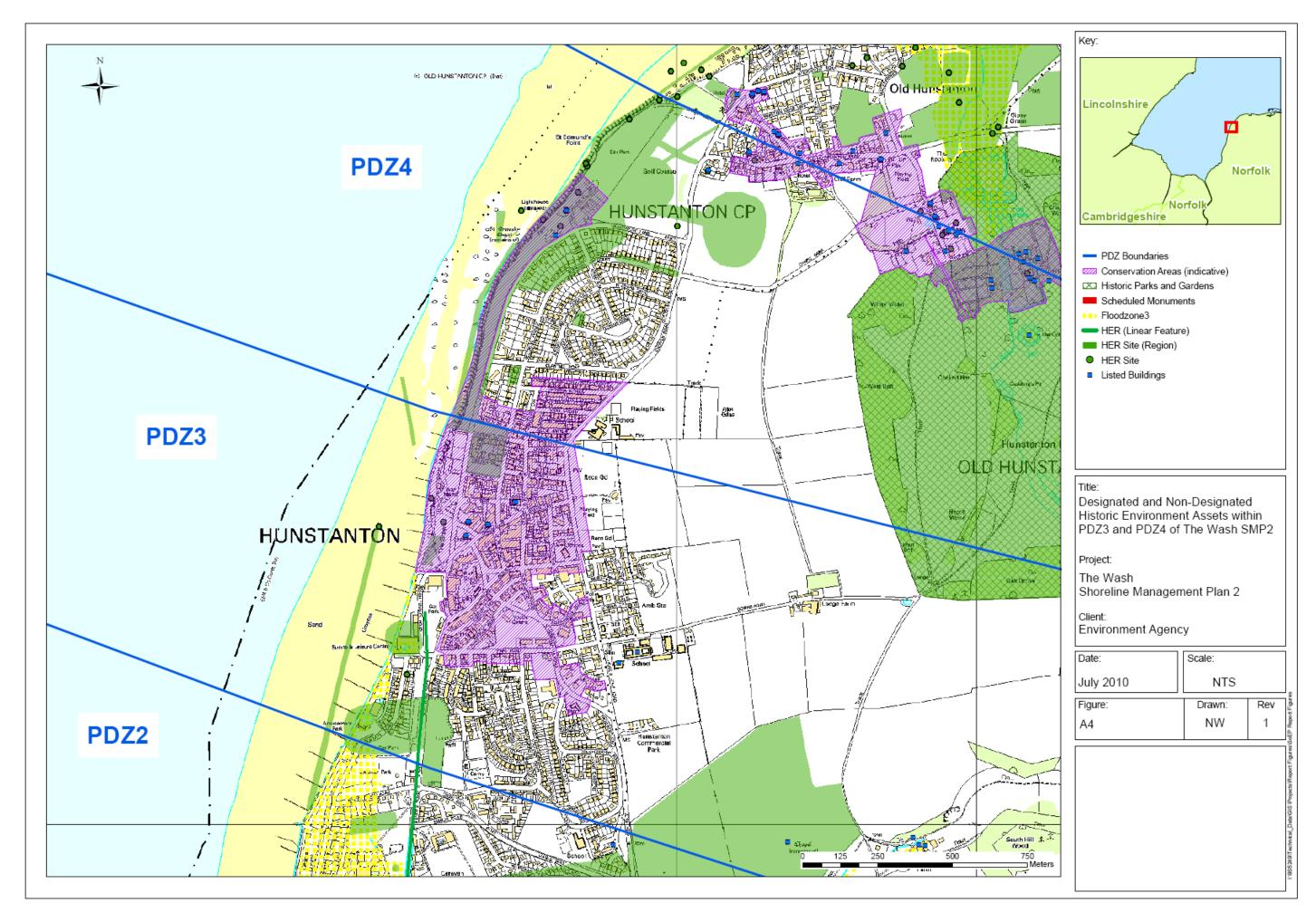


Figure A3 Designated and Non-Designated Historic Environment Assets within PDZ2





Primary Analysis: a detailed assessment of PDZs

PDZ 1

As outlined above, an assessment for PDZ 1 on the historic environment has been provided for:

- The preferred policy of HTL for epoch 1;
- An alternative of MR for epoch 1;
- A policy option of HTL for epoch 2 and 3; and
- A policy option of MR for epoch 2 and 3.

Epoch 1

Preferred Policy

The preferred policy option of HTL was only considered to have one adverse effect during this epoch, namely the effects on coastal processes, together with the subsequent increased erosion of any archaeological sites or structures on the foreshore, in particular those in the table below, which comprise 27 locally important and one nationally (as part of a group) important non-designated heritage assets (nationally important sites are shown in **bold**).

MNF42599	Modern wreck used for target practice
MNF38248	Wreck of tank landing craft, Breast Sand
MNF18666	Modern ship wreck used as target practice
MNF46563	Undated post alignment
MNF45942	Undated bank
MNF45943	Post medieval quay or jetty
MNF45944	Post medieval quay or jetty
MNF45941	Undated jetty remains
MNF13532	Eau Brink Cut
MNF45959	Mooring bollards of unknown date
MNF45956	Revetment of unknown date
MNF45949	Post medieval sea defence bank
MNF45947	Undated post alignment
MNF45954	Revetment, quay or landing stage of unknown date
MNF45953	Post medieval revetment, quay or landing stage
MNF45952	Post medieval sea defences
MNF45955	Jetty of unknown date
MNF45946	Undated possible sea defence wall
MNF45948	Undated or post medieval possible sea defence bank
MNF45951	Post medieval sea defences
MNF45945	Undated post group
MNF45950	Undated possible boundary marker or sea defence bank
MNF45958	Post medieval sea defences
MNF45969	Undated hide

MNF45940	Undated salt working mounds			
MNF42976	Earthworks and cropmarks of possible post medieval salt production site			
MNF43025	wo possible World War Two buildings			
MNF45966	Probable modern wildfowlers' hut			

The scale of any increase in erosion is considered to be negligible since The Wash has been defended for a long period of time and the form of The Wash, as seen today, has developed in response to the provision of defence.

Sites and structures along the current defence line would also experience a negligible increase in erosion. However, they would potentially be at risk of disturbance during any further coastal management works. The sites that could be disturbed are all post-medieval or modern sea defences and are locally important sites, as listed below.

MNF42626	Post medieval sea defence			
MNF45949	Post medieval sea defence bank			
MNF45946	Indated possible sea defence wall			
MNF45948	Undated or post medieval possible sea defence bank			
MNF45951	Post medieval sea defences			
MNF45950	Undated possible boundary marker or sea defence bank			
MNF42991	Probable 19th century sea defence bank			

In terms of flooding, this policy would retain the existing level of flood risk, and hence no increase in likely flooding and its subsequent potential effects on the 127 locally important, 2 regionally important, and 124 nationally important but non-designated heritage assets, as well as 20 listed buildings, 3 Scheduled Monuments, and one Conservation Area (see **Annex A3**).

No changes would occur to historic landscape features, and therefore no alteration to the historic landscape character would occur as a result of SMP policy.

Overall, the HTL policy is a continuation of existing shoreline management in this PDZ, which currently holds the line via a system of private and public sea defences. Overall, this policy scores minor negative in terms of disturbance and possible effects of erosion on a number of locally and regionally important heritage assets, and minor positive in terms of maintaining the standard of flood protection to a very large number (253) of non-designated sites and 24 designated sites or areas.

On balance the policy is considered to have a minor positive effect overall.

Alternative Policy Option

The alternative, MR, policy along this frontage results in a range of potential negative effects on the historic environment, not least the disturbance to sites that may occur at the new defence line during its construction, but also due to the increased flooding to sites between the new defence line and the current defence line. The effect of a long term increase in flooding would be dependent on a number of factors including the frequency of the flooding and the location of the realigned defences. If frequency is low, then the possible rate of deterioration of archaeological sites and historic buildings would low. However, erosion could

potentially increase in a MR scenario particularly along the line of the current defences, and any breach locations. Overall, MR would result in an increase in the rate of deterioration of historic environment assets from flooding, an increase in the rate of erosion at some sites, and also a change in the historic landscape character, by reverting areas of 18th, 19th and 20th Century drainage and enclosure to a more natural system that would over time erode the historic landscape character features of the areas between the realigned defences and the current defences, albeit over a very long timescale. This policy would result in potential major negative impact arising from increased flooding and erosion.

Epochs 2 and 3

The uncertainty relating to how the morphology of The Wash will respond to climate change and coastal policy has prevented the SMP from offering a single preferred policy in this area. It follows therefore, that the effects of either option offered (MR or HTL) are subject to those same uncertainties. Equally, it must be stressed that the SMP advocates the selection of the preferred policy based on a determination of the observed shifts in The Wash over time. The assessment for both options must, therefore, be considered indicative and subject to future more informed consideration as the effects of the plan and sea level rise are monitored.,

In the long term, the beneficial effects associated with HTL would remain, whilst the potential adverse impacts of erosion would be reduced in likelihood (as HTL would be selected if there was accretion of the intertidal habitats). However, overall, the minor positive and some minor negative impacts as described in epoch 1 would remain with, on balance, a minor positive effect.

In the long term, the adverse effects associated with MR as described for epoch 1 would be increased, whereby the likelihood and extent of erosion would increase and consequently, the potential loss or disturbance to heritage assets and historic landscape character would therefore be more pronounced. Consequently, the major negative impacts identified for epoch 1 would remain.

PDZ 2

In the same way that PDZ1 was assessed, an assessment for PDZ 2 on the historic environment has been provided for:

- The preferred policy of HTL for epochs 1, 2 and 3; and
- An alternative of MR for epochs 1, 2 and 3.

Epochs 1, 2 and 3

Preferred Policy

The effects of the preferred policy option were similar to those of PDZ1. The HTL policy provides ongoing defence for coastal communities, but will prevent coastal processes from developing naturally. In relation to the historic environment, the preferred policy option of HTL will have an adverse effect on the intent to allow

coastal processes to develop naturally, and could result in increased erosion of any archaeological sites or structures along the foreshore which is expected to affect 12 locally important and 2 regionally important non-designated sites, which are listed as follows (regionally important sites are highlighted in **bold**):

MNF57114	Site of Queen Alexandra's Bungalow			
MNF45986	Site of pre-World War Two sea defences			
MNF43024	Undated sea defences			
MNF43023	Post medieval to modern jetty			
MNF43026	Two possible World War Two buildings			
MNF45967	Thirteen irregular undated mounds, possible evidence of quarrying			
MNF43017	Undated parallel linear banks			
MNF43029	Late post medieval sea defence bank			
MNF45983	Undated mooring posts or remains of groyne			
MNF42976	Earthworks and cropmarks of possible post medieval salt production site			
MNF48498	Possible World War Two wall			
MNF45991	Undated wooden groyne on Hunstanton Beach			
MNF23145	Snettisham Scalp Boer War and World War Two military site			
RCZA222	Peat and grey cley eroding (prehistoric landsurface)			

The scale of any increase in erosion in epoch 1 is considered to be negligible since. The Wash and this section of coastline has been defended for a long period of time and the form of coastline, as seen today, has developed in response to the actual provision of defence. However, in epochs 2 and 3 the potential scale of erosion to these sites would increase with a greater likelihood that the heritage assets listed above would be disturbed and deteriorate to the point where in the long-term they would be destroyed.

Sites and structures along the current defence line would also experience a negligible increase in erosion; however, they would potentially be at risk of disturbance during any further coastal management works through epochs 1, 2 and 3. The sites that could be disturbed are mostly post-medieval or modern in date and locally or regionally important, as listed below (regionally important site is highlighted in **bold**):

MNF57114	Site of Queen Alexandra's Bungalow				
MNF23145	Snettisham Scalp Boer War and World War Two military site				
MNF43019	Undated sea defence banks				
MNF43020	Undated sea defence banks				
MNF43021	Undated sea defence banks				
MNF43022	Possible 19th century sea defence bank				
MNF43029	Late post medieval sea defence bank				
MNF43016	Earthwork of a 19th or 20th century sea bank				
MNF45970	Undated quarry or salt works				
MNF24558	Possible site of World War Two firing range				
MNF48440	Earthworks of possible post medieval extraction pits				
MNF48540	Earthwork remains of a post medieval rifle butt				

MNF48500	Site of World War Two structure or pillbox			
MNF48497	Site of World War Two pillbox			
MNF46180 Material from World War Two beach defences				

In terms of flooding, this policy would retain the existing level of flood risk, and hence no increase in likely flooding and its subsequent potential effects on 119 locally important, 8 regionally important, and 2 nationally important but non-designated heritage assets, as well as 5 listed buildings, 2 Scheduled Monuments, and 2 Conservation Areas (see **Annex A3**) would occur throughout epochs 1, 2 and 3.

No changes would occur to historic landscape features, and therefore no alteration to the historic landscape character would occur as a result of SMP policy.

Overall, the HTL policy is a continuation of existing shoreline management in this PDZ, which holds the line via a system of private and public sea defences. Overall, this policy would result in a minor negative impact resulting from disturbance and possible effects of erosion (due to the negligible increases and the likely investigations that would be carried out), and a major positive impact in terms of maintaining the standard of flood protection to a very large number (129) of non-designated sites and 9 designated sites or areas (5 Listed Buildings, 2 Scheduled Monuments, and two Conservation Areas). On balance this policy is considered to have a minor positive impact.

Alternative Policy Option

The alternative, MR, policy along this frontage results in a range of potential adverse effects on the historic environment, not least the loss of sites that would occur as the shingle ridge rolls back following managed realignment of the defence line particularly during the 2nd and 3rd epochs, with the increasing likelihood of a breach occurring. Consequently, limited disturbance is expected on those sites that are along or immediately behind the current defence line during epoch 1 as a result of MR. This policy would result in a greater level of deterioration of a larger number of the sites along the defence line than the preferred policy particularly in epochs 2 and 3. Deterioration would be expected to the locally and regionally important sites (regionally important site is highlighted in **bold**).

MNF57114	Site of Queen Alexandra's Bungalow				
MNF23145	Snettisham Scalp Boer War and World War Two military site				
MNF43019	Undated sea defence banks				
MNF43020	Undated sea defence banks				
MNF43021	Undated sea defence banks				
MNF43022	Possible 19th century sea defence bank				
MNF43029	Late post medieval sea defence bank				
MNF43016	Earthwork of a 19th or 20th century sea bank				
MNF45970	Undated quarry or salt works				
MNF24558	Possible site of World War Two firing range				
MNF48440	Earthworks of possible post medieval extraction pits				
MNF48540	Earthwork remains of a post medieval rifle butt				
MNF48500	Site of World War Two structure or pillbox				
MNF48497	Site of World War Two pillbox				

In addition, the realigned defences could potentially impact on existing or currently unidentified (buried) heritage assets in the hinterland. Currently the specific sites affected cannot be determined until a realigned defence line is identified. However, there are no designated heritage assets seaward of the dismantled King's Lynn to Snettisham/Hunstanton Railway Line within this PDZ, and any managed realignment is not expected to progress further landward than this feature due to the topography rising inland of this feature. Consequently, any potential MR is not likely to result in any greater than a minor negative impact on heritage assets.

Historic landscape character will mainly remain unchanged, though some potential deterioration in man made features (sea defences and WWII structures) may result in minor and localised visual disturbance to these features, with minor degradation to the historic landscape character, resulting in a minor negative impact.

PDZ₃

Epochs 1, 2 and 3

Preferred Policy

The preferred policy option of HTL was only considered to have one adverse effect during all epochs, namely the effects on coastal processes and the subsequent increased erosion of any archaeological sites or structures on the foreshore, in particular the following locally and regionally important heritage assets (regionally important site is highlighted in bold):

MNF56632	New Hunstanton Pier		
MNF1145 Mesolithic flint artefacts and Middle Saxon inhumations at Gasworks			

Over the three epochs it is likely that the WWII sites and structures will themselves be lost. As all these sites are locally important the significance of the impact would be minor negative.

Sites and structures along the current defence line would potentially be at risk of disturbance during any further coastal management works and improvements to current defences. However, it is expected that only limited areas of these sites may be affected, and appropriate investigation, recording and design would minimise the scale of disturbance to the following sites, such that a minor negative impact would be expected, and the remaining extent of these sites would be protected. The locally and regionally important sites that could be affected are as follows (regionally important site is highlighted in bold italics and the nationally important site is highlighted in bold).

MNF1145 Mesolithic flint artefacts and Middle Saxon inhumations at Gasworks				
MNF1267 Roman features and finds from cliff face at Hunstanton				
MNF41909 World War Two bomb craters and slit trenches				

Hunstanton Co		Hunstanton Conservation Area
	MNF38402	Boston and Lincoln Squares
	MNF45994	Concrete from World War Two beach defences

Without protection areas of the Hunstanton Conservation Area would be eroded, though this is protected with the preferred policy, there is the potential for disturbance to the visual setting of the Conservation Area depending on any potential scheme design. Sensitive design should avoid or minimise any disturbance and as such limited alteration to historic landscape character would occur and consequently no impact is anticipated as a result of this preferred SMP policy.

In terms of flooding, this policy would retain the existing level of flood risk, and hence no increase in likely flooding and its subsequent potential effects on part of site MNF 1145 (see **Annex A3**) within the flood zone would occur. Furthermore, the HTL policy would prevent the erosion of the following locally important heritage assets (regionally important site is highlighted in **bold** italics and the nationally important site is highlighted in **bold**).

MNF1267	Roman features and finds from cliff face at Hunstanton			
MNF41909	World War Two bomb craters and slit trenches			
MNF38402	Boston and Lincoln Squares			
	Hunstanton Conservation Area			
MNF1145 Mesolithic flint artefacts and Middle Saxon inhumations at Gasworks				

Overall, the HTL policy is a continuation of existing shoreline management in this PDZ, and results in a potential minor negative impact as a result of disturbance and possible effects of erosion from the maintenance of defences, but overall a minor positive impact as a result of maintaining the standard of flood protection to 5 locally and regionally important non-designated heritage assets and part of Hunstanton Conservation Area (nationally important).

PDZ 4

Epochs 1, 2 and 3

Preferred Policy

The policy of NAI for three epochs is based on the intent to allow the cliffs to erode naturally, continue to provide their defence function (expected to be beyond the lifetime of the plan in epoch 3) and through erosion - supply sediment to the beach at Hunstanton.

This policy would result in no additional erosion along the foreshore and the sites that are currently preserved or recorded there, due to the potential sourcing of material for the beach from the eroding cliff.

The erosion of the cliff line will result in the loss of 9 locally important heritage assets by the end of epoch 3, most of which are of modern or post-medieval date with the exception of a possible stretch of a feature that is either a post-medieval bank or possible Roman road. Within epoch 3 the lighthouse (which is a Grade II Listed Building) would also be lost, and St Edmund's Chapel (a Grade II Listed Building) could be at risk due to its proximity to the erosion line by the end of epoch 3. Furthermore, a large open area of the Hunstanton Conservation Area would also be lost through erosion over time. These losses would result in a potential major negative impact on the historic environment. The sites that would be affected are as follows (nationally important heritage assets are identified in **bold**).

MNF47480	Possible World War Two structure			
MNF41921	Probable medieval and post medieval banks and ditches			
MNF46562	Undated pits or natural features			
MNF4372	Two Bronze Age pits			
MNF41689	World War Two gun emplacement			
MNF1274	Post medieval field boundary bank or Roman road			
MNF24939	World War Two gun emplacements at Hunstanton Coastal Battery			
MNF41679	Hunstanton World War Two Coastal Battery			
MNF23514	World War Two Royal Navy pillbox and observation tower			
	Hunstanton Conservation Area			
221212/MNF1291	St Edmund's Chapel			
221217/MNF1290	Hunstanton Lighthouse			

The erosion of the notable historic landscape elements of the 2 Listed Buildings and part of the Conservation Area is of significant scale in terms of the PDZ and also significant in terms of the value of the features lost. Since this policy does not represent a change in current management, a minor negative impact could arise due to the loss of these valuable historic landscape features within this PDZ. Proposed mitigation measures should be determined in discussion with English Heritage and the Local Authority Archaeologist, and could range from recording of the Listed Buildings as a minimum measure, up to relocation of the structures further inland.

Alternative Policy Option:

A HTL policy has also been appraised for epoch 3, as this policy would be implemented should erosion risk threaten the properties or infrastructure located above Hunstanton Cliffs (the minor negative impact identified above would therefore be avoided). On the whole, a HTL policy at the cliff would protect the Listed Buildings from destruction, and would avoid further losses to the Conservation Area that might arise during epochs 1 and 2.

In terms of the effect on historic landscape character, the loss of a part of Hunstanton Conservation Area, which is predominantly open ground would be expected to constitute a minor negative impact on the historic landscape character as the key features (such as the Listed Buildings) would remain protected.

The protection and preservation of the two listed buildings and part of Hunstanton Conservation Area, due to a new management direction, would be a major positive impact.

SEA Receptor (based on SI 1633	SMP Objective Category	SMP objective	Feature Identified in the SEA Scoping Report Baseline	SEA Assessment Criteria	SEA Indicator	Assessment
		toric and archaeolo	gical features located	d behind current defen		early defences and the loss of the record this provides of settlement in The Wash
Cultural heritage, including architectural and archaeological heritage	Historic Environment	Provide sufficient time, if required, for research of archaeological features	Historic environment	Will the SMP policy result in a change to designated and non-designated historic features?	Number of designated and non-designated historic features impacted	Policy (HTL): A negligible increase in erosion on the foreshore or defence area would arise which could affect up to 27 locally important and 1 nationally important non-designated heritage assets; however, this policy maintains the standard of flood protection to a very large number (253) of non-designated sites and a number (20 Listed Buildings, 3 Scheduled Monuments, and one Conservation Area) of designated sites or areas within Norfolk. Within Lincolnshire, this policy maintains the standard of flood protection to 453 Listed Buildings. Overall, a minor positive impact. Alternative (MR): MR would result in an increase in the rate of deterioration of historic environment assets from flooding albeit limited due to the frequency of flooding, and an increase in the rate of erosion at some sites along or adjacent to the current defences, as well as a change in the historic landscape character, by reverting areas of 18th, 19th and 20th Century drainage and enclosure to a more natural system. At present the exact number cannot be determined, but given the numerous designated and non-designated sites this would result in a major negative impact.

SEA Receptor (based on SI 1633	SMP Objective Category	SMP objective	Feature Identified in the SEA Scoping Report Baseline	SEA Assessment Criteria	SEA Indicator	Assessment
Potential threats to	Potential threats to low lying historic and archaeological features located behind current defences, in areas adjacent to early defences and the loss of the record this provides of settlement in The Wash					
Cultural heritage, including architectural and	Historic Environment	Provide sufficient time, if required, for research of	Historic environment	Will the SMP policy result in a change to designated and non-	Number of designated and non-designated historic features	Policy (HTL): As epoch 1 however this policy would be preferred if the morphology indicated that overall accretion would arise and therefore a limited likelihood of erosion of heritage assets in the foreshore would occur. Overall, a minor positive impact.
archaeological heritage		archaeological features		designated historic features?	impacted	Policy (MR): As for epoch 1 but the extent and depth of flooding and erosion would increase significantly within these epochs, and as such the adverse effects on designated and non-designated heritage assets would be much greater. Overall, this
5						

SEA Receptor (based on SI 1633	SMP Objective Category	SMP objective	Feature Identified in the SEA Scoping Report Baseline	SEA Assessment Criteria	SEA Indicator	Assessment
Potential threats Cultural heritage, including architectural and archaeological heritage	to low lying his Historic Environment	toric and archaeology Provide sufficient time, if required, for research of archaeological features	gical features located Historic environment	d behind current defen Will the SMP policy result in a change to designated and non- designated historic features?	Ces, in areas adjacent to Number of designated and non-designated historic features impacted	Policy (HTL): An increase in erosion on the foreshore and defence area as well as disturbance due to increased defence size would arise, which could adversely affect 35 locally important and 1 regionally important but non-designated heritage assets; however this policy maintains the standard of flood protection to a large number (129) of non-designated sites and 9 of designated sites or areas (5 Listed Buildings, 2 Scheduled Monuments, and two Conservation Areas). Overall, a minor positive impact. Policy (MR): MR would result in the limited loss or deterioration of 15 locally and regionally important non-designated sites along the current defence line, but could result in the disturbance to an unknown number of archaeological sites or unknown
						importance depending on the location of the realigned defences. In addition, localised deterioration of local historic landscape elements would result in deterioration in the historic landscape character. Although this policy would represent an active change, with negative effects, overall, a minor negative impact is envisaged.
SEA Receptor (based on SI 1633	SEpochs 1, 2 & 3 SMP Objective Category	SMP objective	Feature Identified in the SEA Scoping Report	SEA Assessment Criteria	SEA Indicator	Assessment
			Baseline			
Potential threats Cultural heritage, including architectural and archaeological heritage	to low lying his Historic Environment	Provide sufficient time, if required, for research of archaeological features	gical features located Historic environment	Will the SMP policy result in a change to designated and non-designated historic features?	Number of designated and non-designated historic features impacted	Policy (HTL): Minor increase in rate of erosion of 1 locally important and 1 regionally important non-designated heritage assets on the foreshore, and possible disturbance due to maintaining the defence line of 5 locally and regionally important non-designated sites and the Hunstanton Conservation Area. However, mitigation measures should avoid or minimise the potential disturbance to the Conservation Area. This is offset by the protection of 4 locally and regionally important heritage assets and part of Hunstanton Conservation Area from erosion. Maintains the current historic landscape character. Overall, a minor positive impact.
T.11. 45	15	**				
SEA Receptor (based on SI 1633	SMP Objective Category	vith HTL considered in e	Feature Identified in the SEA Scoping Report Baseline	SEA Assessment Criteria	SEA Indicator	Assessment
		-	T .		<u> </u>	early defences and the loss of the record this provides of settlement in The Wash
Cultural heritage, including architectural and archaeological heritage	Historic Environment	Provide sufficient time, if required, for research of archaeological features	Historic environment	Will the SMP policy result in a change to designated and non-designated historic features?	Number of designated and non-designated historic features impacted	Policy (NAI): There are two Listed Buildings which are at risk of coastal erosion and which may be lost by the end of the third epoch, along with part of Hunstanton Conservation Area, and 9 locally important heritage assets. The loss of the designated listed buildings and part of the Conservation Area would result in a significant loss of historic landscape features. A minor negative impact would arise. Policy (HTL – epoch 3): The implementation of a HTL policy would result in time being allowed for research of archaeological features and would ensure that the two Listed Buildings at threat of erosion are not lost. A major positive impact would arise.

ANNEX A1

All Historic Environment Records (for Norfolk) in SMP Study Area

Reference	Type/Designation	Period	Description
MNF51952/221237	Listed Building Grade II	Post Medieval to Modern	66 Church Street
MNF52132/221236	Listed Building Grade II	Post Medieval to Modern	62 and 63 Church Street (east)
MNF1289	Monument	Roman	The Peddar's Way
MNF2187	Monument	Late Saxon to Medieval	The Sea Bank
488047	Listed Building Grade II		The Church Hall
428318	Listed Building Grade II		Terrington Lodge
428314	Listed Building Grade I		Tower to Church of Saint Clement
428313	Listed Building Grade I		Church of St Clement
428319	Listed Building Grade II		Stable Block North of Terrington Lodge
428322	Listed Building Grade II		Barn 20m north of Emorsgate Farm
428315	Listed Building Grade II		Old Beams
428326	Listed Building Grade II		Lovells Cottage
428616	Listed Building Grade II		17 and 19 Marshland Street
428321	Listed Building Grade II		Emorsgate Farmhouse
428324	Listed Building Grade II		Stable Block to Terrington Court
428320	Listed Building Grade II		Tower House
428323	Listed Building Grade II		Terrington Court including Walls and Entrance
428316	Listed Building Grade II	Deat Marker at	Old Post Office
MNF13532	Monument	Post Medieval	Eau Brink Cut
MNF42136	Monument	Unknown	Undated ring ditch
MNF2192	Conservation Area Monument	Medieval	Terrington St Clement Conservation Area Maidenhouse deserted medieval port
20823	Scheduled Monument	Medievai	Medieval settlement remains north of Kenwick Farm
20023	Scheduled Monument		house
MNF22485	Find Spot	Undated	Medieval pottery finds
MNF13592	Monument	Post Medieval to Modern	King's Lynn Dock Railway
MNF13591	Monument	Post Medieval to Modern	Route of Lynn and Hunstanton Railway
MNF42630	Monument	Post Medieval	Post medieval road
MNF22591	Find Spot	Medieval	Medieval pottery finds
MNF16817	Find Spot	Undated	Undated iron objects
MNF42629	Monument	Unknown	Undated or medieval ditches
MNF22308	Monument	Unknown	Medieval pottery finds
WIN 22300	MOHUMEN	OTHEROWIT	iviedievai pottery iirius
	Scheduled Monument /	Medieval	Medieval cross
	Scheduled Monument / Listed Building Grade II		Medieval cross
31121/428311/MNF 2191 MNF2193/428310	Scheduled Monument / Listed Building Grade II Listed Building Grade II*		Medieval cross St Margaret's Church, Clenchwarton
31121/428311/MNF 2191 MNF2193/428310 428312	Scheduled Monument / Listed Building Grade II Listed Building Grade II* Listed Building Grade II	Medieval Medieval	Medieval cross St Margaret's Church, Clenchwarton Memorial to C Hudson
31121/428311/MNF 2191 MNF2193/428310 428312 MNF22590	Scheduled Monument / Listed Building Grade II Listed Building Grade II* Listed Building Grade II Find Spot	Medieval Medieval Medieval to Post Medieval	Medieval cross St Margaret's Church, Clenchwarton Memorial to C Hudson Medieval pottery finds
31121/428311/MNF 2191 MNF2193/428310 428312 MNF22590 MNF22310	Scheduled Monument / Listed Building Grade II Listed Building Grade II* Listed Building Grade II Find Spot Find Spot	Medieval Medieval Medieval to Post Medieval Medieval	Medieval cross St Margaret's Church, Clenchwarton Memorial to C Hudson Medieval pottery finds Medieval pottery
31121/428311/MNF 2191 MNF2193/428310 428312 MNF22590 MNF22310 MNF58454	Scheduled Monument / Listed Building Grade II Listed Building Grade II* Listed Building Grade II Find Spot Find Spot	Medieval Medieval Medieval to Post Medieval Medieval Medieval	Medieval cross St Margaret's Church, Clenchwarton Memorial to C Hudson Medieval pottery finds Medieval pottery Medieval coin
31121/428311/MNF 2191 MNF2193/428310 428312 MNF22590 MNF22310 MNF58454 MNF2189	Scheduled Monument / Listed Building Grade II Listed Building Grade II* Listed Building Grade II Find Spot Find Spot Find Spot Monument	Medieval Medieval Medieval to Post Medieval Medieval Medieval Medieval Medieval	Medieval cross St Margaret's Church, Clenchwarton Memorial to C Hudson Medieval pottery finds Medieval pottery Medieval coin Multi-period finds and probable site of medieval building
31121/428311/MNF 2191 MNF2193/428310 428312 MNF22590 MNF22310 MNF58454 MNF2189 MNF22594	Scheduled Monument / Listed Building Grade II Listed Building Grade II* Listed Building Grade II Find Spot Find Spot Find Spot Monument Monument	Medieval Medieval to Post Medieval Medieval Medieval Medieval Medieval Medieval Medieval Medieval to Post Medieval	Medieval cross St Margaret's Church, Clenchwarton Memorial to C Hudson Medieval pottery finds Medieval pottery Medieval coin Multi-period finds and probable site of medieval building West Lynn medieval saltern complex
31121/428311/MNF 2191 MNF2193/428310 428312 MNF22590 MNF22310 MNF58454 MNF2189 MNF22594 MNF12385	Scheduled Monument / Listed Building Grade II Listed Building Grade II* Listed Building Grade II Find Spot Find Spot Find Spot Monument Monument Building	Medieval Medieval to Post Medieval Medieval Medieval Medieval Medieval Medieval to Post Medieval Medieval to Post Medieval Medieval	Medieval cross St Margaret's Church, Clenchwarton Memorial to C Hudson Medieval pottery finds Medieval pottery Medieval coin Multi-period finds and probable site of medieval building West Lynn medieval saltern complex Porch House
31121/428311/MNF 2191 MNF2193/428310 428312 MNF22590 MNF22310 MNF58454 MNF2189 MNF22594 MNF12385 MNF42088	Scheduled Monument / Listed Building Grade II Listed Building Grade II* Listed Building Grade II Find Spot Find Spot Find Spot Monument Monument Building Find Spot	Medieval Medieval to Post Medieval Medieval to Post Medieval Medieval Medieval Medieval Medieval to Post Medieval Medieval Post Medieval	Medieval cross St Margaret's Church, Clenchwarton Memorial to C Hudson Medieval pottery finds Medieval pottery Medieval coin Multi-period finds and probable site of medieval building West Lynn medieval saltern complex Porch House Post medieval metal find
31121/428311/MNF 2191 MNF2193/428310 428312 MNF22590 MNF22310 MNF58454 MNF2189 MNF22594 MNF12385 MNF42088 MNF23052	Scheduled Monument / Listed Building Grade II Listed Building Grade II* Listed Building Grade II Find Spot Find Spot Find Spot Monument Monument Building Find Spot Find Spot Find Spot Find Spot Find Spot Find Spot	Medieval Medieval to Post Medieval Medieval Medieval Medieval Medieval Medieval Medieval to Post Medieval Medieval Medieval Post Medieval Medieval Medieval Medieval	Medieval cross St Margaret's Church, Clenchwarton Memorial to C Hudson Medieval pottery finds Medieval pottery Medieval coin Multi-period finds and probable site of medieval building West Lynn medieval saltern complex Porch House Post medieval metal find Medieval pottery finds
31121/428311/MNF 2191 MNF2193/428310 428312 MNF22590 MNF22310 MNF58454 MNF2189 MNF22594 MNF12385 MNF42088 MNF23052 MNF22151	Scheduled Monument / Listed Building Grade II Listed Building Grade II* Listed Building Grade II* Listed Building Grade II Find Spot Find Spot Monument Monument Building Find Spot	Medieval Medieval Medieval to Post Medieval Medieval Medieval Medieval Medieval Medieval to Post Medieval Medieval Medieval Medieval Medieval Medieval Medieval Medieval Medieval	Medieval cross St Margaret's Church, Clenchwarton Memorial to C Hudson Medieval pottery finds Medieval pottery Medieval coin Multi-period finds and probable site of medieval building West Lynn medieval saltern complex Porch House Post medieval metal find Medieval pottery finds Medieval pottery finds
31121/428311/MNF 2191 MNF2193/428310 428312 MNF22590 MNF22310 MNF58454 MNF2189 MNF22594 MNF12385 MNF42088 MNF23052 MNF22151 MNF3293	Scheduled Monument / Listed Building Grade II Listed Building Grade II* Listed Building Grade II* Listed Building Grade II Find Spot Find Spot Monument Monument Building Find Spot Monument	Medieval Medieval to Post Medieval Medieval to Post Medieval Medieval Medieval Medieval Medieval to Post Medieval Medieval Medieval Post Medieval Medieval Medieval Medieval Medieval Medieval Medieval	Medieval cross St Margaret's Church, Clenchwarton Memorial to C Hudson Medieval pottery finds Medieval pottery Medieval coin Multi-period finds and probable site of medieval building West Lynn medieval saltern complex Porch House Post medieval metal find Medieval pottery finds Medieval pottery finds Site of medieval cross
31121/428311/MNF 2191 MNF2193/428310 428312 MNF22590 MNF22310 MNF58454 MNF2189 MNF22594 MNF12385 MNF42088 MNF23052 MNF22151	Scheduled Monument / Listed Building Grade II Listed Building Grade II* Listed Building Grade II* Listed Building Grade II Find Spot Find Spot Monument Monument Building Find Spot Find Spot Find Spot Find Spot Monument Monument Monument Monument Monument Monument Monument	Medieval Medieval to Post Medieval Medieval Medieval Medieval Medieval Medieval Medieval to Post Medieval	Medieval cross St Margaret's Church, Clenchwarton Memorial to C Hudson Medieval pottery finds Medieval pottery Medieval coin Multi-period finds and probable site of medieval building West Lynn medieval saltern complex Porch House Post medieval metal find Medieval pottery finds Medieval pottery finds Site of medieval cross Possible saltworks
31121/428311/MNF 2191 MNF2193/428310 428312 MNF22590 MNF22310 MNF58454 MNF2189 MNF22594 MNF12385 MNF42088 MNF23052 MNF22151 MNF3293 MNF20879	Scheduled Monument / Listed Building Grade II Listed Building Grade II* Listed Building Grade II* Listed Building Grade II Find Spot Find Spot Monument Monument Building Find Spot Find Spot Find Spot Find Spot Monument Monument Monument Monument Monument Monument Monument Monument	Medieval Medieval to Post Medieval Medieval to Post Medieval Medieval Medieval Medieval Medieval to Post Medieval Medieval Medieval Post Medieval Medieval Medieval Medieval Medieval Medieval Medieval	Medieval cross St Margaret's Church, Clenchwarton Memorial to C Hudson Medieval pottery finds Medieval pottery Medieval coin Multi-period finds and probable site of medieval building West Lynn medieval saltern complex Porch House Post medieval metal find Medieval pottery finds Medieval pottery finds Site of medieval cross Possible saltworks Old East Sea Bank
31121/428311/MNF 2191 MNF2193/428310 428312 MNF22590 MNF22310 MNF58454 MNF2189 MNF22594 MNF12385 MNF42088 MNF23052 MNF22151 MNF3293 MNF20879 MNF5528	Scheduled Monument / Listed Building Grade II Listed Building Grade II* Listed Building Grade II* Listed Building Grade II Find Spot Find Spot Find Spot Monument Monument Building Find Spot Monument Monument Find Spot	Medieval Medieval Medieval to Post Medieval Medieval Medieval Medieval Medieval to Post Medieval	Medieval cross St Margaret's Church, Clenchwarton Memorial to C Hudson Medieval pottery finds Medieval pottery Medieval coin Multi-period finds and probable site of medieval building West Lynn medieval saltern complex Porch House Post medieval metal find Medieval pottery finds Medieval pottery finds Site of medieval cross Possible saltworks Old East Sea Bank Medieval pottery finds
31121/428311/MNF 2191 MNF2193/428310 428312 MNF22590 MNF22310 MNF58454 MNF2189 MNF22594 MNF12385 MNF42088 MNF23052 MNF22151 MNF3293 MNF20879 MNF5528 MNF2500	Scheduled Monument / Listed Building Grade II Listed Building Grade II* Listed Building Grade II* Listed Building Grade II Find Spot Find Spot Monument Monument Building Find Spot Find Spot Find Spot Find Spot Monument Monument Monument Monument Monument Monument Monument Monument	Medieval Medieval Medieval to Post Medieval Medieval Medieval Medieval Medieval Medieval to Post Medieval Medieval Post Medieval	Medieval cross St Margaret's Church, Clenchwarton Memorial to C Hudson Medieval pottery finds Medieval pottery Medieval coin Multi-period finds and probable site of medieval building West Lynn medieval saltern complex Porch House Post medieval metal find Medieval pottery finds Medieval pottery finds Site of medieval cross Possible saltworks Old East Sea Bank
31121/428311/MNF 2191 MNF2193/428310 428312 MNF22590 MNF22310 MNF58454 MNF2189 MNF22594 MNF12385 MNF42088 MNF23052 MNF22151 MNF3293 MNF20879 MNF5528 MNF25946	Scheduled Monument / Listed Building Grade II Listed Building Grade II* Listed Building Grade II* Listed Building Grade II Find Spot Find Spot Find Spot Monument Monument Building Find Spot	Medieval Medieval to Post Medieval Medieval Medieval Medieval Medieval Medieval Medieval to Post Medieval Medieval Post Medieval	St Margaret's Church, Clenchwarton Memorial to C Hudson Medieval pottery finds Medieval pottery Medieval coin Multi-period finds and probable site of medieval building West Lynn medieval saltern complex Porch House Post medieval metal find Medieval pottery finds Medieval pottery finds Site of medieval cross Possible saltworks Old East Sea Bank Medieval pottery finds
31121/428311/MNF 2191 MNF2193/428310 428312 MNF22590 MNF22310 MNF58454 MNF2189 MNF22594 MNF12385 MNF42088 MNF23052 MNF22151 MNF3293 MNF20879 MNF5528 MNF22500 MNF22946 MNF22071	Scheduled Monument / Listed Building Grade II Listed Building Grade II* Listed Building Grade II* Listed Building Grade II Find Spot Find Spot Monument Monument Building Find Spot Find Spot Find Spot Monument Monument Find Spot Monument Monument Find Spot	Medieval Medieval Medieval to Post Medieval Medieval Medieval Medieval Medieval Medieval Medieval Post Medieval	Medieval cross St Margaret's Church, Clenchwarton Memorial to C Hudson Medieval pottery finds Medieval pottery Medieval coin Multi-period finds and probable site of medieval building West Lynn medieval saltern complex Porch House Post medieval metal find Medieval pottery finds Medieval pottery finds Site of medieval cross Possible saltworks Old East Sea Bank Medieval pottery finds
31121/428311/MNF 2191 MNF2193/428310 428312 MNF22590 MNF22310 MNF58454 MNF2189 MNF22594 MNF12385 MNF42088 MNF23052 MNF22151 MNF3293 MNF20879 MNF5528 MNF22500 MNF22946 MNF22071 MNF16348	Scheduled Monument / Listed Building Grade II Listed Building Grade II* Listed Building Grade II* Listed Building Grade II Find Spot Find Spot Monument Monument Building Find Spot Monument Monument Find Spot Monument	Medieval Medieval Medieval to Post Medieval Medieval Medieval Medieval Medieval Medieval Medieval Post Medieval	Medieval cross St Margaret's Church, Clenchwarton Memorial to C Hudson Medieval pottery finds Medieval pottery Medieval coin Multi-period finds and probable site of medieval building West Lynn medieval saltern complex Porch House Post medieval metal find Medieval pottery finds Medieval pottery finds Site of medieval cross Possible saltworks Old East Sea Bank Medieval pottery finds Site of post medieval windmill
31121/428311/MNF 2191 MNF2193/428310 428312 MNF22590 MNF22310 MNF58454 MNF2189 MNF22594 MNF12385 MNF42088 MNF23052 MNF22151 MNF3293 MNF20879 MNF5528 MNF22500 MNF22946 MNF22071 MNF16348 MNF2391	Scheduled Monument / Listed Building Grade II Listed Building Grade II* Listed Building Grade II* Listed Building Grade II Find Spot Find Spot Monument Monument Building Find Spot Find Spot Find Spot Find Spot Find Spot Find Spot Monument Monument Monument Find Spot	Medieval Medieval to Post Medieval	Medieval cross St Margaret's Church, Clenchwarton Memorial to C Hudson Medieval pottery finds Medieval pottery Medieval coin Multi-period finds and probable site of medieval building West Lynn medieval saltern complex Porch House Post medieval metal find Medieval pottery finds Medieval pottery finds Site of medieval cross Possible saltworks Old East Sea Bank Medieval pottery finds Site of post medieval windmill Medieval pottery finds
31121/428311/MNF 2191 MNF2193/428310 428312 MNF22590 MNF22310 MNF58454 MNF2189 MNF22594 MNF12385 MNF42088 MNF23052 MNF22151 MNF3293 MNF20879 MNF5528 MNF22500 MNF22946 MNF22071 MNF16348 MNF23053	Scheduled Monument / Listed Building Grade II Listed Building Grade II* Listed Building Grade II* Listed Building Grade II Find Spot Find Spot Monument Monument Building Find Spot Find Spot Find Spot Find Spot Find Spot Find Spot Monument Monument Find Spot	Medieval Medieval to Post Medieval Medieval Late Saxon to Medieval	Medieval cross St Margaret's Church, Clenchwarton Memorial to C Hudson Medieval pottery finds Medieval pottery Medieval coin Multi-period finds and probable site of medieval building West Lynn medieval saltern complex Porch House Post medieval metal find Medieval pottery finds Medieval pottery finds Site of medieval cross Possible saltworks Old East Sea Bank Medieval pottery finds Site of post medieval windmill Medieval pottery finds Saxon and medieval pottery finds Saxon and medieval pottery finds
31121/428311/MNF 2191 MNF2193/428310 428312 MNF22590 MNF22310 MNF58454 MNF2189 MNF22594 MNF12385 MNF42088 MNF23052 MNF22151 MNF3293 MNF22151 MNF3293 MNF22500 MNF22500 MNF22946 MNF22946 MNF22071 MNF16348 MNF22391 MNF23053 MNF42658	Scheduled Monument / Listed Building Grade II Listed Building Grade II* Listed Building Grade II* Listed Building Grade II Find Spot Find Spot Monument Monument Building Find Spot Find Spot Find Spot Find Spot Find Spot Find Spot Monument Monument Find Spot Monument Find Spot	Medieval Medieval to Post Medieval Post Medieval Medieval Post Medieval Post Medieval	Medieval cross St Margaret's Church, Clenchwarton Memorial to C Hudson Medieval pottery finds Medieval pottery Medieval coin Multi-period finds and probable site of medieval building West Lynn medieval saltern complex Porch House Post medieval metal find Medieval pottery finds Medieval pottery finds Site of medieval cross Possible saltworks Old East Sea Bank Medieval pottery finds Site of post medieval windmill Medieval pottery finds Saxon and medieval pottery finds Post medieval sea defence
31121/428311/MNF 2191 MNF2193/428310 428312 MNF22590 MNF22310 MNF58454 MNF2189 MNF22594 MNF12385 MNF42088 MNF23052 MNF22151 MNF3293 MNF20879 MNF5528 MNF22500 MNF22946 MNF22946 MNF22946 MNF22971 MNF16348 MNF23053 MNF23053 MNF23053 MNF42658 MNF20880	Scheduled Monument / Listed Building Grade II Listed Building Grade II* Listed Building Grade II* Listed Building Grade II Find Spot Find Spot Find Spot Monument Monument Building Find Spot Find Spot Find Spot Find Spot Find Spot Find Spot Monument Monument Find Spot Monument Find Spot Find Spot Monument Find Spot Find Spot Monument	Medieval Medieval to Post Medieval Medieval Medieval Medieval Medieval Medieval Medieval Medieval Medieval Medieval Post Medieval Post Medieval Late Saxon to Medieval Post Medieval Late Saxon to Medieval Post Medieval Unknown	St Margaret's Church, Clenchwarton Memorial to C Hudson Medieval pottery finds Medieval pottery Medieval coin Multi-period finds and probable site of medieval building West Lynn medieval saltern complex Porch House Post medieval metal find Medieval pottery finds Medieval pottery finds Site of medieval cross Possible saltworks Old East Sea Bank Medieval pottery finds Site of post medieval windmill Medieval pottery finds Saxon and medieval pottery finds Post medieval sea defence Saxon and medieval pottery finds Undated features and enclosure Undated bank and enclosure
31121/428311/MNF 2191 MNF2193/428310 428312 MNF22590 MNF22310 MNF58454 MNF2189 MNF22594 MNF22594 MNF12385 MNF42088 MNF22051 MNF22151 MNF3293 MNF20879 MNF5528 MNF22500 MNF22946 MNF22946 MNF22946 MNF22971 MNF16348 MNF23053 MNF23053 MNF42658 MNF20880 MNF42659	Scheduled Monument / Listed Building Grade II Listed Building Grade II* Listed Building Grade II* Listed Building Grade II Find Spot Find Spot Find Spot Monument Monument Building Find Spot Find Spot Find Spot Find Spot Find Spot Find Spot Monument Monument Find Spot Monument Find Spot Find Spot Find Spot Find Spot Monument Find Spot Find Spot Monument Find Spot Monument Find Spot Monument Find Spot Monument	Medieval Medieval to Post Medieval Medieval Medieval Medieval Medieval Medieval Medieval Medieval Post Medieval Post Medieval Late Saxon to Medieval Post Medieval Post Medieval Post Medieval	St Margaret's Church, Clenchwarton Memorial to C Hudson Medieval pottery finds Medieval pottery Medieval coin Multi-period finds and probable site of medieval building West Lynn medieval saltern complex Porch House Post medieval metal find Medieval pottery finds Medieval pottery finds Site of medieval cross Possible saltworks Old East Sea Bank Medieval pottery finds Medieval pottery finds Medieval pottery finds Site of post medieval windmill Medieval pottery finds Site of post medieval windmill Medieval pottery finds Saxon and medieval pottery finds Post medieval sea defence Saxon and medieval pottery finds Undated features and enclosure Undated or Saxon linear bank
31121/428311/MNF 2191 MNF2193/428310 428312 MNF22590 MNF22310 MNF58454 MNF2189 MNF22594 MNF12385 MNF42088 MNF22551 MNF22151 MNF3293 MNF20879 MNF5528 MNF22500 MNF22946 MNF22946 MNF22946 MNF22971 MNF16348 MNF23053 MNF20880 MNF42658 MNF20880 MNF42659 MNF42622	Scheduled Monument / Listed Building Grade II Listed Building Grade II* Listed Building Grade II* Listed Building Grade II Find Spot Find Spot Find Spot Monument Monument Building Find Spot Find Spot Find Spot Find Spot Find Spot Find Spot Monument Monument Find Spot Monument Find Spot Find Spot Monument Find Spot Find Spot Monument	Medieval Medieval to Post Medieval Medieval Medieval Medieval Medieval Medieval Medieval Medieval Medieval Medieval Post Medieval Post Medieval Late Saxon to Medieval Post Medieval Late Saxon to Medieval Post Medieval Unknown	St Margaret's Church, Clenchwarton Memorial to C Hudson Medieval pottery finds Medieval pottery Medieval coin Multi-period finds and probable site of medieval building West Lynn medieval saltern complex Porch House Post medieval metal find Medieval pottery finds Medieval pottery finds Site of medieval cross Possible saltworks Old East Sea Bank Medieval pottery finds Site of post medieval windmill Medieval pottery finds Saxon and medieval pottery finds Post medieval sea defence Saxon and medieval pottery finds Undated features and enclosure Undated bank and enclosure
31121/428311/MNF 2191 MNF2193/428310 428312 MNF22590 MNF22310 MNF58454 MNF2189 MNF22594 MNF12385 MNF42088 MNF23052 MNF22151 MNF3293 MNF20879 MNF5528 MNF22500 MNF22946 MNF22971 MNF16348 MNF22971 MNF16348 MNF22391 MNF23053 MNF42658 MNF42659 MNF42659 MNF42624 MNF45950 MNF45948	Scheduled Monument / Listed Building Grade II Listed Building Grade II* Listed Building Grade II* Listed Building Grade II Find Spot Find Spot Monument Monument Building Find Spot Find Spot Find Spot Find Spot Monument Monument Find Spot Monument Monument Monument Monument Monument Monument	Medieval Post Medieval Post Medieval Late Saxon to Medieval Post Medieval Late Saxon to Medieval Post Medieval Unknown Late Saxon	St Margaret's Church, Clenchwarton Memorial to C Hudson Medieval pottery finds Medieval pottery Medieval coin Multi-period finds and probable site of medieval building West Lynn medieval saltern complex Porch House Post medieval metal find Medieval pottery finds Medieval pottery finds Site of medieval cross Possible saltworks Old East Sea Bank Medieval pottery finds Medieval pottery finds Medieval pottery finds Site of post medieval windmill Medieval pottery finds Site of post medieval windmill Medieval pottery finds Saxon and medieval pottery finds Post medieval sea defence Saxon and medieval pottery finds Undated features and enclosure Undated bank and enclosure Undated possible boundary marker or sea defence bank Undated or post medieval possible sea defence bank
31121/428311/MNF 2191 MNF2193/428310 428312 MNF22590 MNF22310 MNF58454 MNF2189 MNF22594 MNF12385 MNF42088 MNF23052 MNF22151 MNF3293 MNF20879 MNF5528 MNF22500 MNF22946 MNF22946 MNF22971 MNF16348 MNF22391 MNF23053 MNF23053 MNF42658 MNF42659 MNF42659 MNF42624 MNF45950	Scheduled Monument / Listed Building Grade II Listed Building Grade II* Listed Building Grade II* Listed Building Grade II Find Spot Find Spot Monument Monument Building Find Spot Find Spot Find Spot Find Spot Monument Monument Monument Find Spot Monument Find Spot Find Spot Monument Monument Monument Monument Monument	Medieval Post Medieval Post Medieval Late Saxon to Medieval Unknown Late Saxon Unknown	St Margaret's Church, Clenchwarton Memorial to C Hudson Medieval pottery finds Medieval pottery Medieval coin Multi-period finds and probable site of medieval building West Lynn medieval saltern complex Porch House Post medieval metal find Medieval pottery finds Medieval pottery finds Site of medieval cross Possible saltworks Old East Sea Bank Medieval pottery finds Medieval pottery finds Medieval pottery finds Site of post medieval windmill Medieval pottery finds Saxon and medieval pottery finds Post medieval sea defence Saxon and medieval pottery finds Undated features and enclosure Undated or Saxon linear bank Undated possible boundary marker or sea defence bank

Reference	Type/Designation	Period	Description
MNF42740	Monument	Unknown	Undated possible enclosures, linear bank and ditch
MNF42654	Monument	Medieval	North Lynn Deserted Medieval Village and church
	Conservation Area		King's Lynn Conservation Area
	Historic Park and Garden	Post Medieval	The Walks, King's Lynn, Grade II Registered Park and
			Garden
NF306	Scheduled Monument		Medieval town walls
NF302	Scheduled Monument		Post-medieval defences
NF172	Scheduled Monument		Greyfriars Tower
NF237	Scheduled Monument		Town wall beside Wyatt Street
NF303 NF174A	Scheduled Monument		Littleport Street Bridge Portion of Town walls in Kettlewell Lane
MNF22072	Scheduled Monument Find Spot	Medieval	Medieval pottery finds
MNF58327	Listed Building	Post Medieval to Modern	Old Battery House, Crossbank Road
MNF42657	Monument	Medieval	Probably medieval saltern mounds
MNF58325	Listed Building	Post Medieval to Modern	1-5 St Edmund's Terrace
MNF45958	Monument	Post Medieval	Post medieval sea defences
MNF5529	Monument	Medieval to Post Medieval	Old West Sea Bank
MNF58326	Listed Building	Post Medieval to Modern	6 St Edmund's Terrace
MNF42737	Monument	Medieval	Possible medieval saltern mound
MNF22392	Find Spot	Late Saxon to Medieval	Medieval pottery finds
MNF42739	Monument	Unknown	Probably post medieval sea defence
MNF5531	Monument	Late Saxon to Medieval	North Lynn deserted medieval village and church
MNF2190	Monument	Unknown	Possible site of undated house
MNF42741	Monument	Unknown	Possibly post medieval enclosure or field
MNF28662	Find Spot	Medieval to Post Medieval	Medieval and post medieval pottery finds
MNF42623	Monument	Medieval	Medieval salt works
MNF5545	Monument	Unknown	Undated mound
MNF22495	Monument	Medieval	Undated but probably medieval saltern mound
MNF5546	Monument	Medieval to Post Medieval	Medieval to post medieval enclosure
MNF43223	Monument	World War Two	North Lynn Farm German Prisoner of War Camp
MNF42619 MNF42744	Monument Monument	Post Medieval Late Saxon to Medieval	Earthwork of post medieval sea bank Saxon or medieval salt works
MNF42744 MNF42743	Monument	Late Saxon to Medieval	Saxon or medieval salt works Saxon or medieval salt works
MNF42743 MNF42660	Monument	Medieval	Probably medieval salt works Probably medieval saltern mounds
MNF22552	Find Spot	Medieval	Medieval pottery finds
MNF22501	Find Spot	Medieval	Medieval pottery finds
MNF42610	Monument	Medieval	Cropmarks of possible undated saltern mounds
MNF45945	Monument	Unknown	Undated post group
384099	Listed Building (Grade II)		8 Ferry Square
384098	Listed Building (Grade II)		Ferry House
384303	Listed Building (Grade II)		114 and 116 St Peter's Road
384306	Listed Building (Grade II)		Marlborough House
384305	Listed Building (Grade II*)		Church of St Peter
384304	Listed Building (Grade II)		170-176 St Peter's Road
MNF22152	Find Spot	Medieval	Medieval pottery finds
MNF45951	Monument	Post Medieval	Post medieval sea defences
MNF42717	Monument	Medieval	Earthwork of medieval saltern
MNF45946	Monument	Unknown	Undated possible sea defence wall
MNF22494	Find Spot	Medieval	Medieval pottery finds
MNF22496 MNF42718	Monument Monument	Medieval Medieval	Medieval saltern mound and pottery sherds Earthwork of medieval salterns
MNF42718 MNF43219	Monument	Medieval to Post Medieval	Medieval and post medieval earthworks
MNF42664	Monument	Post Medieval	Post medieval sea defence
MNF22553	Find Spot	Medieval	Medieval pottery finds
MNF42738	Monument	Unknown	Possible undated sea defence
MNF23051	Monument	Late Saxon to Medieval	Late Saxon and medieval features and finds
MNF42714	Monument	Medieval	Earthworks of medieval salterns
MNF42746	Monument	Post Medieval	Post medieval sea defence
MNF42736	Monument	Medieval	Possible medieval saltern mounds
MNF42663	Monument	Medieval	Possible medieval saltern mounds
MNF22998	Monument	Roman to Medieval	Cropmarks of a probable medieval saltern mound
MNF42707	Monument	World War Two	Site of World War Two defence emplacement
MNF22587	Find Spot	Medieval	Medieval pottery finds

Reference	Type/Designation	Period	Description
MNF42613	Monument	Medieval	Cropmark of undated but possibly medieval saltern mound
MNF42604	Monument	Post Medieval to Modern	Cropmark of undated but probably post medieval ring ditch
MNF16832	Find Spot	Unknown	Undated spearhead
MNF22595	Find Spot	Medieval	Medieval pottery finds
MNF42614	Monument	Medieval	Cropmark of possible medieval saltern mound
MNF42602	Monument	Unknown	Cropmark of possible undated sqaure enclosure
MNF42715	Monument	Medieval	Earthworks of medieval salterns
MNF23132	Find Spot	Medieval	Medieval pottery finds
MNF42662	Monument	Medieval	Medieval to post medieval features
MNF42615	Monument	Medieval	Cropmarks of a number of possible medieval saltern mounds
MNF22502	Find Spot	Medieval	Medieval pottery finds
MNF42742	Monument	Post Medieval	Probably post medieval sea defence
	Monument	Medieval to Post Medieval	Possible medieval salterns and possible post medieval fort
MNF42735	Monument	Medieval	Possible medieval saltern
MNF42698	Monument	Medieval	Medieval saltern mound
MNF42734	Monument	Medieval	Possible medieval salterns
MNF13784	Monument	Medieval to Post Medieval	Medieval saltern converted into post medieval
WINF 13704	Monument	iviedievai to Fost iviedievai	fortification
MNF42665	Monument	Post Medieval	Post medieval sea defences
MNF42606	Monument	Medieval	Cropmark of possible medieval saltern mound
MNF42697	Monument	Medieval to Post Medieval	Medieval saltern mound
MNF13609	Monument	World War Two	Site of World War decoy airfield for Sutton Bridge Airfield
MNF45952	Monument	Post Medieval	Post medieval sea defences
MNF42733	Monument	Medieval	Possible medieval salterns
MNF42696	Monument	Medieval	Possible medieval saltern
MNF45947	Monument	Unknown	Undated post alignment
MNF45949	Monument	Post Medieval	Post medieval sea defence bank
MNF42618	Monument	Post Medieval	Earthwork and cropmark of post medieval sea bank
MNF42691	Monument	Medieval	Possible medieval salterns
MNF42661	Monument	Unknown	Undated enclosure
MNF22589	Monument	Unknown	Undated mound
MNF40854	Find Spot	Late Saxon to Medieval	Late Saxon pottery sherd and medieval roof tiles
MNF42700	Monument	Medieval	Possible medieval saltern
MNF42690	Monument	Medieval	Possible medieval saltern
MNF3296/222181	Listed Building Grade II	Post Medieval to Modern	Old Hall, Hall Lane
MNF13830	Find Spot	Post Medieval	Post medieval finger ring, 4 Birkbeck Close
	Monument	Unknown	Jetty of unknown date
MNF45955 MNF42694	Monument	Medieval to Post Medieval	Possible medieval salterns and possible post medieval
			bank
MNF45953	Monument	Post Medieval	Post medieval revetment, quay or landing stage
MNF42616	Monument	Medieval	Medieval salt works
MNF39518	Monument	Cold War	Site of Cold War Royal Observer Corps post
MNF45954	Monument	Unknown	Rrevetment, quay or landing stage of unknown date
MNF3295/222179	Listed Building Grade II*	Late Saxon to Post Medieval	St Mary's Church, South Wootton
222180	Listed Building Grade II		Memorial to E Hammond
MNF42692	Monument	Medieval	Possible medieval salterns
222128	Listed Building Grade II		Rising Lodge
221935	Listed Building Grade II		Church Farmhouse
221934	Listed Building Grade I		Ruins of Church of St James
221975	Listed Building Grade II		Warren Farmhouse
MNF25503	Find Spot	Medieval	Medieval coin
MNF42600	Monument	Medieval to Post Medieval	Possible medieval salt works
MNF22588	Monument	Post Medieval	Medieval pottery finds
MNF17967	Find Spot	Late Saxon	Late Saxon sherd
MNF42632	Monument	Medieval	Medieval salt works
MNF42695	Monument	Medieval	Possible medieval salterns
MNF42684	Monument	Medieval	Possible medieval salterns

MMF-2500 Monument Prolitoric Prolitoric Prolitoric pot boiler scatter Monument Medieval Medieval Medieval Salt works MMF-25055 Monument Medieval Medieval Salt works MMF-25056 Monument Prolitoric Prolitoric Prolitoric pot boiler scatter MMF-25056 Monument Prolitoric MMF-25056 Monument Prolitoric P	Reference	Type/Designation	Period	Description
MMF26050 Monument Prehistoric Prehistoric pot boiler scatter MMF26050 Monument Medieval Medieval Medieval Monument Medieval Monument Medieval Monument Medieval Post medieval satterns MMF26269 Monument Medieval Post Medieval Post medieval satterns MMF262732 Monument Medieval Post Medieval Post medieval satterns MMF262732 Monument Medieval Post Medieval Post medieval satterns MMF26273 Monument Medieval to Post Medieval Earthwork of medieval value post medieval sattern MMF26298 Monument Medieval to Post Medieval Earthwork of medieval sattern MMF26298 Monument Medieval to Post Medieval Earthwork of medieval sattern MMF26298 Monument Medieval to Post Medieval Earthwork of medieval sattern MMF26298 Monument Medieval MMF26298 Earthwork of medieval sattern MMF26298 Monument Medieval MMF26298 Earthwork of medieval sattern mounds and former satterns of possible medieval satterns mounds and former possible medieval satterns and multi-period finds mounds and former possible medieval satte	MNF42729	Monument	Unknown	Undated linear feature
MMF-26283 Monument Medieval Medieval salt works MMF-262674 Monument Pest Medieval Post medieval salterns MMF-26276 Monument Medieval Post Medi	MNF42601	Monument	Post Medieval	Post medieval sea defence
MMF42899 Monument Medioval Post Medieval Post medieval saterns MMF42872 Monument Medioval Post Medieval Post medieval saterns MMF42721 Monument Medieval Post Medieval Post medieval saterns MMF42722 Monument Medieval Post Medieval Earthwork of Indieval or post medieval satern MMF42898 Monument Medieval Information Medieval Post Medieval Earthwork of Indieval satern MMF42800 Monument Medieval Information Medieval Post Medieval Earthwork of Indieval satern MMF42800 Monument Medieval Information Medieval Information Info	MNF25005	Monument	Prehistoric	Prehistoric pot boiler scatter
MIFE26714 Monument Medieval Posts bible modeleval satterns MIFE2721 Monument Medieval In Post Medieval Post medieval auter channels and water meadows MIFE2721 Monument Medieval Post medieval Post medieval auter meadows MIFE2721 Monument Medieval Post medieval prost medieval sattern MIFE2686 Monument Information MiFE2686 Monument Medieval Information MIFE26870 Monument Medieval Information MIFE26870 Monument Medieval MIFE26870 Monument Medieval MIFE26870 Monument Medieval MIFE26870 Monument Medieval MIFE26870 Monument MIF	MNF42635	Monument	Medieval	Medieval salt works
MINE42732 Monument Post Medieval Post Medieval Post Medieval attent channels and water meadows MINE4271 Monument Medieval Medieval Post Medieval Saltern MINE42820 Monument Medieval Post Medieval Post Medieval Saltern MINE42820 Monument Medieval Medieval Post Medieval Corporative of proseible medieval saltern MINE42820 Monument Medieval Medieval Corporative of proseible medieval saltern mounds and former saltmassis deather Mine42820 Monument Medieval Late medieval saltern mounds and former saltmassis deather Mine42820 Monument Medieval Late medieval saltern mounds and former saltmassis deather Mine42820 Monument Medieval Late medieval saltern mounds and former saltmassis deather Mine42820 Monument Medieval Mooring bollards of unknown date Mine42820 Monument Medieval Medieval Salton and medieval pottery sherds, The Den' Mine42820 Monument Unknown Mooring bollards of unknown date Mine42820 Monument Unknown Possible unduted building and fisaltures Mine42200 Monument Medieval Medieval Salton and medieval salterns and post medieval apricultural system Mine42200 Monument Medieval Medieval Salton Mine42200 Monument Medieval Medieval Salton Mine42200 Monument Medieval Mooring Monument Medieval Salton Mine42200 Monument Medieval Monument Medieval Salton Mine42200 Monument Medieval Monument	MNF42699	Monument	Post Medieval	Post medieval sea bank
MINF32721 Monument Medieval Dest Medieval Post Bible medieval saltern MINF3289 Monument Medieval Unknown Reventment of Unknown MINF32896 Monument Medieval Dest Medieval Dest Medieval Dest Medieval Saltern MINF3280 Monument Medieval Dest Medieval MinF3282 Monument Medieval Multi-period finds MinF3283 Monument Medieval Medieval Medieval Medieval Medieval Medieval Medieval Medieval Medieval Saltern Medieval Dest Medieval	MNF42674	Monument	Medieval	Possible medieval salterns
MNF4288 Monument Unknown Bevelment of unknown date MNF42820 Monument Unknown Bevelment of unknown date MNF42820 Monument Medeval Cropmarks of possible medieval saltern MNF42820 Monument Medeval Cropmarks of possible medieval saltern mounds and formar salthwarks chainvel MNF42820 Monument Medieval Multi- period finds Multi- period finds MNF4288 Monument Medieval Unknown Mooring bollards of unknown date MNF42839 Monument Medieval Unknown Mooring bollards of unknown date MNF42839 Monument Medieval Modeval Saxon and medieval pottery sherds, and tiles MNF42831 Monument Medieval Modeval Saxon and medieval pottery sherds, The Den MNF42831 Monument Unknown Modeval Saxon and medieval pottery sherds, The Den MNF42834 Monument Unknown Possible modeval salt works MNF42834 Monument Unknown Possible undated building and features MNF42703 Morument Unknown Possible undated building and features MNF42703 Monument Medieval Possible medieval salterns and post medieval agricultural system MNF42887 Monument Late Saxon to Modeval Possible medieval salterns MNF42888 Monument Acedieval Possible medieval salterns MNF42888 Monument Acedieval Possible medieval salterns MNF42888 Monument Medieval Possible medieval salterns MNF42888 Monument Medieval Possible medieval salterns MNF42888 Monument Medieval Possible medieval salterns MNF42898 Monument Medieval Possible medieval salterns MNF42898 Monument Modeval Possible modeval salterns MNF42898 Monument Modeval Possible medieval salterns MNF42898 Monument Modeval Possible medieval salterns modeval possible modeval salterns MNF4	MNF42732	Monument	Post Medieval	Post medieval water channels and water meadows
MNF42620 Monument Medieval Deat Medieval Cropmarks of possible medieval saltern Monument Medieval Cropmarks of possible medieval saltern Monument Medieval Cropmarks of possible medieval saltern mounds and former saltmarsh channel Cropmarks of possible medieval saltern mounds and Monument Personal Monument Medieval Multi-period finds Monument Medieval Multi-period finds Monument Medieval Monument Monument Medieval Monument	MNF42721	Monument	Medieval to Post Medieval	Earthwork of medieval or post medieval saltern
MNF42620 Morument Modeleval i Dest Medieval Earthwork of medieval saltern MNF42680 Morument Modeleval i Morument Modeleval i Comparks of possible medieval saltern mounds and former saltmarsh channel MNF2188 Morument MNF2188 Morument MNF42637 Morument MNF42639 Morument MNF42631 Morument MNF42631 Morument MNF42631 Morument Modeleval Morument MNF42634 Morument Modeleval Modeleval Modeleval Morument Modeleval Modeleval Modeleval Possible undated building and features MNF42703 Morument Modeleval to Post Medleval Possible undated building and features MNF42687 Morument Modeleval to Post Medleval Possible undated building and features MNF42688 Morument Modeleval Mo		Monument	Medieval	Possible medieval saltern
MNF42620 Monument Medieval Cropmarks of possible medieval saltern mounds and former saltmarsh channel MNF2188 Monument Roman to Medieval Multi - period finds MNF3292 Monument Medieval Medieval Multi - period finds MNF42695 Monument Medieval Medieval Medieval warehouses and medieval pottery sherds and files MNF42695 Monument Medieval Medieval Saxon and medieval pottery sherds. The Den' MNF42691 Monument Medieval Medieval Saxon and medieval pottery sherds, "The Den' MNF42691 Monument Medieval Possible medieval salt works MNF42731 Monument Medieval Possible medieval salterns and post medieval pottery sherds, "The Den' MNF42731 Monument Medieval Possible medieval salterns and post medieval possible medieval salterns MNF42687 Monument Medieval Multi- portiol finds MNF42687 Monument Medieval Possible medieval salterns MNF42689 MNF42689 Monument Medieval Possible medieval salterns MNF42689 Monument Medieval Possible medieval salterns MNF42689 Monument Medieval Multi- portiol finds MNF42689 Monument Post Medieval Multi- portiol finds MNF42689 Monument Post Medieval Multi- portiol finds MNF42689 Monument Medieval Possible medieval salterns and pottery sherds, saltern with medieval and Saxon pottery sherds. Saxon MNF42689 Monument Medieval Possible medieval salterns and pottery sherds and salterns medieval salterns and pottery sherds MNF42689 Monument Medieval Possible medieval salterns and pottery sherds MNF42689 Monument Medieval Possib				
MNF2188 Monument Roman to Medieval Multi- period finds MNF3282 Monument Medieval Late moderal warehouses and medieval pottery sherds and files MNF42631 Monument Medieval Medieval Sand files MNF42631 Monument Medieval Medieval Medieval salt works MNF42631 Monument Medieval Medieval Saxon and medieval pottery sherds, The Den' MNF42634 Monument Medieval Possible medieval salt works MNF42634 Monument Unknown Possible undated building and features MNF42703 Monument Medieval Possible undated values aslatems MNF42703 Monument Medieval Possible medieval saltems MNF42704 Monument Medieval Possible medieval saltems MNF42687 Monument Medieval Possible medieval saltems MNF42688 Monument Medieval Possible medieval saltems MNF42689 Monument Medieval Possible medieval saltems MNF42673 Monument Medieval Possible medieval saltems MNF42673 Monument Medieval Possible medieval saltems MNF42674 Monument Medieval Possible medieval saltems MNF42675 Monument Medieval Possible medieval saltems MNF42676 Monument Medieval Possible medieval saltems MNF42677 Monument Medieval Possible medieval saltems MNF42678 Monument Medieval Possible medieval saltems MNF42679 Monument Medieval Possible medieval saltems MNF42679 Monument Medieval Possible medieval saltems MNF42680 Monument Post Medieval Possible medieval saltems MNF42680 Monument Medieval Possible medieval saltems MNF42680 Mo				
MMF2282 Monument Medieval Late modieval works and medieval pottery shords and tiles modieval works and medieval pottery shords and tiles modieval works works and medieval pottery shords and tiles modieval works works and medieval pottery shords and tiles works MMF42831 Monument Medieval Medieval Medieval works WMF42831 Monument Medieval Medieval Saxon and medieval pottery shords, The Den' MMF42838 Find Spot Late Saxon to Medieval Saxon and medieval pottery shords, The Den' MMF42831 Monument Medieval Possible medieval salt works MMF42731 Monument Medieval Dost Medieval Possible medieval salterns and post medieval pagricultural system MMF42731 Monument Medieval Possible medieval salterns and post medieval agricultural system MMF42887 Monument Medieval Possible medieval salterns MMF42887 Monument Medieval Possible medieval Saxon/medieval features and multi-period finds MMF42887 Monument Medieval Possible medieval salterns MMF42873 Monument Medieval Possible medieval salterns MMF428702 Monument Medieval Possible medieval salterns MMF428702 Monument Medieval Possible medieval salterns MMF428702 Monument Medieval Possible medieval salterns MMF43831 Find Spot Medieval Medieval Possible medieval salterns MMF43831 Find Spot Medieval Medieval Possible medieval saltern MMF43831 Find Spot Medieval Medieval Multi-period linds MMF43831 Find Spot Medieval Medieval Medieval Possible medieval saltern Minedieval and Saxon pottery shords, saltern with medieval and Saxon pottery shords, saxon MMF43831 Find Spot Medieval Medieval Possible medieval saltern Medieval Possible medieval saltern Medieval Possible medieval saltern Medieval MMF43831 Monument Medieval Possible medieval saltern medieval saltern mound MMF43831 Monument Medieval Possible medieval salterns and possible medieval salterns and possible medieval saltern	MNF42620	Monument	Medieval	
MNF35929 Monument Unknown Medieval Late medieval warehouses and medieval pottery sherds and tiles and tile	MNF2188	Monument	Roman to Medieval	
MNF45959 Monument Unknown Mooring bollards of unknown date	MNF3292			·
MNF3288 Find Spot Late Saxon to Medieval Saxon and medieval pottery sherds, "The Den' MNF42834 Monument Medieval Disknown Possible undated building and features MNF42731 Monument Unknown Possible undated building and features MNF42731 Monument Medieval to Post Medieval Possible undated building and features MNF42731 Monument Medieval to Post Medieval Possible undated building and features MNF42731 Monument Medieval Possible medieval salterns and post medieval agricultural system Possible medieval salterns MNF42888 Monument Medieval Possible medieval salterns MNF42881 Monument Medieval Possible medieval salterns MNF42873 Monument Medieval Possible medieval salterns MNF42873 Monument Medieval Possible medieval salterns MNF5273 Monument Medieval Possible medieval salterns MNF5273 Monument Medieval Possible medieval salterns MNF5273 MNF5274 Find Spot Post Medieval Possible medieval salterns MNF5275 Monument Medieval Possible medieval salterns MNF5275 Monument Medieval Possible medieval salterns MNF19801 Monument Medieval Possible medieval salterns MNF19801 Monument Medieval Medieval Possible medieval salterns MNF19801 Monument Medieval Alexandria Medieval salterns and pils Medieval Medieval saltern Medieval Medieval Medieval saltern Medie				and tiles
MNF3288 Find Spot Late Saxon to Medieval Saxon and medieval pottery sherds, 'The Den' MNF42634 Monument Medieval Possible medieval salt works MNF42731 Monument Medieval Possible medieval salt works MNF42733 Monument Medieval Possible medieval salterns and post medieval agricultural system MNF42703 Monument Medieval Possible medieval salterns and post medieval agricultural system MNF42703 Monument Medieval Possible medieval salterns MNF42887 Monument Medieval Possible medieval salterns MNF42688 Monument Medieval Possible medieval salterns MNF42673 Monument Medieval Possible medieval salterns MNF56219 Find Spot Early Mesolithic to Medieval Multi-period finds MNF50373 Find Spot Post Medieval Possible medieval pottery sherds, 80 Nursery Lane MNF42702 Monument Medieval Possible medieval pottery sherds, 80 Nursery Lane MNF19802 Find Spot Medieval Medieval Possible medieval pottery sherds, 80 Nursery Lane MNF19802 Find Spot Medieval Medieval Possible medieval pottery sherds, 80 Nursery Lane MNF19801 Monument Unknown Possible saltern with medieval and Saxon pottery sherds, 80 Nursery Lane MNF19801 Monument Unknown Possible saltern with medieval and Saxon pottery sherds, 80 Nursery Lane MNF19801 Monument Post Medieval Possible post medieval salter of former ralival MNF19801 Monument Post Medieval Possible post medieval salter should be saltern with medieval and Saxon pottery sherds MNF19804 Monument Post Medieval Possible post medieval salter should be saltern shou		Monument	Unknown	
MNF42634 Monument Medieval Possible medieval salt works MNF42731 Monument Unknown Possible undated building and features MNF42731 Monument Medieval to Post Medieval MNF42687 Monument Medieval Possible medieval salterns and post medieval salterns MNF42688 Monument Medieval Possible medieval salterns MNF42688 Monument Medieval Possible medieval salterns MNF42688 Monument Medieval Possible medieval salterns MNF42687 Monument Medieval Possible medieval salterns MNF42687 Monument Medieval Possible medieval salterns MNF50373 Find Spot Post Medieval Multi-period finds MNF50373 Find Spot Post Medieval Multi-period finds MNF50373 Find Spot Post Medieval Possible medieval pottery sherds, 80 Nursery Lane MNF50373 Find Spot Medieval Possible medieval pottery sherds, 80 Nursery Lane MNF19802 Find Spot Medieval Possible medieval salterns MNF19802 Find Spot Medieval Medieval Medieval Possible medieval salterns MNF19803 Monument Driknown Possible saltern with medieval and Saxon pottery sherds, east side of former railway MNF19831 Find Spot Lower Palaeolithic to Late Saxon Palaeolithic filint handaxe and Nocilithic flint implements from Ramleh, Nursery Lane MNF42680 Monument Post Medieval Possible post medieval salterns MNF42681 Monument Post Medieval Possible post medieval saltern with medieval pottery sherds and siag, south of Lamwonning (west of road) MNF42682 Monument Medieval Possible medieval saltern and enclosure MNF42683 Monument Medieval Possible medieval saltern and enclosure MNF42684 Monument Medieval Possible medieval saltern and enclosure MNF42685 Monument Medieval Possible medieval saltern and pits MNF42686 Monument Medieval Possible medieval saltern and pits MNF42687 Monument Medieval Possible medieval saltern and pits MNF42688 Monument Medieval Possible medieval saltern and pits MNF42689 Monument Medieval Possible medieval saltern and pits MNF42689 Monument Medieval Possible medieval saltern MNF42689 Monument Medieval Possible medieval saltern MNF42689 Monument Medieval Possible medieval saltern MNF42672 Monumen				
MNF42731 Monument Unknown Possible undated building and features MNF42703 Monument Medieval to Post Medieval MNF42687 Monument Medieval Possible medieval salterns and post medieval agricultural system MNF19715 Monument Late Saxon to Medieval Saxon medieval salterns MNF19715 Monument Medieval Possible medieval salterns MNF42688 Monument Medieval Possible medieval salterns MNF42687 Monument Medieval Possible medieval salterns MNF56219 Find Spot Early Mesolithic to Medieval Multi-period finds MNF56219 Find Spot Post Medieval Multi-period finds MNF56219 Monument Medieval Possible medieval salterns MNF19802 Monument Medieval Possible medieval salterns MNF19802 Find Spot Medieval Possible medieval salterns MNF19802 Find Spot Medieval Medieval Possible saltern solvent services and s				
MNF42687 Monument Medieval to Post Medieval agricultural system MNF42687 Monument Medieval Late Saxon to Medieval Saxon/medieval features and multi-period finds MNF19715 Monument Late Saxon to Medieval Possible medieval salterns MNF42683 Monument Medieval Possible medieval salterns MNF42673 Monument Medieval Multi-period finds MNF56219 Find Spot Early Mesolithic to Medieval Multi-period finds MNF426702 Monument Medieval Possible medieval salterns MNF42702 Monument Medieval Possible medieval salterns MNF19801 Find Spot Medieval Possible medieval pottery sherds, and ated shells and bone MNF19801 Monument Unknown Possible saltern with medieval and Saxon pottery sherds, and salterns MNF19801 Monument Unknown Possible saltern with medieval and Saxon pottery sherds, ask side of former railway MNF19801 Monument Post Medieval Medieval pottery sherds, undated shells and bone Possible saltern with medieval and Saxon pottery sherds, saxon from Ramleh, Nursery Lane MNF42680 Monument Post Medieval Possible post medieval salterns MNF42680 Monument Post Medieval Medieval Possible post medieval salterns MNF42681 Monument Medieval Possible post medieval salterns MNF42682 Monument Medieval Possible medieval salterns MNF42684 Monument Medieval Possible medieval salterns and enclosure MNF42686 Monument Medieval Possible medieval salterns and pits MNF42686 Monument Medieval Possible medieval salterns and pits MNF42689 Monument Medieval Possible medieval salterns MNF4				
MNF12687 Monument Medieval Possible medieval salterns MNF19715 Monument Late Saxon to Medieval Saxon/medieval salterns MNF19715 Monument Medieval Possible medieval salterns MNF12688 Monument Medieval Possible medieval salterns MNF126819 Find Spot Early Mesolithic to Medieval Multi-period finds MNF56219 Find Spot Post Medieval Possible medieval salterns MNF12672 Monument Medieval Possible medieval salterns MNF12672 Monument Medieval Possible medieval salterns MNF19802 Find Spot Post Medieval Possible medieval salterns MNF19802 Find Spot Medieval Possible medieval salterns MNF19801 Monument Unknown Possible medieval salterns MNF19802 Find Spot Medieval Medieval Medieval Medieval pottery sherds, undated shells and bone Possible saltern with medieval and Saxon pottery sherds, east side of former railway Possible saltern with medieval and Saxon pottery sherds, east side of former railway Possible saltern with medieval and Saxon pottery sherds, east side of former railway Possible saltern with medieval and Saxon pottery sherds, east side of former railway Possible saltern with medieval and Saxon pottery sherds, east side of former railway Possible form medieval possible post medieval saltern shows possible post medieval sea defences/boundary banks MNF24117 Find Spot Roman to Medieval Possible post medieval ridge and furrow MNF42681 Monument Post Medieval Possible medieval asterns MNF42681 Monument Medieval Possible medieval salterns MNF42682 Monument Medieval Possible medieval salterns MNF42683 Monument Medieval Possible medieval saltern and enclosure Medieval Possible medieval saltern and multi-period cottery sherds MNF42686 Monument Medieval Possible medieval saltern and multi-period possible medieval saltern and pits Monument Medieval Possible medieval saltern mound MNF42689 Monument Medieval Possible medieval saltern MNF42689 Monument Medieval Possible medi				
MNF12687 Monument Medieval Possible medieval salterns MNF19715 Monument Late Saxon to Medieval Saxon/medieval features and multi-period finds MNF19715 Monument Medieval Possible medieval salterns MNF12683 Monument Medieval Possible medieval salterns MNF26873 Monument Medieval Possible medieval salterns MNF56219 Find Spot Early Mesolithic to Medieval Multi-period finds MNF590373 Find Spot Post Medieval Possible medieval salterns MNF19802 Monument Medieval Possible medieval salterns MNF19805 Find Spot Medieval Possible medieval salterns MNF19801 Monument Unknown Possible saltern with medieval and Saxon pottery sherds, undated shells and bone MNF19801 Monument Unknown Possible saltern with medieval and Saxon pottery sherds, east side of former railway and Saxon pottery sherds, east side of former railway and Saxon pottery sherds. MNF19801 Lower Palaeolithic to Late Palaeolithic flint handaxe and Neolithic flint implements from Ramleh, Nursery Lane MNF19804 Monument Post Medieval Possible post medieval sea defences/boundary banks MNF24117 Find Spot Roman to Medieval Medieval pottery sherds and slag, south of Lamwonning (west of road) MNF42680 Monument Medieval Possible medieval salterns MNF42681 Monument Medieval Possible medieval salterns MNF42686 Monument Medieval Possible medieval saltern and enclosure MNF42686 Monument Medieval Possible medieval saltern and enclosure MNF42686 Monument Medieval Possible medieval saltern and pits MNF42686 Monument Medieval Possible medieval saltern and pits MNF42689 Monument Medieval Possible medieval salterns and pits MNF42689 Monument Medieval Possible medieval salterns MNF42689 Monument Medieval Possible medieval salterns MNF42689 Find Spot Medieval Possible medieval salterns MNF42689 Monument Medieval Possible medieval salterns MNF42689 Monument Modern Modern Modern Spipwrecks MNF42689 Monumen	MNF42703	Monument	Medieval to Post Medieval	·
MNF19715 Monument Late Saxon to Medieval Possible medieval factures and multi-period finds MNF42688 Monument Medieval Possible medieval salterns MNF42673 Monument Medieval Possible medieval salterns MNF50373 Find Spot Early Mesolithic to Medieval Multi-period finds MNF50373 Find Spot Post Medieval Possible medieval pottery sherds, 80 Nursery Lane MNF42702 Monument Medieval Possible medieval pottery sherds, 80 Nursery Lane MNF19802 Find Spot Medieval Medieval Possible medieval salterns MNF19802 Find Spot Medieval Monument Unknown Possible saltern with medieval and Saxon pottery sherds, MNF19801 Monument Unknown Possible saltern with medieval and Saxon pottery sherds, east side of former railway MNF19801 Lower Palaeolithic to Late Saxon Rameh, Nursery Lane MNF42680 Monument Post Medieval Possible post medieval sea defences/boundary banks from Rameh, Nursery Lane MNF42680 Monument Post Medieval Possible post medieval sea defences/boundary banks MNF42681 Monument Post Medieval Possible post medieval ridge and furrow MNF42682 Monument Medieval Possible medieval salterns MNF42675 Monument Medieval Possible medieval salterns MNF42675 Monument Medieval Possible medieval salterns MNF42686 Monument Medieval Possible medieval salterns MNF42686 Monument Medieval Possible medieval salterns MNF42686 Monument Medieval Possible medieval salterns and pits MNF42686 Monument Modern Mo	1.10 LE 1000E			
MNF42688 Monument Medieval Possible medieval salterns MNF42673 Monument Medieval Possible medieval salterns MNF562179 Find Spot Early Mesolithic to Medieval MNF502173 Find Spot Post Medieval Post medieval pottery sherds, 80 Nursery Lane MNF502173 Find Spot Post Medieval Possible medieval pottery sherds, 80 Nursery Lane MNF19802 Find Spot Medieval Medieval pottery sherds, undated shells and bone MNF19801 Monument Unknown Possible salterns MNF19801 Find Spot Lower Palaeolithic to Late Palaeolithic find thank and Neolithic film timplements from Ramleh, Nursery Lane MNF19801 Find Spot Lower Palaeolithic to Late Palaeolithic film thandaxe and Neolithic film timplements from Ramleh, Nursery Lane MNF42680 Monument Post Medieval Possible post medieval sea defences/boundary banks MNF24117 Find Spot Roman to Medieval Medieval pottery sherds and slag, south of Lamwonning (west of road) MNF42681 Monument Post Medieval Possible post medieval salterns MNF42682 Monument Medieval Possible medieval salterns MNF42682 Monument Medieval Possible medieval salterns MNF42686 Monument Medieval Possible medieval salterns MNF42686 Monument Medieval Possible medieval salterns MNF42686 Monument Medieval Possible medieval salterns and pits MNF42686 Monument Medieval Possible medieval salterns MNF42687 Monument Medieval Possible medieval salterns MNF42688 Monument Medieval Possible medieval salterns MNF42689 Monument Unknown Undate				
MNF42673 Monument Medieval Possible medieval salterns MNF56219 Find Spot Early Mesolithic to Medieval Multi-period finds MNF56219 Find Spot Post Medieval Post medieval pottery sherds, 80 Nursery Lane MNF42702 Monument Medieval Possible medieval salterns MNF19802 Find Spot Medieval Possible medieval salterns MNF19801 Monument Unknown Possible saltern with medieval and Saxon pottery sherds, MNF19801 Monument Unknown Possible saltern with medieval and Saxon pottery sherds, east side of former railway MNF13831 Find Spot Lower Palaeolithic to Late Saxon Rameh, Nursery Lane MNF42680 Monument Post Medieval Possible post medieval sea defences/boundary banks MNF24117 Find Spot Roman to Medieval Possible post medieval sea defences/boundary banks MNF24117 Find Spot Roman to Medieval Possible post medieval sea defences/boundary banks MNF42681 Monument Post Medieval Possible post medieval ridge and furrow MNF42681 Monument Medieval Possible medieval adject and furrow MNF42682 Monument Medieval Possible medieval saltern and enclosure MNF42686 Monument Post Medieval Possible medieval saltern and enclosure MNF42686 Monument Medieval Possible medieval saltern and enclosure MNF42686 Monument Medieval Possible medieval salterns and pits MNF42686 Monument Medieval Possible medieval salterns and pits MNF42689 Monument Medieval Possible medieval salterns and pits MNF42689 Monument Medieval Possible medieval salterns and pits MNF42689 Monument Medieval Possible medieval salterns MNF42689 Find Spot Medieval Medieval Possible medieval salterns MNF42689 Monument Unknown Undated jetty remains MNF42689 Monument Unknown Undated potty remains MNF42680 Monument Unknown Post medieval quay or jetty MNF45941 Monument Unknown Post medieval aday or jetty MNF45942 Monument Unknown U				·
MNF56219 Find Spot Early Mesolithic to Medieval Multi-period finds MNF50373 Find Spot Post Medieval Post Medieval pottery sherds, 80 Nursery Lane MNF92702 Monument Medieval Possible medieval salterns MNF19802 Find Spot Medieval Medieval Medieval pottery sherds, undated shells and bone MNF19801 Monument Unknown Possible astern with medieval asterns MNF19801 Find Spot Lower Palaeolithic to Late Saxon Detery sherds, east side of former railway MNF13831 Find Spot Lower Palaeolithic to Late Saxon Possible post medieval sea defences/boundary banks MNF24080 Monument Post Medieval Possible post medieval sea defences/boundary banks MNF24117 Find Spot Roman to Medieval Medieval pottery sherds and slag, south of Lamwonning (west of road) MNF42681 Monument Medieval Possible medieval saltern and enclosure MNF42682 Monument Medieval Possible medieval saltern and enclosure MNF42685 Monument Post Medieval Possible medieval saltern and enclosure MNF42686 Monument Post Medieval Possible medieval saltern and enclosure MNF42686 Monument Medieval Possible medieval ironworking site and multi-period pottery sherds MNF42686 Monument Medieval Possible medieval saltern and pits MNF42686 Monument Medieval Possible medieval saltern and pits MNF42686 Monument Medieval Possible medieval saltern and pits MNF42686 Monument Medieval Possible medieval salterns and pits MNF42686 Monument Medieval Possible medieval saltern mound MNF42689 Monument Medieval Possible medieval saltern MNF42689 Monument Unknown Undated pottery sherd MNF45689 Monument Unknown Undated post alignment MNF45680 Monument Unknown Undated post alignment MNF45694 Monument				
MNF50373 Find Spot Medieval Post Medieval Possible medieval salterns MNF18020 Monument Medieval Possible medieval salterns MNF18020 Find Spot Medieval Medieval Medieval Medieval Salterns MNF19801 Monument Unknown Possible saltern with medieval and Saxon pottery sherds, east side of former railway. MNF19801 Find Spot Lower Palaeolithic to Late Saxon Possible saltern with medieval and Saxon pottery sherds, east side of former railway. MNF13831 Find Spot Lower Palaeolithic in Late Saxon Possible saltern with medieval and Saxon pottery sherds, east side of former railway. MNF42680 Monument Post Medieval Possible post medieval sea defences/boundary banks. MNF24117 Find Spot Roman to Medieval Possible post medieval sea defences/boundary banks. MNF24117 Find Spot Roman to Medieval Medieval Possible post medieval salterns MNF42681 Monument Medieval Possible post medieval salterns MNF42682 Monument Medieval Possible medieval salterns MNF42675 Monument Medieval Possible medieval salterns MNF42626 Monument Post Medieval Possible medieval salterns MNF1343 Monument Medieval Possible medieval salterns and enclosure MNF142686 Monument Medieval Possible medieval salterns and pits Possible medieval salterns and pits Monument Medieval Possible medieval salterns and pits Possible medieval salterns and pits Monument Medieval Possible medieval salterns and pits Monument Medieval Possible medieval salterns MNF42686 Monument Medieval Possible medieval salterns MNF42687 Monument Medieval Possible medieval salterns MNF42688 Monument Medieval Possible medieval salterns MNF42689 Monument Medieval Possible medieval salterns MNF42689 Monument Medieval Possible medieval salterns MNF42680 Monument Medieval Possible medieval salterns MNF42680 Monument Unknown Undated jetty remains MNF42680 Monument Unknown Undated jetty remains MNF42680 Monument Unknown Undated post alignment MNF42680 Monument Unknown Undated post alignment MNF42680 Monument Unknown Undated post alignment MNF42680 Monument Unknown Undated bank MNF436942 Monument Unknown Undat				
MNF42702 Monument Medieval Possible medieval salterns MNF19801 Find Spot Medieval Medieval pottery sherds, undated shells and bone MNF19801 Monument Unknown Possible saltern with medieval and Saxon pottery sherds, east side of former railway MNF13831 Find Spot Lower Palaeolithic to Late Palaeolithic find handaxe and Neolithic fiint implements from Ramleh, Nursery Lane MNF42680 Monument Post Medieval Possible post medieval sea defences/boundary banks MNF24117 Find Spot Roman to Medieval Medieval pottery sherds and slag, south of Lamwonning (west of road) MNF42681 Monument Post Medieval Possible post medieval ridge and furrow MNF42682 Monument Medieval Possible medieval salterns MNF42675 Monument Medieval Possible medieval salterns MNF42626 Monument Post Medieval Possible medieval salterns MNF42626 Monument Post Medieval Possible medieval inoworking site and multi-period pottery sherds MNF42686 Monument Medieval Post Medieval prossible medieval inoworking site and multi-period pottery sherds MNF42686 Monument Medieval Post Medieval Possible medieval inoworking site and multi-period pottery sherds MNF42689 Monument Medieval Post Medieval Possible medieval salterns and pits MNF42689 Monument Medieval Post Medieval Possible medieval salterns MNF42689 Monument Medieval Possible medieval salterns MNF42680 Monument Unknown Undated jetty remains MNF42680 Monument Unknown Undated post alignment MNF42680 Monume			1	
MNF19802 Find Spot Medieval Medieval Medieval pottery sherds, undated shells and bone MNF19801 Monument Unknown Possible saltern with medieval and Saxon pottery sherds, east side of former railway shorts. Possible saltern with medieval and Saxon pottery sherds, east side of former railway shorts. Possible saltern with medieval and Saxon pottery sherds, east side of former railway. MNF19831 Find Spot Lower Palaeolithic to Late Palaeolithic flint inplements from Ramileh, Nursery Lane MNF42680 Monument Post Medieval Possible post medieval sad defences/boundary banks MNF24117 Find Spot Roman to Medieval Medieval pottery sherds and slag, south of Lamwonning (west of road) Monument Monument Medieval Possible post medieval ridge and furrow MNF42681 Monument Medieval Possible medieval salterns MNF42675 Monument Medieval Possible medieval saltern and enclosure MNF42676 Monument Medieval Possible medieval saltern and enclosure MNF42682 Monument Medieval Possible medieval ionworking site and multi-period pottery sherds Monument Medieval Possible medieval alaterns and pits MNF42686 Monument Medieval Possible medieval salterns and pits Possible medieval salterns and pits MNF42689 Monument Medieval Possible medieval salterns and pits Possible medieval salterns and pits MNF42689 Monument Medieval Possible medieval salterns MNF42689 Monument Modern Modern Modern in ditch MNF42689 Monument Medieval Possible medieval salterns MNF42689 Monument Medieval Possible medieval salterns MNF42689 Find Spot Medieval Medieval Possible medieval salterns MNF42689 Find Spot Medieval Medieval Possible medieval salterns MNF42689 Monument Unknown Undated jetty remains MNF42680 Monument Unknown Undated jetty remains MNF42680 Monument Unknown Undated pottery sherd World War Two Military style buildings MNF42680 Monument Medieval Possible medieval saltern MNF42680 Monument Unknown Undated pott alignment MNF42670 Monument Unknown Undated pot alignment MNF42670 Monument Unknown Undated pot alignment Unknown Undated pot alignment Unknown Undated pot a				
MNF19801 Monument Unknown Possible saltern with medieval and Saxon pottery sherds, east side of former railway MNF13831 Find Spot Lower Palaeolithic to Late Saxon Palaeolithic filint handaxe and Neolithic filint implements from Ramleh, Nursery Lane MNF42680 Monument Post Medieval Possible post medieval sea defences/boundary banks MNF24117 Find Spot Roman to Medieval Medieval pottery sherds and slag, south of Lamwonning (west of road) MNF42681 Monument Post Medieval Possible post medieval ridge and furrow MNF42682 Monument Medieval Possible medieval salterns MNF42685 Monument Post Medieval Possible medieval saltern and enclosure MNF42686 Monument Post Medieval Possible medieval iromovrking site and multi-period pottery sherds MNF42686 Monument Medieval Possible medieval iromovrking site and multi-period pottery sherds MNF42686 Monument Medieval Possible medieval salterns and pits MNF42686 Monument Medieval Possible medieval salterns and pits MNF42686 Monument Medieval Possible medieval salterns and pits MNF42689 Monument Medieval Possible medieval salterns and pits MNF42689 Monument Medieval Possible medieval salterns and pits MNF42689 Monument Medieval Possible medieval salterns MNF42689 Monument Medieval Possible medieval salterns MNF42689 Monument Medieval Possible medieval salterns MNF42689 Monument Modern Modern Modern ring ditch MNF42689 Monument Medieval Possible medieval saltern MNF42689 Find Spot Medieval Medieval Possible medieval saltern MNF42689 Find Spot Medieval Medieval Possible medieval saltern MNF42689 Find Spot Medieval Possible medieval saltern MNF42670 Monument Medieval Possible medieval salterns MNF42670 Monument Medieval Post medieval quay or jetty MNF42670 Monument Medieval Post medieval quay or jetty MNF42671 Monument Unknown Undated bank MNF42671 Monument Unknown Undated bank MNF42671 Monument Unknown Undated bank				
east side of former railway				
Saxon from Ramleh, Nursery Lane	WINF 1980 I			east side of former railway
MNF42680 Monument Post Medieval Possible post medieval sea defences/boundary banks MNF24117 Find Spot Roman to Medieval Medieval pottery sherds and slag, south of Lamwonning (west of road) MNF42681 Monument Post Medieval Possible post medieval ridge and furrow MNF42682 Monument Medieval Possible medieval salterns MNF42682 Monument Medieval Possible medieval salterns MNF42665 Monument Post Medieval Possible medieval saltern and enclosure MNF42666 Monument Medieval Post medieval sea defence MNF11343 Monument Medieval Possible medieval saltern and pits monument Medieval Possible medieval saltern and pits monument Medieval Possible medieval salterns and pits MNF42666 Monument Medieval Possible medieval salterns and pits monument Medieval Possible medieval salterns and pits MNF42689 Monument Medieval Possible ring ditch, undated curvilinear feature and saltern mound MNF42679 Monument Modern Modern Modern ring ditch Modern Modern ring ditch MNF42683 Monument Medieval Possible medieval salterns MNF42685 Maritime Modern Modern Modern shipwrecks MNF16829 Find Spot Medieval Medieval pottery sherd MNF42656 Monument Unknown Undated jetty remains MNF42630 Monument World War Two Site of World War Two military style buildings MNF42630 Monument Medieval Possible medieval salterns MNF43630 Monument Medieval Post indignment MNF45944 Monument Unknown Undated post alignment MNF45944 Monument Unknown Post medieval quay or jetty MNF42670 Monument Medieval Post indigned alignment MNF45942 Monument Unknown Undated bank MNF45942 Monument Unknown Undated bank MNF45942 Monument Unknown Undated bank MNF45941 Monument Medieval Post indieval salterns	MNF13831	Find Spot		
MNF42681 Monument Post Medieval Possible medieval romay sherds and slag, south of Lamwonning (west of road) MNF42682 Monument Medieval Possible post medieval ridge and furrow MNF42675 Monument Medieval Possible medieval salterns MNF42676 Monument Medieval Possible medieval saltern and enclosure MNF42626 Monument Post Medieval Post medieval saltern and enclosure MNF42626 Monument Medieval Post medieval saltern and enclosure MNF11343 Monument Medieval Post medieval salterns and multi-period pottery sherds MNF42686 Monument Medieval Possible medieval salterns and pits MNF42681 Monument Medieval Possible medieval salterns and pits MNF42689 Monument Medieval Possible medieval salterns and pits MNF42679 Monument Medieval Possible medieval salterns MNF42685 Monument Medieval Possible medieval salterns MNF42685 Monument Medieval Possible medieval salterns MNF42685 Monument Medieval Possible medieval saltern MNF42685 Monument Medieval Possible medieval saltern MNF42685 Monument Medieval Possible medieval saltern MNF42680 Find Spot Medieval Medieval pottery sherd MNF42680 Monument Unknown Undated jetty remains MNF42636 Monument World War Two Site of World War Two military style buildings MNF42670 Monument Unknown Undated post alignment MNF42670 Monument Medieval Post medieval saltern mounds MNF42671 Monument Unknown Undated Dank MNF42671 Monument Medieval Post medieval saltern mounds MNF42671 Monument Unknown Undated Dank MNF42671 Monument Medieval Post medieval saltern mounds MNF42671 Monument Unknown Undated Dank MNF42671 Monument Medieval Post medieval salterns	MNF42680	Monument		
(west of road)	MNF24117			
MNF42682 Monument Medieval Possible medieval salterns MNF42675 Monument Medieval Possible medieval saltern and enclosure MNF42626 Monument Post Medieval Possible medieval saltern and enclosure MNF42626 Monument Post Medieval Possible medieval salterns and multi-period pottery sherds MNF11343 Monument Medieval Possible medieval salterns and pits MNF42686 Monument Medieval Possible medieval salterns and pits MNF16591 Monument Medieval Possible ring ditch, undated curvilinear feature and saltern mound MNF42679 Monument Medieval Possible medieval salterns MNF42685 Monument Modern Modern ing ditch MNF42683 Monument Medieval Possible medieval saltern MNF42655 Maritime Modern Modern shipwrecks MNF16829 Find Spot Medieval Medieval pottery sherd MNF45941 Monument Unknown Undated jetty remains MNF42636 Monument World War Two Site of World War Two military style buildings MNF42672 Monument Medieval Possible medieval salterns MNF45944 Monument Unknown Undated post alignment MNF45943 Monument Post Medieval Probable medieval saltern mounds MNF45944 Monument Unknown Post medieval saltern mounds MNF45942 Monument Post Medieval Prosbable medieval saltern mounds MNF45942 Monument Unknown Undated bank MNF42671 Monument Unknown Undated bank		, -		(west of road)
MNF42675 Monument Medieval Possible medieval saltern and enclosure MNF42626 Monument Post Medieval Possible medieval sea defence MNF11343 Monument Medieval Possible medieval ironworking site and multi-period pottery sherds MNF42686 Monument Medieval Possible medieval salterns and pits MNF42686 Monument Medieval Possible medieval salterns and pits MNF16591 Monument Medieval Possible medieval salterns and pits MNF42679 Monument Medieval Possible medieval salterns MNF42685 Monument Modern Modern ring ditch MNF42683 Monument Medieval Possible medieval saltern MNF42655 Maritime Modern Modern shipwrecks MNF16829 Find Spot Medieval Medieval pottery sherd MNF45941 Monument Unknown Undated jetty remains MNF42636 Monument World War Two Site of World War Two military style buildings MNF42672 Monument Medieval Possible medieval salterns MNF4380 Find Spot Neolithic Neolithic flint axehead MNF45944 Monument Unknown Undated post alignment MNF45944 Monument Unknown Post medieval quay or jetty MNF45943 Monument Post Medieval Post medieval quay or jetty MNF45942 Monument Post Medieval Post medieval quay or jetty MNF45942 Monument Post Medieval Post medieval quay or jetty MNF45942 Monument Unknown Undated bank MNF45941 Monument Post Medieval Post medieval quay or jetty MNF45942 Monument Post Medieval Post be medieval salterns MNF45941 Monument Post Medieval Post medieval quay or jetty MNF45942 Monument Unknown Undated bank MNF45941 Monument Post Medieval Post be medieval saltern mounds MNF45942 Monument Unknown Undated bank MNF45943 Monument Unknown Undated bank MNF45944 Monument Medieval Post be medieval salterns	MNF42681	Monument	Post Medieval	Possible post medieval ridge and furrow
MNF42626 Monument Post Medieval Post medieval sea defence MNF11343 Monument Medieval Possible medieval ironworking site and multi-period pottery sherds MNF42686 Monument Medieval Possible medieval salterns and pits MNF16591 Monument Medieval Possible ring ditch, undated curvilinear feature and saltern mound MNF42679 Monument Medieval Possible medieval salterns MNF42685 Monument Modern Modern ring ditch MNF42683 Monument Medieval Possible medieval saltern MNF42655 Maritime Modern Modern shipwrecks MNF16829 Find Spot Medieval Medieval Medieval pottery sherd MNF42636 Monument Unknown Undated jetty remains MNF42636 Monument World War Two Site of World War Two military style buildings MNF42672 Monument Medieval Possible medieval salterns MNF4380 Find Spot Neolithic Neolithic Ilint axehead MNF4563 Monument Unknown Undated post alignment MNF45944 Monument Unknown Post medieval quay or jetty MNF45943 Monument Post Medieval Poss ble medieval saltern mounds MNF45943 Monument Post Medieval Post medieval quay or jetty MNF45942 Monument Post Medieval Post medieval quay or jetty MNF45943 Monument Duknown Undated bank MNF45944 Monument Post Medieval Post medieval saltern mounds MNF45945 Monument Duknown Undated bank MNF45946 Monument Post Medieval Post medieval salterns	MNF42682	Monument	Medieval	Possible medieval salterns
MNF11343 Monument Medieval Possible medieval ironworking site and multi-period pottery sherds MNF42686 Monument Medieval Possible medieval salterns and pits MNF16591 Monument Medieval to Post Medieval Possible ring ditch, undated curvilinear feature and saltern mound MNF42679 Monument Medieval Possible medieval salterns MNF42685 Monument Modern Modern ring ditch MNF42683 Monument Medieval Possible medieval saltern MNF42655 Maritime Modern Modern shipwrecks MNF16829 Find Spot Medieval Medieval pottery sherd MNF45941 Monument Unknown Undated jetty remains MNF42636 Monument World War Two Site of World War Two military style buildings MNF42672 Monument Medieval Possible medieval salterns MNF3280 Find Spot Neolithic Neolithic flint axehead MNF45944 Monument Unknown Undated jour aignment MNF45944 Monument Unknown Undated jour aignment MNF45944 Monument Unknown Undated jour aignment MNF45944 Monument Unknown Post medieval galtern mounds MNF45943 Monument Post Medieval Post medieval saltern mounds MNF45942 Monument Post Medieval Post medieval guay or jetty MNF45942 Monument Unknown Undated bank MNF45942 Monument Unknown Undated bank MNF45941 Monument Unknown Undated bank MNF45942 Monument Unknown Undated bank MNF45941 Monument Unknown Undated bank MNF45942 Monument Unknown Undated bank	MNF42675	Monument	Medieval	Possible medieval saltern and enclosure
MNF42686 Monument Medieval Possible medieval salterns and pits MNF16591 Monument Medieval to Post Medieval Possible ring ditch, undated curvilinear feature and saltern mound MNF42679 Monument Medieval Possible medieval salterns MNF42685 Monument Medieval Possible medieval saltern MNF42683 Monument Medieval Possible medieval saltern MNF42655 Maritime Modern Modern shipwrecks MNF16829 Find Spot Medieval Medieval pottery sherd MNF45941 Monument Unknown Undated jetty remains MNF42636 Monument World War Two Site of World War Two military style buildings MNF42672 Monument Medieval Possible medieval salterns MNF42683 Monument Medieval Possible medieval salterns MNF42663 Monument Medieval Possible medieval salterns MNF45944 Monument Unknown Undated post alignment MNF45944 Monument Unknown Undated post alignment MNF45944 Monument Unknown Post medieval galay or jetty MNF45943 Monument Post Medieval Probable medieval saltern mounds MNF45942 Monument Unknown Undated bank MNF45942 Monument Post Medieval Probable medieval saltern mounds MNF45942 Monument Unknown Undated bank MNF45942 Monument Unknown Undated bank MNF45941 Monument Unknown Undated bank MNF45942 Monument Unknown Undated bank MNF45941 Monument Unknown Undated bank MNF45942 Monument Unknown Undated bank MNF45942 Monument Unknown Undated bank	MNF42626	Monument	Post Medieval	
MNF42686 Monument Medieval Possible medieval salterns and pits MNF16591 Monument Medieval to Post Medieval Possible ring ditch, undated curvilinear feature and saltern mound MNF42679 Monument Medieval Possible medieval salterns MNF42685 Monument Modern Modern ring ditch MNF42683 Monument Medieval Possible medieval saltern MNF42655 Maritime Modern Modern shipwrecks MNF16829 Find Spot Medieval Medieval pottery sherd MNF45941 Monument Unknown Undated jetty remains MNF42636 Monument World War Two Site of World War Two military style buildings MNF42672 Monument Medieval Possible medieval salterns MNF42673 Monument Medieval Possible medieval salterns MNF45663 Monument Unknown Undated post alignment MNF45944 Monument Unknown Post medieval quay or jetty MNF42670 Monument Medieval Probable medieval saltern mounds MNF45943 Monument Post Medieval Post medieval quay or jetty MNF45942 Monument Unknown Undated bank MNF45942 Monument Unknown Undated bank MNF45941 Monument Unknown Undated bank MNF45942 Monument Unknown Undated bank MNF45943 Monument Unknown Undated bank MNF45944 Monument Unknown Undated bank MNF45945 Monument Unknown Undated bank MNF45946 Monument Unknown Undated bank MNF45947 Monument Medieval Possible medieval salterns	MNF11343	Monument	Medieval	
MNF16591 Monument Medieval to Post Medieval Possible ring ditch, undated curvilinear feature and saltern mound MNF42679 Monument Medieval Possible medieval salterns MNF42685 Monument Modern Modern ring ditch MNF42683 Monument Medieval Possible medieval saltern MNF42655 Maritime Modern Modern shipwrecks MNF16829 Find Spot Medieval Medieval pottery sherd MNF45941 Monument Unknown Undated jetty remains MNF42636 Monument World War Two Site of World War Two military style buildings MNF42672 Monument Medieval Possible medieval salterns MNF42630 Find Spot Neolithic Neolithic flint axehead MNF4663 Monument Unknown Undated post alignment MNF45944 Monument Unknown Post medieval quay or jetty MNF42670 Monument Medieval Probable medieval saltern mounds MNF45943 Monument Post Medieval Post medieval quay or jetty MNF45942 Monument Unknown Undated bank MNF45942 Monument Unknown Undated bank MNF45941 Monument Unknown Undated bank MNF45942 Monument Unknown Undated bank MNF45941 Monument Unknown Undated bank MNF45942 Monument Unknown Undated bank MNF45943 Monument Unknown Undated bank MNF45944 Monument Unknown Undated bank MNF45945 Monument Unknown Undated bank	MNF42686	Monument	Medieval	
MNF42679MonumentMedievalPossible medieval salternsMNF42685MonumentModernModern ring ditchMNF42683MonumentMedievalPossible medieval salternMNF42655MaritimeModernModern shipwrecksMNF16829Find SpotMedievalMedieval pottery sherdMNF45941MonumentUnknownUndated jetty remainsMNF42636MonumentWorld War TwoSite of World War Two military style buildingsMNF42672MonumentMedievalPossible medieval salternsMNF3280Find SpotNeolithicNeolithic flint axeheadMNF46563MonumentUnknownUndated post alignmentMNF45944MonumentUnknownPost medieval quay or jettyMNF45943MonumentMedievalProbable medieval saltern moundsMNF45942MonumentUnknownUndated bankMNF45941MonumentUnknownUndated bankMNF45942MonumentUnknownUndated bankMNF45941MonumentUnknownUndated bankMNF45942MonumentUnknownUndated bankMNF45943MonumentUnknownUndated bankMNF45941MonumentUnknownUndated bank				·
MNF42685 Monument Modern Modern ring ditch MNF42683 Monument Medieval Possible medieval saltern MNF42655 Maritime Modern Modern shipwrecks MNF16829 Find Spot Medieval Medieval pottery sherd MNF45941 Monument Unknown Undated jetty remains MNF42636 Monument World War Two Site of World War Two military style buildings MNF42672 Monument Medieval Possible medieval salterns MNF3280 Find Spot Neolithic Neolithic flint axehead MNF4563 Monument Unknown Undated post alignment MNF45944 Monument Unknown Post medieval quay or jetty MNF42670 Monument Medieval Probable medieval saltern mounds MNF45943 Monument Post Medieval Probable medieval saltern mounds MNF45942 Monument Post Medieval Post medieval quay or jetty MNF45942 Monument Unknown Undated bank MNF45671 Monument Medieval Possible medieval salterns				<u> </u>
MNF42683 Monument Medieval Possible medieval saltern MNF42655 Maritime Modern Modern shipwrecks MNF16829 Find Spot Medieval Medieval pottery sherd MNF45941 Monument Unknown Undated jetty remains MNF42636 Monument World War Two Site of World War Two military style buildings MNF42672 Monument Medieval Possible medieval salterns MNF3280 Find Spot Neolithic Neolithic flint axehead MNF46563 Monument Unknown Undated post alignment MNF45944 Monument Unknown Post medieval quay or jetty MNF42670 Monument Medieval Probable medieval saltern mounds MNF45943 Monument Post Medieval Post medieval quay or jetty MNF45942 Monument Unknown Undated bank MNF45941 Monument Unknown Undated bank MNF45942 Monument Unknown Undated bank MNF45941 Monument Medieval Possible medieval salterns	MNF42679	Monument	Medieval	Possible medieval salterns
MNF42655 Maritime Modern Medieval Medieval pottery sherd MNF16829 Find Spot Medieval Medieval pottery sherd MNF45941 Monument Unknown Undated jetty remains MNF42636 Monument World War Two Site of World War Two military style buildings MNF42672 Monument Medieval Possible medieval salterns MNF3280 Find Spot Neolithic Neolithic flint axehead MNF4563 Monument Unknown Undated post alignment MNF45944 Monument Unknown Post medieval quay or jetty MNF42670 Monument Medieval Probable medieval saltern mounds MNF45943 Monument Post Medieval Post medieval quay or jetty MNF45942 Monument Unknown Undated bank MNF45941 Monument Post Medieval Possible medieval salterns	MNF42685	Monument	Modern	Modern ring ditch
MNF16829 Find Spot Medieval Medieval pottery sherd MNF45941 Monument Unknown Undated jetty remains MNF42636 Monument World War Two Site of World War Two military style buildings MNF42672 Monument Medieval Possible medieval salterns MNF3280 Find Spot Neolithic Neolithic flint axehead MNF46563 Monument Unknown Undated post alignment MNF45944 Monument Unknown Post medieval quay or jetty MNF42670 Monument Medieval Probable medieval saltern mounds MNF45943 Monument Post Medieval Post medieval quay or jetty MNF45942 Monument Unknown Undated bank MNF42671 Monument Medieval Possible medieval salterns	MNF42683	Monument	Medieval	Possible medieval saltern
MNF45941 Monument Unknown Undated jetty remains MNF42636 Monument World War Two Site of World War Two military style buildings MNF42672 Monument Medieval Possible medieval salterns MNF3280 Find Spot Neolithic Neolithic flint axehead MNF46563 Monument Unknown Undated post alignment MNF45944 Monument Unknown Post medieval quay or jetty MNF42670 Monument Medieval Probable medieval saltern mounds MNF45943 Monument Post Medieval Post medieval quay or jetty MNF45942 Monument Unknown Undated bank MNF42671 Monument Medieval Possible medieval salterns	MNF42655	Maritime	Modern	Modern shipwrecks
MNF42636 Monument World War Two Site of World War Two military style buildings MNF42672 Monument Medieval Possible medieval salterns MNF3280 Find Spot Neolithic Neolithic flint axehead MNF46563 Monument Unknown Undated post alignment MNF45944 Monument Unknown Post medieval quay or jetty MNF42670 Monument Medieval Probable medieval saltern mounds MNF45943 Monument Post Medieval Post medieval quay or jetty MNF45942 Monument Unknown Undated bank MNF42671 Monument Medieval Possible medieval salterns	MNF16829	Find Spot	Medieval	Medieval pottery sherd
MNF42672 Monument Medieval Possible medieval salterns MNF3280 Find Spot Neolithic Neolithic flint axehead MNF46563 Monument Unknown Undated post alignment MNF45944 Monument Unknown Post medieval quay or jetty MNF42670 Monument Medieval Probable medieval saltern mounds MNF45943 Monument Post Medieval Post medieval quay or jetty MNF45942 Monument Unknown Undated bank MNF42671 Monument Medieval Possible medieval salterns	MNF45941	Monument	Unknown	Undated jetty remains
MNF3280 Find Spot Neolithic Neolithic flint axehead MNF46563 Monument Unknown Undated post alignment MNF45944 Monument Unknown Post medieval quay or jetty MNF42670 Monument Medieval Probable medieval saltern mounds MNF45943 Monument Post Medieval Post medieval quay or jetty MNF45942 Monument Unknown Undated bank MNF42671 Monument Medieval Possible medieval salterns	MNF42636	Monument	World War Two	Site of World War Two military style buildings
MNF4563 Monument Unknown Undated post alignment MNF45944 Monument Unknown Post medieval quay or jetty MNF42670 Monument Medieval Probable medieval saltern mounds MNF45943 Monument Post Medieval Post medieval quay or jetty MNF45942 Monument Unknown Undated bank MNF42671 Monument Medieval Possible medieval salterns	MNF42672			
MNF45944 Monument Unknown Post medieval quay or jetty MNF42670 Monument Medieval Probable medieval saltern mounds MNF45943 Monument Post Medieval Post medieval quay or jetty MNF45942 Monument Unknown Undated bank MNF42671 Monument Medieval Possible medieval salterns	MNF3280	Find Spot	Neolithic	Neolithic flint axehead
MNF42670 Monument Medieval Probable medieval saltern mounds MNF45943 Monument Post Medieval Post medieval quay or jetty MNF45942 Monument Unknown Undated bank MNF42671 Monument Medieval Possible medieval salterns		Monument	Unknown	Undated post alignment
MNF45943 Monument Post Medieval Post medieval quay or jetty MNF45942 Monument Unknown Undated bank MNF42671 Monument Medieval Possible medieval salterns	MNF45944		Unknown	
MNF45942 Monument Unknown Undated bank MNF42671 Monument Medieval Possible medieval salterns	MNF42670	Monument	Medieval	Probable medieval saltern mounds
MNF42671 Monument Medieval Possible medieval salterns	MNF45943	Monument		
	MNF45942			
MNF24222 Monument Post Medieval Route of North Wootton Mineral Railway	MNF42671			
	MNF24222	Monument	Post Medieval	Route of North Wootton Mineral Railway

Reference	Type/Designation	Period	Description
MNF24222	Monument	Post Medieval	Route of North Wootton Mineral Railway
MNF42701	Monument	Medieval	Possible medieval salterns and undated bank/road
MNF45940	Monument	Unknown	Undated salt working mounds
MNF19578	Monument	Post Medieval	Possible post medieval retting pit
MNF45963	Monument	Unknown	Undated sea/flood defences
MNF14428	Find Spot	Palaeolithic	Palaeolithic flint handaxe
MNF25792	Monument	World War Two	World War Two 'Kings Lynn' coastal defence battery and
			rare battery observation post
MNF13351	Monument	Unknown	Possible medieval iron working site
MNF42625	Monument	Post Medieval to Modern	Earthwork of post medieval sea defence bank
MNF42669	Monument	Medieval	Probable medieval saltern mounds
MNF25143	Monument	Medieval to Post Medieval	Earthworks of probable post medieval ridge and furrow
			features
MNF24262	Find Spot	Roman	Undated slag scatter
MNF42628	Monument	Post Medieval	Earthwork of probable post medieval linear road
MNF42666	Monument	Post Medieval	Probable post medieval ridge and furrow features
MNF25338/222153	Listed Building Grade II	Post Medieval	The Priory or Church Farm House
MNF18182	Find Spot	Medieval to Post Medieval	Medieval and post medieval metal finds
MNF42617	Building	Post Medieval	Site of 19th century mission church
MNF25337/222152	Listed Building Grade II	Post Medieval	Church Cottage/Priory Cottage
MNF46878	Find Spot	Roman to Post Medieval	Post medieval pottery at Wyndham House
MNF22803	Monument	World War Two	World War Two type 22 pillbox
MNF24120	Monument	Roman	Roman metal working site
MNF3294/222151	Listed Building Grade II	Medieval to Modern	All Saints' Church, North Wootton
MNF29076	Find Spot	Roman	Possibly Roman clay find
MNF41132	Monument	Post Medieval	Site of post medieval sea defences and breakwater
MNF24260	Monument	Roman	Undated mound north of Roman iron-working site (NHER
			24120)
MNF42627	Monument	Modern	Earthworks of possible undated saltern mounds and pits
MNF3290	Monument	Medieval	Site of medieval stone cross
MNF42667	Monument	Medieval	Probable medieval saltern mounds
MNF22802	Monument	World War Two	World War Two type 22 pillbox
MNF42668	Monument	Medieval	Probable medieval saltern mounds
MNF30826	Find Spot	Medieval	Medieval pottery finds
MNF16828	Find Spot	Medieval	Medieval metal find
MNF42678	Monument	Post Medieval	Post medieval sea defence bank
MNF41137	Monument	World War Two	World War Two anti-tank ditch
MNF24974	Monument	Bronze Age	Possible Bronze Age ring ditch and Roman or Saxon
			field system
21332	Scheduled Monument		Bowl barrow and adjacent section of boundary bank and ditch 700m south of Mill House
21329	Scheduled Monument		Castle Rising Castle and 11th Century Church
21330	Scheduled Monument		Motte Castle in Keeper's Wood 670m east of Castle
			Rising Castle
21331	Scheduled Monument		Bowl barrow and associated mound in Old Fen, 450m
21333	Scheduled Monument		south east of Mill House Standing Cross on the Green, 70m west of St
21333	Scheduled Mohament		Lawrence's Church
MNF42677	Monument	Medieval to Post Medieval	Probable medieval saltern mounds and post medieval
			linear features
MNF31243	Find Spot	Medieval	Medieval pottery finds
MNF40299	Find Spot	Early Bronze Age to Medieval	Multi-period metal finds
MUE 40504		D . M . E . L . M . L	N. H. W. II. B. L.
MNF48561	Monument	Post Medieval to Modern	North Wootton Bridge, Marsh Road
MNF41127	Monument	Post Medieval	Probably post medieval sea defence bank
MNF42676	Monument	Medieval	Probable medieval saltern mounds
MNF3291	Find Spot	Medieval	Medieval pottery find
MNF11344	Find Spot	Palaeolithic	Palaeolithic flint find
MNF42594	Monument	Post Medieval	Cropmark and earthwork of probable post medieval sea
MNE41126	Manumant	World War Two	defence bank
MNF41136	Monument		Site of World War Two anti-aircraft obstruction ditches
MNF41124	Monument	Medieval	Medieval saltern mound
MNF41125	Monument	Medieval	Medieval saltern mound
MNF2195	Monument	Medieval	Undated mound on Marsh Common

Reference	Type/Designation	Period	Description
MNF41123	Monument	Medieval	Medieval saltern mound
MNF41075	Monument	Medieval	Medieval ridge and furrow marks
	Conservation Area		Castle Rising Conservation Area
222184	Listed Building Grade I		Castle and 11th Century Church
222126	Listed Building Grade II		Telephone Kiosk
222122	Listed Building Grade II		Lamp post
222123	Listed Building Grade II		Lamp post
222121	Listed Building Grade I		Church of St Lawrence
222120	Listed Building Grade II		Barns
222129	Listed Building Grade II		20 and 21 Low Road
222125	Listed Building Grade I		Trinitiy Hospital
222127	Listed Building Grade II*		Market Cross
222119	Listed Building Grade II		Castle Farmhouse
222124 MNF42651	Listed Building Grade II Monument	Post Medieval	The Old Rectory
			Undated enclosure and post medieval ridge and furrow features
MNF42595	Monument	Modern	Earthwork of modern ring ditch with internal linear features
MNF41122	Monument	Medieval	Medieval saltern mound
MNF42598	Monument	World War Two	Site of World War Two bombing range marker and
			building
MNF41121	Monument		Medieval saltern mound
MNF42597	Monument	Unknown	Earthwork of probable late post medieval or modern
MALEOGOGO	First O	Ford Day on Assault Madis at	linear feature
MNF38829	Find Spot	Early Bronze Age to Medieval	·
MNF32374	Monument	World War Two	World War Two type 23b pillbox
MNF41120	Monument	Medieval	Medieval saltern mound
MNF41116	Monument	Medieval	Medieval saltern mound
MNF41119	Monument	Medieval	Medieval saltern mound
MNF41117	Monument		Medieval saltern mound
MNF41118	Monument	Medieval	Medieval saltern mound
MNF41115	Monument		Medieval saltern mound
MNF23220	Monument	Two	Site of World War Two decoy
MNF41128	Monument	Medieval to Post Medieval	Medieval or post medieval sea defence bank
30611/221154	Scheduled Monument/Listed Building		St Felix's Church in Babingley
	Grade I		
30610	Scheduled Monument		Medieval settlement of Babingley
21383	Scheduled Monument		Butler's Cross
MNF41114	Monument	Unknown	Undated possible sea defence
MNF42650	Monument	Medieval	Probable medieval saltern mounds
MNF41113	Monument	Medieval	Medieval saltern mound
MNF18555	Monument	Early Bronze Age to Post Medieval	Undated earthworks
MNF42649	Monument	Medieval	Probable medieval saltern mounds
MNF41110	Monument	Medieval	Medieval saltern mound
MNF41112	Monument	Medieval	Medieval saltern mound
MNF42648	Monument	Medieval	Probable medieval saltern mound
MNF41097	Monument	Medieval	Medieval saltern mound
MNF41073	Monument	Unknown	Undated circular enclosure
MNF41096	Monument	Medieval	Medieval saltern mound
MNF41111	Monument	Medieval	Medieval saltern mound
MNF41084	Monument	Medieval to Post Medieval	Medieval or post medieval sea bank
MNF41094	Monument	Medieval	Medieval saltern mound
MNF41095	Monument		Medieval saltern mound
MNF41080	Monument		Medieval or post medieval sea bank
MNF2197	Monument	Post Medieval	Site of post medieval windpump
MNF41083	Monument	Medieval	Possible medieval saltern mound
MNF41074	Monument	Unknown	Undated mound
MNF41093	Monument	Medieval	Medieval saltern mound
MNF41091	Monument	Medieval	Medieval saltern mound

Reference	Type/Designation	Period	Description
MNF42642	Monument	Post Medieval	Possible medieval sea defence or boundary bank
MNF41082	Monument	Medieval	Possible medieval saltern mound
MNF41079	Monument	Medieval to Post Medieval	Medieval or post medieva sea bank
MNF41078	Monument	Saxon to Medieval	Possible Saxon or medieval saltern mound
MNF42596	Monument	World War Two	Site of World War Two pillbox or strongpoint
MNF41129	Monument	Medieval	Possible medieval sea defence or boundary bank
MNF41092	Monument	Medieval	Medieval saltern mound
MNF41081	Monument	Medieval	Possible medieval saltern mound
MNF41088	Monument	Medieval	Medieval saltern mound and pond
MNF41090	Monument	Medieval	Medieval saltern mound
MNF41087	Monument	Medieval	Medieval saltern mound
	Monument	Post Medieval to Modern	Site of post medieval/modern rifle range
MNF41089	Monument	Medieval	Medieval saltern mound
MNF42640	Monument	World War Two	Site of World War Two structure
	Monument	World War Two	Site of World War Two structure
MNF41085	Monument	Medieval	Possible medieval saltern mound
MNF41086	Monument	Medieval	Medieval saltern mound
MNF41130 MNF41126	Monument Monument	Post Medieval Medieval to Post Medieval	Site of post medieval windmill Possible post medieval sea defence bank
MNF41126 MNF41064	Monument	Medieval to Post Medieval	Medieval or post medieval sea defence bank
MNF42638	Monument	World War Two	Site of World War Two structure
MNF18666	Maritime	Modern	Modern ship wreck used as target practice
MNF42652	Monument	Unknown	Undated mound
MNF42599	Maritime	Modern	Modern wreck used for traget practice
MNF42637	Monument	World War Two	Site of World War Two structure
MNF41059	Monument	Medieval to Post Medieval	Probable medieval salterns and undated bank or
WIN 41039	Monament	iviedieval to 1 ost Medieval	causeway
MNF42643	Monument	Medieval	Possible medieval salterns
MNF41076	Monument	World War Two	World War Two bombing or artillery range
MNF41060	Monument	Post Medieval	Possible post medieval breakwaters or sea defences
MNF38248	Maritime	World War Two	Wreck of tank landing craft, Breast Sand
MNF41062	Monument	Unknown	Undated sea bank or causeway
MNF41135	Monument	World War Two	Site of World War Two searchlight battery
MNF41058	Monument	Medieval	Probable medieval saltern
MNF42641	Monument	Medieval	Medieval saltern mound
MNF41063	Monument	Medieval to Post Medieval	Medieval or post medieval sea defences
MNF42646	Monument	Medieval	Probable medieval salterns
MNF41057	Monument	Medieval	Probable medieval saltern
MNF42644	Monument	Post Medieval to Modern	Undated pits
MNF41056	Monument	Medieval	Probabe medieval saltern
MNF41061	Monument	Unknown	Undated linear feature
MNF41041	Monument	Post Medieval	Post medieval ridge and furrow marks
MNF42645	Monument	Unknown	Undated linear features
MNF3260	Find Spot	Lower Palaeolithic to	Multi-period finds
MNF41077	Monument	Medieval World War Two	Site of World War Two bombing range indicator arrow
MNF41077 MNF41055	Monument	Medieval	Probable medieval saltern
MNF41054	Monument	Medieval	Probable medieval saltern Probable medieval saltern
MNF41043	Monument	Medieval to Post Medieval	Medieval or post medieval sea defence bank
MNF41043	Monument	Post Medieval	Site of post medieval sea defences and breakwater
MNF41154	Monument	Medieval	Probable medieval saltern
MNF41051	Monument	Medieval	Probable medieval saltern
MNF41042	Monument	Medieval to Post Medieval	Medieval or post medieval sea defence bank
MNF41052	Monument	Medieval	Probable medieval saltern
MNF45964	Monument	Unknown	Undated possible duck decoy
MNF41053	Monument	Medieval	Probable medieval saltern
MNF31022	Monument	Medieval	Undated earthwork banks and field boundaries and
			possible medieval ridge and furrow marks
MNF41047	Monument	Medieval	Probable medieval saltern
MNF41046	Monument	Medieval	Probable medieval saltern
MNF41049	Monument	Medieval	Probable medieval salterns
MNF3277/222158	Listed Building Grade II*	Medieval to Post Medieval	St Peter's Church, Wolferton
222159	Listed Building Grade II		Lamp post

Reference	Type/Designation	Period	Description
222166	Listed Building Grade II*		Station downside
222170	Listed Building Grade II		Station Lamp post
222172	Listed Building Grade II		Station piers, gates and railings at Clock House
222169	Listed Building Grade II		Station Lamp post
222175	Listed Building Grade II		Station Lamp post
222167	Listed Building Grade II*		Station piers, gates and railings to downside
222171	Listed Building Grade II		Station Clock House
222174	Listed Building Grade II		Station piers, gates and railings to the original
222173	Listed Building Grade II		Station the Original
222178	Listed Building Grade II		Station Lamp post
222160	Listed Building Grade II		Lychgate and Churchyard Walls
222176	Listed Building Grade II		Station Lamp post
222165	Listed Building Grade II*		Station Signal box
222161	Listed Building Grade II		Station piers, gates and railings to the Horse Dock
222163	Listed Building Grade II		Station gate pier and lantern
222177	Listed Building Grade II		Station Lamp post
222164	Listed Building Grade II		Station gate pier and lantern
222162	Listed Building Grade II		Station House
222168	Listed Building Grade II*		Station Goods Office
MNF41044	Monument	Medieval	Probable medieval saltern
MNF3259	Monument	Medieval	Wolferton deserted medieval settlement
MNF41048	Monument	Medieval	Probable medieval saltern
MNF16816	Find Spot	Post Medieval	Post medieval pottery find
MNF42647	Monument	Modern	Modern extraction pits
MNF33600	Monument	Post Medieval	Post medieval gravel extraction pits
MNF56910	Building	Post Medieval	Royal Coal Store, Wolferton
MNF31021	Monument	Medieval	Possible medieval tofts
MNF2196 MNF33711	Find Spot	Roman Post Medieval	Roman metal find
MNF33711 MNF3265	Building Monument	Unknown	Wolferton Royal Stud Site of undated saltworking mound
MNF29540	Find Spot	Roman	Roman pottery find
MNF33601	Monument	Unknown	Undated ponds or quarries
MNF42975	Monument	Unknown	Post medieval sea defence bank
MNF3263	Monument	Undated	Undated salt works
MNF42971	Monument	Roman to Medieval	Roman or medieval saltern mounds
101111111111111111111111111111111111111	Historic Park and Garden	Post Medieval	Sandringham, Grade II* Registered Park and Garden
			John Strain, Grado II 110 groto 10 a 11
MNF42991	Monument	Post Medieval	Probable 19th century sea defence bank
MNF42976	Monument	Post Medieval	Earthworks and cropmarks of possible post medieval salt
			production site
MNF1576	Monument	Late Iron Age to Medieval	Complex cropmark site including medieval moated
			manor of Gelham Hall
30617	Scheduled Monument		Moated site and associated earthworks 200m south
			west of St Nicholas' Church
NF271	Scheduled Monument		Tithe barn near church
MNF24507	Find Spot	Late Saxon to Medieval	Late Saxon cheek piece and medieval buckle
221388	Listed Building Grade II		Cross base
221392	Listed Building Grade II		Dersingham Hall
221389	Listed Building Grade II		West Hall Manor Cottages
221387	Listed Building Grade I		Church of St Nicholas
221391	Listed Building Grade II Listed Building Grade II		Garden Wall of Dersingham Hall Tithe Barn
221390		Hakaoua	Undated hide
MNF45969 MNF1563	Monument Monument	Unknown Roman	Roman saltern site and pottery finds
MNF1562	Monument	Roman	Roman saltern site and pottery finds Roman saltern site and pottery finds
MNF43022	Monument	Post Medieval	Possible 19th century sea defence bank
MNF45966	Monument	Post Medieval to Modern	Probable modern wildfowlers' hut
MNF45970	Monument	Unknown	Undated quarry or salt works
MNF43025	Monument	World War Two	Two possible World War Two buildings
MNF42996	Monument	Unknown	Undated ditch or enclosure
222157	Listed Building Grade II*		Church of St Peter and St Paul
MNF16296	Monument	Bronze Age	Undated enclosure
MNF42978	Monument	Post Medieval	Possible ridge and furrow or water meadow earthworks
L	I	. 551 1110010401	. 555.515 Hago and larrow of water incadew cartilworks

Reference	Type/Designation	Period	Description
MNF43017	Monument	Post Medieval to Modern	Undated parallel linear banks
MNF40437	Monument	World War Two	Undated circular ditch and mound
222155	Listed Building Grade II*		Church of St Mary Magdelene
222156	Listed Building Grade II		War Memorial
MNF45967	Monument	Unknown	Thirteen irregular undated mounds, possible evidence of quarrying
MNF43024	Monument	Post Medieval to Modern	Undated sea defences
MNF16499	Monument	Roman	Probable Roman salt production site
MNF1567	Find Spot	World War Two	Multi-period finds and World War Two pillbox
MNF43021	Monument	Post Medieval to Modern	Undated sea defence banks
MNF8377	Monument	Post Medieval to World War Two	Post medieval windmill and World War Two pillbox
MNF39737	Monument	Unknown	Possible ridge and furrow or water meadow earthworks
MNF43026	Monument	World War Two	Two possible World War Two buildings
MNF43011	Monument	Unknown	Undated rectangular mound
MNF43010	Monument	Post Medieval	Probable post medieval bank
MNF39736	Monument	Post Medieval	Possible water meadow
MNF43020	Monument	Post Medieval to Modern	Undated sea defence banks
MNF42994	Monument	Post Medieval	Probable 17th or 18th century sea defence bank
MNF42972	Monument	Post Medieval	Cropmarks of undated saltern mounds or post medieval sea bank
MNF43014	Monument	Post Medieval	Post medieval sea defence banks
MNF28166	Monument	Post Medieval	Post medieval duck decoy
MNF43015	Monument	World War Two	Site of World War Two minefield
MNF43023	Monument	Post Medieval to Modern	Post medieval to modern jetty
MNF42995	Monument	Medieval to Post Medieval	Probable 19th century sea defence bank
MNF43009	Monument	Unknown	Post medieval sea defence bank
MNF43027	Maritime	Unknown	Site of possible shipwreck debris
MNF42988	Monument	Roman	Probable Roman saltern mound
MNF25752 MNF42990	Monument	Unknown	Undated linear ditches recorded on Snettisham bypass
MNF43008	Monument	World War Two Unknown	Site of World War Two emplacements and buildings
	Monument		Earthworks of banks, mound and irregular embanked feature
MNF43019	Monument	Post Medieval to Modern	Undated sea defence banks
MNF11829	Monument	Early Iron Age to Post Medieval	Multi-period finds from probable Roman field systems
MNF42977	Monument	Roman	Probable Roman field system and droveways
	Monument	Early Iron Age to Roman	Probable Roman and post Roman field systems and droveways
MNF43005	Monument	Late Iron Age to Roman	Probable Late Iron Age and early Roman field system
MNF20199	Monument	Roman to Post Medieval	Roman and medieval finds from a probable Late Iron Age to early Roman field system
MNF42989	Monument	Early Bronze Age to Roman	Extensive Late Iron Age to Roman settlement
30618	Scheduled Monument		Moated site and associated earthworks at Shernborne Hall
MNF1554	Find Spot	Lower Palaeolithic to Post Medieval	Roman finds from site of Late Iron Age to Roman settlement
MNF30304	Monument	Roman	Cropmark of possible Roman enclosures and linear features
MNF1553	Find Spot	Roman	Roman finds
MNF16500	Monument	Bronze Age	Cropmark of a possible medieval saltern mound
MNF42878	Find Spot	Roman to Medieval	Roman objects, Roman to medieval pottery sherds
MNF1560	Find Spot	Roman to Medieval	Roman coin and medieval candle holder
MNF40425	Find Spot	Roman	Roman cosmetic mortar
MNF43007	Monument	Unknown	Probable Roman field system and enclosures
MNF1558	Find Spot	Lower Palaeolithic to Post Medieval	Multi-period finds from Late Iron Age to Roman settlement, Ingoldishthorpe
221218	Listed Building Grade II		Watertower
MNF24506	Find Spot	Medieval	Medieval cauldron
MNF13757	Monument	Modern	Site of Etna Stone and Shingle Works Tramway
MNF42987	Monument	Roman	Probable Roman saltern mounds
MNF1557	Find Spot	Early Iron Age to Medieval	Roman finds from Late Iron Age to Roman settlement, Ingoldisthorpe
MNF42998	Monument	Post Medieval to Modern	Post medieval sea defence bank

Reference	Type/Designation	Period	Description
MNF1555	Monument	Early Neolithic to Post	Excavated Roman site within Late Iron Age to Roman
		Medieval	settlement, Snettisham
MNF20200	Find Spot	Early Iron Age to Medieval	Multi-period finds from Snettisham bypass
MNF24055	Find Spot	Roman to Post Medieval	Roman, medieval and post medieval finds
MNF1524	Find Spot	Roman	Roman coin of emperor Hadrian
MNF21847	Monument	Medieval	THIS SITE IS NOW RECORDED UNDER NHER 26626
MNF45923	Find Spot	Early Iron Age to Roman	Iron Age and Roman coins
MNF12681	Monument	Post Medieval	Ingoldisthorpe Old Hall
221401 221406	Listed Building Grade II		Garden Wall attached to Old Hall Farmhouse
221406	Listed Building Grade II Listed Building Grade II		The Old Rectory Garden Wall to east of Old Hall Farmhouse
221399	Listed Building Grade II		Ingoldisthorpe Hall Entrance Gate
221398	Listed Building Grade II		Stable Block in Ingoldisthorpe Hall
221402	Listed Building Grade II		Garden Wall to south of Old Hall Farmhouse
221405	Listed Building Grade II		Barn nr Ingoldisthorpe Hall
221397	Listed Building Grade II*		Ingoldisthorpe Hall
221395	Listed Building Grade II*		Church of All Saints and St Michael
221396	Listed Building Grade II		Cross Base
221400	Listed Building Grade II		Old Hall Farmhouse
MNF33626	Find Spot	Roman	Roman brooches
MNF23145	Monument	Post Medieval to Modern	Snettisham Scalp Boer War and World War Two military
MNIC1 40E7	Find Coot	Damas	site
MNF14357 MNF21846	Find Spot Monument	Roman	Roman coin
MINF21846	Monument	Late Iron Age to Roman	Cropmarks of probable Late Iron Age or Roman square enclosure
MNF14431	Find Spot	Neolithic	Neolithic chipped flint axehead
MNF38634	Find Spot	Early Iron Age to Post	Iron Age and Roman finds from Late Iron Age to Roman
WII VI 0000-1	Time oper	Medieval	settlement
MNF38511	Find Spot	Medieval	Medieval key
MNF38512	Find Spot	Roman	Roman brooch
MNF43028	Monument	Post Medieval	Late post medieval sea defence banks
MNF1556	Find Spot	Roman	Roman pot and metal working debris from northwest of Old Hall
MNF40265	Monument	Roman	Cropmarks of possible Roman field system
MNF44219	Find Spot	Roman to Post Medieval	Roman steelyard weight, medieval and post medieval objects
MNF43006	Monument	Early Iron Age to Roman	Possible Iron Age to Roman field system, pits or kilns, drove road and enclosures
MNF1521	Find Spot	Roman to Medieval	Roman and Late Saxon/medieval pottery sherds
MNF13045	Find Spot	Prehistoric	Prehistoric worked flint flake
MNF1515	Monument	Roman	Possible Roman pottery kiln and metal working site
MNF24580	Find Spot	Roman	Roman brooch
MNF1543	Find Spot	Roman to Post Medieval	Roman, medieval and post medieval pottery sherd scatter
MNF20215	Find Spot	Medieval to Post Medieval	Medieval and post medieval pottery sherds
MNF24583	Find Spot	Early Bronze Age to Roman	Bronze Age awl, Roman objects
MNF42981	Monument	World War Two	Site of World War Two temporary camp
MNF1496	Find Spot	Early Neolithic to Late Bronze Age	Neolithic or Bronze Age polished axehead
MNF45986	Monument	Modern	Site of pre-World War Two sea defences
MNF32386	Monument	World War Two	Site of World War Two military buildings, surviving anti-
			tank cubes
MNF1573	Monument	Unknown	Uncertain undated circular cropmark
MNF1502	Find Spot	Neolithic	Neolithic flint fabricator
MNF18236	Monument	Roman	Cropmarks of Roman ditches, Roman and post medieval pottery sherds
221411	Listed Building Grade II		9, 11, 11a and 13 Hall Road
221433	Listed Building Grade I		Church of St Mary
221409	Listed Building Grade II		Manor Farm House
221441	Listed Building Grade II*		The Mill
221438	Listed Building Grade II		1 and 2 School Road
221419	Listed Building Grade II		45 Lynn Road
221418	Listed Building Grade II		37-43 Lynn Road
221412	Listed Building Grade II		4 Hall Road

Reference	Type/Designation	Period	Description		
221422	Listed Building Grade II		Ice House		
221425	Listed Building Grade II*		Snettisham Old Hall		
221434	Listed Building Grade II		Snettisham House		
221427	Listed Building Grade II		26 and 28 Lynn Road		
221421	Listed Building Grade II		The Round House		
221431	Listed Building Grade II		The Old Vicarage		
221436	Listed Building Grade II		Courtyard to West of Snettisham Old Hall		
221429	Listed Building Grade II		Norton House		
221423	Listed Building Grade II		Stable Block		
221428	Listed Building Grade II		Southgate		
221420	Listed Building Grade II		Hope House		
221430	Listed Building Grade II		The and Crown Public House		
221435	Listed Building Grade II		Coach House and Stables		
221432	Listed Building Grade II		Churchyard Wall and Entrance		
221424	Listed Building Grade II Listed Building Grade II		Stable Court Gate pier and Wall 1 Hall Road		
221410 221426	Listed Building Grade II		The Hollies		
221439	Listed Building Grade II		8 School Road		
221440	Listed Building Grade II		Snettisham Primary School		
221437	Listed Building Grade II		Garden Wall		
MNF11306	Find Spot	Neolithic	Neolithic polished flint axehead		
MNF48438	Monument	Post Medieval	Post medieval sea defence bank		
MNF57114	Monument	Modern	Site of Queen Alexandra's Bungalow		
MNF43016	Monument	Post Medieval to Modern	Earthwork of a 19th or 20th century sea bank		
MNF32390	Monument	World War Two	World War Two Home Guard store or shelter		
MNF57119	Building	Post Medieval to Modern	Locke Farm		
MNF21822	Find Spot	Early Mesolithic to Late	Mesolithic and Neolithic flint tools		
		Neolithic			
MNF1546	Monument	Unknown	Earthworks on former common land and warren		
NF404	Scheduled Monument	M - 1911	Remains of tower on Lodge Hill		
MNF1488	Find Spot	Early Mesolithic to Late Neolithic	Mesolithic and Neolithic cores, blade fragments and flint flakes		
MNF1500	Find Spot	Neolithic	Neolithic stone macehead or net sinker		
MNF1497	Find Spot	Neolithic	Neolithic polished flint axehead		
MNF43029	Monument	Post Medieval	Late post medieval sea defence bank		
MNF21823	Find Spot	Bronze Age	Bronze Age stone adze and flint knife		
	Conservation Area	<u> </u>	Snettisham Conservation Area		
MNF31139	Find Spot	Bronze Age	Bronze Age stone axehead		
MNF1499	Find Spot	Unknown	Neolithic polished stone axehead and possible hearth		
MNF45983	Monument	Unknown	Undated mooring posts or remains of groyne		
MNF42980	Monument	Post Medieval	Probable post medieval salt evaporation tanks		
MNF1520	Find Spot	Roman	Roman kiln fragments, pottery sherds, quern fragment		
MNF1501	Find Spot	Prehistoric	Prehistoric saddle quern, Neolithic polished flint axehead		
MNF1494	Find Spot	Neolithic	Neolithic polished stone axehead		
MNF24558	Monument	World War Two	Possible site of World War Two firing range		
MNF48437	Monument	World War Two	Site of World War Two minefield		
MNF42986	Monument	Unknown	Late Iron Age or Roman enclosure and linear features		
MNF14059	Find Spot	Roman	Roman Samian ware bowl base		
MNF48446	Monument	Medieval to Post Medieval	Earthworks of probable post medieval sea and flood defences		
MNF48447	Monument	World War Two	World War Two defensive earthworks		
MNF48444	Monument	Post Medieval	Cropmarks and earthworks of post medieval extraction site		
MNF48443	Monument	Post Medieval to Modern	Post medieval extraction site		
MNF48440	Monument	Post Medieval	Earthworks of possible post medieval extraction pits		
MNF48531	Monument	Medieval to Post Medieval	Cropmarks of probable post medieval field boundaries		
MNF44322	Monument	Post Medieval to Modern	Cropmarks of possible post medieval sub-rectangular enclosure		
MNF48442	Monument	Medieval to Post Medieval	Earthworks of medieval to post medieval salt and oyster processing site		
MNF48530	Monument	Post Medieval	Cropmarks of possible post medieval ditched enclosure		

Reference	Type/Designation	Period	Description		
MNF48528	Monument	Medieval to Post Medieval	Cropmarks of probable medieval to post medieval salterns		
MNF48529	Monument	Medieval to Post Medieval	Cropmarks of probable post medieval ditches or drains		
MNF48450	Monument	Post Medieval	Earthworks and cropmarks of medieval to post medieval		
			banks		
MNF48532	Monument	Medieval to Post Medieval	Cropmark of medieval ridge and furrow		
MNF48533	Monument	Medieval to Post Medieval	Earthworks of medieval to post medieval salterns		
MNF48540	Monument	Post Medieval to Modern	Earthwork remains of a post medieval rifle butt		
MNF48452	Monument	Post Medieval	Cropmarks of probable post medieval field boundaries		
MNF48454	Monument	Medieval to Post Medieval	Earthworks of medieval to post medieval ridge and furrow		
MNF48453	Monument	Medieval to Post Medieval	Medieval to post medieval drainage ditches		
MNF48449	Monument	Modern	Possible World War Two structures		
MNF48488	Monument	Medieval to Post Medieval	Earthwork of medieval to post medieval building platform		
MNF48486	Monument	Post Medieval	Post medieval earthwork enclosure		
MNF48489	Monument	Unknown	Linear cropmarks of unknown date		
MNF48487	Monument	Medieval to Post Medieval	Post medieval oyster beds		
MNF48451	Monument	Post Medieval	Cropmark of post medieval bank		
MNF48492	Monument	Post Medieval to Modern	Post medieval to modern earthwork bank		
MNF16479	Find Spot	Roman	Roman coin of Julia Mammea		
MNF44340	Monument	Late Iron Age to Roman	Cropmarks of possible Late Iron Age to Roman enclosures and field systems		
MNF48490	Monument	Post Medieval	Cropmarks of possible post medieval field boundaries and road		
MNF48467	Monument	Medieval to Post Medieval	Earthworks and cropmarks of post medieval drainage ditches and water meadows		
	Conservation Area		Sedgeford Conservation Area		
221277	Listed Building Grade II		Sedgeford Hall		
221270	Listed Building Grade II		Lych Gate Piers and Abutments		
221269	Listed Building Grade I		Church of St Mary		
221279	Listed Building Grade II		West Hall Farm House		
221272	Listed Building Grade II		Buckland		
221278	Listed Building Grade II		Barn		
221273	Listed Building Grade II		Wthered Manor		
221271	Listed Building Grade II		Greyfriars		
MNF48493	Monument		Medieval to post medieval earthwork enclosure		
MNF48491	Monument	Medieval to Post Medieval	Cropmarks and earthworks of possible drainage ditches and field boundaries		
MNF1485	Monument	Unknown	Cropmarks of unknown date		
MNF48494	Monument	Post Medieval to Modern	Post medieval to modern earthwork bank		
MNF48495	Monument	Modern	World War Two pit or hollow		
MNF23516	Monument	World War Two	World War Two pillbox		
MNF1416	Monument	Age	Possible Late Neolithic to Early Bronze Age/Beaker settlement and burial		
MNF48496	Monument	World War Two	Site of World War Two structure		
MNF23515	Monument	World War Two	World War Two pillbox and spigot mortar emplacement		
MNF45985	Monument	World War Two	World War Two beach defences		
MNF46566	Monument	Modern	Modern mooring posts		
MNF32385	Monument	World War Two	World War Two anti tank cubes		
MNF1462	Monument	Post Medieval	Medieval to post medieval oyster beds		
MNF11305	Monument	Post Medieval	Post medieval floor and finds		
MNF10830	Find Spot	Roman to Medieval	Roman and medieval pottery		
MNF46565			Modern mooring posts		
	Monument	Modern	- :		
MNF48470	Monument	Post Medieval	Earthwork of post medieval sea bank		
MNF16485	Monument Find Spot	Post Medieval Roman to Post Medieval	Earthwork of post medieval sea bank Unidentifed multi-period finds		
MNF16485 MNF45988	Monument Find Spot Monument	Post Medieval Roman to Post Medieval World War Two	Earthwork of post medieval sea bank Unidentifed multi-period finds World War Two beach defences		
MNF16485 MNF45988 MNF48294/221196	Monument Find Spot Monument Listed Building Grade II	Post Medieval Roman to Post Medieval	Earthwork of post medieval sea bank Unidentifed multi-period finds World War Two beach defences Heacham Lodge		
MNF16485 MNF45988 MNF48294/221196 221197	Monument Find Spot Monument Listed Building Grade II Listed Building Grade II	Post Medieval Roman to Post Medieval World War Two Post Medieval to Modern	Earthwork of post medieval sea bank Unidentifed multi-period finds World War Two beach defences Heacham Lodge Heacham Lodge Railings and Plinth		
MNF16485 MNF45988 MNF48294/221196 221197 MNF1461	Monument Find Spot Monument Listed Building Grade II Listed Building Grade II Monument	Post Medieval Roman to Post Medieval World War Two Post Medieval to Modern Post Medieval	Earthwork of post medieval sea bank Unidentifed multi-period finds World War Two beach defences Heacham Lodge Heacham Lodge Railings and Plinth Medieval to post medieval oyster beds		
MNF16485 MNF45988 MNF48294/221196 221197 MNF1461 MNF1467	Monument Find Spot Monument Listed Building Grade II Listed Building Grade II Monument Find Spot	Post Medieval Roman to Post Medieval World War Two Post Medieval to Modern Post Medieval Early Iron Age to Roman	Earthwork of post medieval sea bank Unidentifed multi-period finds World War Two beach defences Heacham Lodge Heacham Lodge Railings and Plinth Medieval to post medieval oyster beds Iron Age or Roman pottery found near The Broadway		
MNF16485 MNF45988 MNF48294/221196 221197 MNF1461	Monument Find Spot Monument Listed Building Grade II Listed Building Grade II Monument	Post Medieval Roman to Post Medieval World War Two Post Medieval to Modern Post Medieval	Earthwork of post medieval sea bank Unidentifed multi-period finds World War Two beach defences Heacham Lodge Heacham Lodge Railings and Plinth Medieval to post medieval oyster beds		

Reference	Type/Designation	Period	Description		
MNF1423	Find Spot	Early Bronze Age to Post Medieval	Roman coin and medieval to post medieval loomweight		
MNF48497	Monument	World War Two to Modern	Site of World War Two pillbox		
221235	Listed Building Grade II*		Chapel of St Andrew		
479125	Listed Building Grade II		Livestock Sheds		
479123	Listed Building Grade II		Cartlodge with Granary		
479121	Listed Building Grade II		Stables		
221233	Listed Building Grade II		Barrett Ringstead		
221234	Listed Building Grade II		Barrett Ringstead Farm Barn		
MNF1426	Find Spot	Iron Age	Iron Age pottery		
MNF1437	Find Spot	Roman to Medieval	Roman and medieval pottery from garden of Kenwood, Kenwood Road		
MNF14788	Find Spot	Roman	Roman pottery found near Nourse Drive		
MNF1450	Find Spot	Medieval	Medieval pottery from Jubilee Road		
MNF48469	Monument	Medieval to Post Medieval	Cropmarks and earthworks of medieval to post medieval water meadows		
MNF48483	Monument	World War Two	Site of World War Two gun emplacements		
MNF48481	Monument	Post Medieval to Modern	Earthwork of post medieval sea bank		
MNF48499	Monument	Modern	Site of World War Two beach defences		
MNF48299/221201	Listed Building Grade II	Post Medieval to Modern	Bridge over Loo Water, known as Waterloo Bridge		
MNF41312	Monument	Medieval to Post Medieval	Medieval pit and other features at Mill House		
MNF48498	Monument	Modern	Possible World War Two wall		
MNF1443	Find Spot	Medieval	Medieval pottery from garden of 81 Station Road		
MNF1451	Find Spot	Medieval	Medieval pottery from junction of High Street and Pound Lane		
MNF1447	Find Spot	Medieval	Medieval pottery from garden of The Poplars		
MNF57530	Building	Post Medieval to Modern	The Poplars, Station Road		
MNF10507/221203	Listed Building Grade II	Post Medieval	The High House		
MNF1466	Monument	Unknown	Inhumation of unknown date found on Lynn Road		
MNF48500	Monument	World War Two	Site of World War Two structure or pillbox		
MNF1435	Find Spot	Roman	Roman coin		
MNF48501	Monument	Post Medieval	Cropmark of post medieval sea bank		
MNF15751	Find Spot	Medieval	Medieval token from a garden in the High Street		
MNF48295/221199	Listed Building Grade II	Post Medieval to Modern	Millbridge Nursing Home, 4 Lynn Road (formerly listed as Loo Water)		
221200	Listed Building Grade II		Millbridge Nursing Home Gates and Piers		
MNF16487	Find Spot	Neolithic	Neolithic axe		
MNF30402/435594	Listed Building Grade II	Medieval to Post Medieval	Norfolk Cottage and Norfolk House, 2 Station Road		
MNF48302/221198	Listed Building Grade II	Post Medieval to Modern	Holly Lodge, Lynn Road		
MNF46416/221184	Listed Building Grade II	Post Medieval	1 to 11 (odd) Hunstanton Road		
MNF14065	Monument	Late Neolithic	Late Neolithic inhumation		
MNF14062	Building	Post Medieval	Caley Farm barns, Station Road		
MNF48504	Monument	Unknown	Linear cropmarks of unknown date		
MNF1404	Find Spot	Neolithic	Neolithic axe		
MNF48482	Monument	Post Medieval	Cropmarks of possible post medieval water meadows		
MNF44321	Monument	Bronze Age	Earthwork of Bronze Age round barrow		
221299	Listed Building Grade II*		Smithdon School		
MNF57560	Monument	Medieval	Human Skeletal Remains		
MNF30507	Monument	Post Medieval	Heacham Park		
MNF16486	Monument	Unknown	Ring ditch of unknown date		
MNF33630	Find Spot	Roman to Post Medieval	Multi-period finds		
MNF1408	Find Spot	Early Mesolithic to Late Neolithic	Mesolithic or Neolithic scraper		
MNF48505	Monument	Post Medieval	Post medieval earthwork banks and ditches		
	Conservation Area	Post Medieval	Heacham		
MNF1458	Monument	Unknown	Building of unknown date		
MNF1439	Monument	Roman to Medieval	Late Saxon or medieval salt works		
MNF28850	Monument	Early Neolithic to Post Medieval	Iron Age coin hoard and multi-period finds		
MNF48525	Monument	Medieval to Post Medieval	Medieval to post medieval ridge and furrow		
MNF1428	Monument	Early Iron Age to Medieval	Iron Age and medieval pits		
MNF46417/221185	Listed Building Grade II	Post Medieval	Chestnut House, Hunstanton Road		
MNF48502	Monument	Post Medieval	Cropmark of post medieval sea bank		
T	1	1			

Reference	Type/Designation	Period	Description		
MNF1411	Find Spot	Neolithic	Neolithic axe		
MNF46418/221186	Listed Building Grade II	Post Medieval	Turret House, Hunstanton Road		
MNF48291/221181	Listed Building Grade II	Post Medieval to Modern	16 to 26 Church Lane		
MNF31106	Find Spot	Roman to Medieval	Roman coin and medieval strap end		
MNF28503	Find Spot	Early Saxon	Early Saxon brooch		
MNF48292/221187	Listed Building Grade II	Post Medieval to Modern	Church House		
MNF44332	Monument	Late Iron Age to Roman	Cropmarks of unknown date		
	Listed Building Grade II	Post Medieval to Modern	The Homemead		
221190	Listed Building Grade II	N 5 11 5 11 5	Garden Wall attached to Homemead		
MNF48503	Monument	Medieval to Post Medieval	Medieval to post medieval drainage earthworks		
MNF1486/221183	Listed Building Grade II	Medieval to Post Medieval	St Mary's Church, Heacham		
221182 MNF1402	Listed Building Grade II Monument	Roman	Churchyard Wall and Memorial Site of possible Roman villa, prehistoric fints and Roman		
			finds		
	Listed Building Grade II	Post Medieval to Modern	30 Hunstanton Road		
	Listed Building Grade II	Post Medieval to Modern	34 Hunstanton Road		
MNF33387	Monument	Post Medieval	Post medieval water meadows		
	Listed Building Grade II	Post Medieval to Modern	Archway Cottage and 42 to 46 (even) Hunstanton Road		
	Listed Building Grade II	Post Medieval to Modern	Briar Cottage, 48 Hunstanton Road		
	Listed Building Grade II	Post Medieval to Modern	Kingdom Hall of Jehovah's Witnesses		
MNF42581	Find Spot	Post Medieval	Post medieval dress fastener		
MNF14064	Find Spot	Roman	Roman coins from garden of 44 The Green		
MNF1425	Monument	Early Iron Age to Post Medieval	Iron Age and Roman pits, multi-period finds and site of post medieval fair, Church Nursery		
MNF33629	Find Spot	Early Iron Age to Post Medieval	Iron Age gold coin and multi-period finds		
MNF48459	Monument	Medieval to Post Medieval	Cropmark of medieval to post medieval field boundaries		
MNF44323	Monument	Roman to Medieval	Medieval manorial earthworks		
MNF48506	Monument	Late Iron Age to Post	Cropmarks and earthworks of Late Iron Age to post		
		Medieval	medieval ditches and trackways		
MNF12481	Building	Medieval to World War Two	Heacham Hall		
MNF13007	Find Spot	Unknown	Multi-period pottery		
MNF13032	Monument	Early Iron Age to Roman	Cropmarks of Iron Age to Roman field systems and		
MNF1445	Find Spot	Medieval	enclosures Medieval pottery and whetstone found in grounds of		
MNF1457	Monument	Medieval	Heacham Hall Possible site of Thorpe Mill		
MNF1457 MNF1454			Medieval fishpond or mill leat		
MNF1444	Monument Monument	Medieval to Post Medieval Medieval	Site of possible medieval monastic cell or grange		
MNF31166	Find Spot	Roman to Medieval	Roman and medieval coins		
MNF48509	Monument	Post Medieval	Post medieval oyster beds and pits		
MNF1448	Listed Building	Medieval to Modern	Manor Farm		
MNF54776	Monument	Medieval to Post Medieval	Probable medieval remains		
MNF48511	Monument	Medieval to Post Medieval	Medieval to post medieval earthwork ditches		
MNF1441	Find Spot	Roman	Roman coin from garden in Manor Road		
MNF1455	Monument	Iron Age	Medieval to post medieval salt works		
221298	Listed Building Grade II*		Gymnasium at Smithdon School		
MNF48507	Monument	Late Iron Age to Roman	Cropmark of a Late Iron Age to Roman trackway		
MNF48510	Monument	World War Two	Site of World War Two gun emplacement		
MNF48508	Monument	Post Medieval	Linear cropmarks of unknown date		
MNF1460	Monument	Medieval to Post Medieval	Medieval to post medieval oyster beds		
MNF17755	Find Spot	Late Saxon	Late Saxon pottery		
MNF48512	Monument	Post Medieval	Cropmarks of post medieval banks and ditches		
MNF48524	Monument	Unknown	Linear cropmarks of unknown date		
MNF17754	Find Spot	Early Mesolithic to Medieval	Mesolithic and Neolithic flints and multi-period finds		
MNF11170	Find Spot	Undated	Human remains of unknown date		
MNF48518	Monument	Late Prehistoric	Cropmark of late prehistoric trackway		
MNF48516	Monument	Medieval	Cropmarks of medieval ridge and furrow		
MNF48517	Monument	Unknown	Cropmark of bank and ditch of unknown date		
MNF48514	Monument	Post Medieval	Earthworks of post medieval oyster beds		
MNF44325	Monument	Unknown	Cropmark of linear feature of unknown date		
MNF48513	Monument	World War Two	Site of World War Two gun emplacement and trench		

Reference	Type/Designation	Period	Description		
MNF1396	Monument	Early Neolithic to Post Medieval	Evidence for prehistoric activity, Redgate Hill		
MNF1115	Monument	Late Saxon to Medieval	Barret Ringstead or Ringstead Parva deserted medieval settlement		
MNF44328	Monument	Unknown	Cropmarks of unknown date		
MNF44327	Monument	Bronze Age	Cropmark of ring ditch		
MNF45991	Monument	Unknown	Undated wooden groyne on Hunstanton Beach		
MNF41935	Monument	Post Medieval to Modern	Undated rectilinear enclosure		
MNF41908	Monument	World War Two	World War Two beach defence		
MNF30464	Historic Park and Garden	Medieval to Post Medieval	Hunstanton Park, Grade II Registered Park and		
MNF41319	Monument	Modern	Garden Multi-period finds from an evaluation and watching brief		
MNF1145	Monument	Middle Saxon	at Southend Road Mesolithic flint artefacts and Middle Saxon inhumations at Gasworks Pit		
MNF1144	Find Spot	Prehistoric	Prehistoric flint flakes		
MNF1272	Find Spot	Roman	Roman coin		
MNF1143	Find Spot	Palaeolithic	Palaeolithic flint flake		
IVIIVI 1140	Conservation Area	Post Medieval	Hunstanton Conservation Area		
MNF46180	Monument	World War Two	Material from World War Two beach defences		
MNF41909	Monument	World War Two	World War Two bomb craters and slit trenches		
MNF1279/221213	Listed Building Grade II	Medieval	Relocated medieval cross at Hunstanton Green		
MNF56632	Building	Post Medieval	New Hunstanton Pier		
	· ·				
MNF49200/221215	Listed Building Grade II	Post Medieval to Modern	Town Hall, The Green		
MNF49196/221214	Listed Building Grade II	Post Medieval to Modern	Golden Lion Hotel, The Green		
MNF19412	Find Spot	Roman	Roman pottery found south of war memorial in centre of Hunstanton		
MNF1292/221216	Listed Building Grade II	Post Medieval	St Edmund's Church, Hunstanton		
MNF1267	Monument	Roman	Roman features and finds from cliff face at Hunstanton		
MNF38402	Monument	Post Medieval to Modern	Boston and Lincoln Squares		
MNF45992	Monument	World War Two	Possible material from World War Two beach defences on Hunstanton beach		
MNF45238	Monument	Undated	Norfolk Rapid Coastal Survey: land based survey at Hunstanton		
MNF41921	Monument	Medieval to Post Medieval	Probable medieval and post medieval banks and ditches		
MNF45993	Monument	World War Two	World War Two concrete on Hunstanton beach		
MNF45994	Monument	World War Two	Concrete from World War Two beach defences		
MNF41904	Monument	World War Two	World War Two practice or silt trenches		
MNF41679	Monument	World War Two	Hunstanton World War Two Coastal Battery		
MNF1117/221243	Listed Building Grade I	Medieval to Post Medieval	Hunstanton Hall		
221250	Listed Building Grade II		Hunstanton Hall Gate Pier and Walls		
221251	Listed Building Grade II		Hunstanton Hall Gate Piers and Wall		
221249	Listed Building Grade II		Hunstanton Hall Cottage		
221248	Listed Building Grade II		Hunstanton Hall Game Larder		
221247	Listed Building Grade II		Hunstanton Hall Stable Court		
221252	Listed Building Grade II*		The Octagon		
221244	Listed Building Grade I		Hunstanton Hall Detached Porch		
221246	Listed Building Grade II		Hunstanton Hall Barn to NE		
221245	Listed Building Grade I		Hunstanton Hall Entrance Gate Curtain Walls and Barn		
MNF12614	Find Spot	Palaeolithic	Palaeolithic handaxe from 14 Queens Drive		
MNF47480	Monument	World War Two	Possible World War Two structure		
MNF41918	Monument	Medieval to Modern	Undated bank or road		
MNF24939	Monument	World War Two	World War Two gun emplacements at Hunstanton Coastal Battery		
MNF20342	Find Spot	Iron Age	Iron Age pottery		
MNF43714	· · · · · · · · · · · · · · · · · · ·	Post Medieval	Post medieval metal find		
	Find Spot				
MNF38608	Maritime	Modern Modern	Wreck of the Sheraton, Hunstanton beach		
MNF1291/221212	Listed Building Grade II	Medieval to Modern	St Edmund's Chapel		
MNF1118	Find Spot	Medieval	Undated human remains and medieval pottery finds		
MNF41680	Monument	Post Medieval	Undated banks		
MNF17135	Monument	Medieval	Medieval to post medieval earthworks east of churchyard, Old Hunstanton		

Reference	Type/Designation	Period	Description		
MNF1136/221238	Listed Building Grade I	Medieval to Post Medieval	St Mary's Church, Old Hunstanton		
221241	Listed Building Grade II		Churchyard Wall		
221242	Listed Building Grade II		Church Gate and Piers		
MNF20904	Find Spot	Roman	Roman coin found close to Hunstanton lighthouse		
MNF1146	Find Spot	Early Prehistoric	Palaeolithic or Mesolithic flint finds		
MNF1299	Monument	Medieval to Post Medieval	Roads shown on 1609 map of Holme next the Sea		
221240	Listed Building Grade II		Monument to W Green		
221239	Listed Building Grade II		Monument to W Webb		
MNF1141	Monument	Post Medieval	Natural deposit with post medieval inhumation		
MNF13959	Find Spot	Roman	Roman pottery		
MNF1258	Monument	Bronze Age	Neolithic flint artefacts and site of a possible Bronze Age round barrow		
MNF1285	Monument	Unknown	Undated building foundations		
MNF1290/221217	Listed Building Grade II		Hunstanton Lighthouse		
MNF13883	Find Spot		Post medieval sword from 2 Coastguard Cottages		
MNF41691	Monument	Post Medieval	Post medieval drainage ditches		
MNF42840	Monument		Medieval bank and Launditch Road or Bank Road		
MNF23514	Monument	Post Medieval to Modern	World War Two Royal Navy pillbox and observation tower		
MNF41902	Monument	Medieval to Post Medieval	Possible medieval to post medieval bank or road		
	Listed Building Grade II	Post Medieval to Modern	Corner House, Cromer Road, Old Hunstanton		
MNF1266	Find Spot	Early Iron Age to Roman	Iron Age/Roman pottery and human remains		
MNF4372	Monument	Bronze Age	Two Bronze Age pits		
MNF1274	Monument	Roman to Post Medieval	Post medieval field boundary bank or Roman road		
MNF28502	Monument	Medieval	Medieval ridge and furrow		
MNF46562	Monument	Unknown	Undated pits or natural features		
MNF16138	Monument	Post Medieval	29 and 31 Old Hunstanton Road, Old Hunstanton		
	Listed Building Grade II	Post Medieval to Modern	School and School House, Old Hunstanton Road, Old Hunstanton		
	Listed Building Grade II	Post Medieval to Modern	1 to 6 Big Yard, Old Hunstanton Road, Old Hunstanton		
MNF41690	Monument	Medieval to Post Medieval	Medieval ridge and furrow and possible medieval to post medieval ditches		
MNF1287	Monument	Medieval to Post Medieval	Multi-period artefacts and possible medieval to post medieval buildings		
MNF41692	Monument	World War Two	World War Two anti tank blocks and a possible pillbox		
MNF16001/221223	Listed Building Grade II	Post Medieval	Caley Hall, Old Hunstanton		
MNF49191/221227	Listed Building Grade II	Post Medieval to Modern	12 and 14 Sea Lane, Old Hunstanton		
MNF49192/221228	Listed Building Grade II	Post Medieval to Modern	16 and 18 Sea Lane, Old Hunstanton		
MNF16373	Find Spot	Post Medieval	Post medieval pottery find		
MNF41695	Monument	World War Two	World War Two tank trap		
MNF41713	Monument	Lower Palaeolithic to Modern	Prehistoric or modern drainage system		
MNF1280	Monument	Medieval	Site of a medieval cross at Gipsy's Green		
MNF11246	Find Spot	Early Mesolithic to Late Neolithic	Mesolithic and Neolithic flint finds		
MNF41689	Monument	World War Two	World War Two gun emplacement		
MNF57513	Building	Post Medieval to Modern	33 Sea Lane		
MNF1137	Find Spot	Early Mesolithic to Late Neolithic	Mesolithic and Neolithic flint finds		
MNF48060/221232	Listed Building Grade II	Post Medieval to Modern	Le Strange Arms Hotel, Waterworks Road		
MNF41681	Monument	World War Two	Probable World War Two minefield		
LANE 4 000	Conservation Area	Post Medieval	Old Hunstanton Conservation Area		
MNF1288	Monument	Roman to Early Saxon	Undated human remains and multi-period finds		
MNF19409	Find Spot	Middle Saxon	Middle Saxon pottery		
MNF41685	Monument	World War Two	World War Two beach scaffolding and a barbed wire obstruction		
MNF41903	Monument	Post Medieval to Modern	Possible medieval to post medieval ditches		
MNF32394	Monument	World War Two	Site of a World War Two pillbox		
MNF49193/221229	Listed Building Grade II	Post Medieval to Modern	36, 38 and 40 Sea Lane, Old Hunstanton		
MNF12841	Monument	Medieval	Medieval stone building and multi-period finds		
	Listed Building Grade II	Post Medieval to Modern	35 Wodehouse Road, Old Hunstanton		
MNF49190/221231	Listed Building Grade II	Post Medieval to Modern	37, 39 and 41 Wodehouse Road, Old Hunstanton		

Reference	Type/Designation	Period	Description		
MNF1275	Monument	Roman	Roman building, Roman pits and multi-period finds with and around a possible Roman enclosure		
221253	Listed Building Grade II		The Park House		
MNF41901	Monument	Roman	Possible Roman enclosure and linear features		
MNF1277	Monument	Medieval to Post Medieval	Medieval moated site		
MNF11227	Find Spot	Middle Saxon	Middle Saxon pottery		
221224	Listed Building Grade II		The Lodge Hotel		
221221	Listed Building Grade II		53 and 55 Old Hunstanton Road		
221225	Listed Building Grade II		Cliff Farm House		
221222	Listed Building Grade II		69-73 Old Hunstanton Road		
MNF1269	Find Spot	Roman	Roman coin		
MNF39811	Find Spot	Late Bronze Age	Bronze Age metal find		
MNF18899	Monument	Roman	Undated mound		
MNF45998	Find Spot	Prehistoric	Prehistoric flake from Hunstanton Beach		
MNF41686	Monument	World War Two	Site of World War Two pillbox		
MNF41688	Monument	World War Two	World War Two slit trench		
MNF17147	Monument	World War Two	World War Two pillbox, Waterworks Road, Old Hunstanton		
MNF1286	Monument	Unknown	Cremations at Windyridge, Wodehouse Road, Old Hunstanton		
MNF45997	Find Spot	Prehistoric	Prehistoric flint tool or core from Hunstanton Beach		
MNF41687	Monument	World War Two	Possible World War Two anti tank blocks at Old Hunstanton		
MNF54923	Monument	Medieval	Medieval pits at Fourways, 2 Wodehouse Road		
MNF41711	Monument	World War Two	World War Two bomb craters		
MNF56633	Building	Post Medieval	Lakeside, Waterworks Road, Old Hunstanton		
MNF11302	Find Spot	Early Neolithic to Medieval	Multi-period finds		
MNF4371	Monument	Roman to Post Medieval	Undated bank and post medieval bridge abutment		
MNF1255	Find Spot	Neolithic	Neolithic flaked axehead		
MNF16372	Find Spot	Lower Palaeolithic to	Multi-period finds		
	·	Medieval	·		
MNF1271	Monument	Roman	Roman building and multi-period finds		
MNF41715	Monument	World War Two	Possible World War Two gun emplacement		
MNF1148	Find Spot	Early Neolithic to Roman	Multi-period finds		
MNF56630	Building	Post Medieval	Warren Farm		
MNF41712	Monument	Unknown	Undated features		
MNF1278	Monument	Medieval	Probable medieval pit		
MNF41709	Monument	Post Medieval to Modern	Post medieval ditches and banks		
MNF41917	Monument	Medieval	Undated ditches		
MNF45995	Monument	Unknown	Undated post group		
MNF16371	Monument	Unknown	Undated brick path		
MNF11303	Monument	Medieval to Post Medieval	Site of a possible medieval moat and/or post medieval decoy and multi-period finds		
MNF41710	Monument	Post Medieval	Post medieval ridge and furrow		
MNF41989 MNF1101	Find Spot Find Spot	Medieval Early Mesolithic to Middle	Medieval strap fitting Hunstanton Middle Bronze Age hoard and Mesolithic flint		
	1	Bronze Age	blade		
MNF41682	Monument	World War Two	World War Two barbed wire obstruction		
MNF41912	Monument	Unknown	Undated trackway		
MNF32396	Monument	World War Two	World War Two pillbox at Hunstanton dunes		
MNF41708	Monument	Post Medieval	Post medieval bank and double ditch		
MNF1256	Find Spot	Neolithic	Neolithic knife		
MNF41696	Monument	World War Two	World War Two slit trenches and barbed wire obstructions		
MNF42838	Monument	Medieval to Post Medieval	Medieval to post medieval banks		
MNF41697	Monument	Medieval to Post Medieval	Medieval to post medieval ridge and furrow and bank		
MNF19448	Monument	Post Medieval	Post medieval saw pit and blacksmith's workshop at 49 Main Road		
MNF41705	Monument	Post Medieval to Modern	Possible post medieval brick kiln; undated enclosure and ditches		
MNF42795	Monument	Unknown	Undated enclosure		
MNF45996	Monument	World War Two	World War Two pillbox at Hunstanton dunes		
MNF11226	Monument	Post Medieval	Post medieval wall and multi-period finds		
MNF16370	Find Spot	Medieval	Medieval pottery		

Reference	Type/Designation	Period	Description		
MNF42841	Monument	Medieval to Post Medieval	Medieval to post medieval road		
MNF41746	Monument	Unknown	Undated cropmarks		
MNF42794	Monument	Post Medieval	Undated linear features		
MNF41683	Monument	World War Two	World War Two minefield and barbed wire obstruction		
MNF41916	Monument	Medieval to World War Two	Possible post medieval to modern bank and ditch		
MNF41977	Monument	World War Two	World War Two tank trap		
MNF44647	Listed Building	Post Medieval to Modern	The Red House and Barn, High Street		
MNF1281	Monument	Post Medieval	Post medieval brick kiln		
MNF41699	Monument	Unknown	Possible post medieval bank		
MNF42842	Monument	Medieval to Post Medieval	Medieval to post medieval road		
MNF41698	Monument	Medieval to Post Medieval	Medieval and post medieval ridge and furrow, banks and ditches		
MNF1309	Find Spot	Iron Age	Iron Age linch pin from garden of Chestnut Cottage		
MNF1077	Monument	Unknown	Multi-period finds and undated building		
MNF42796	Monument	Medieval to Post Medieval	Probable post medieval banks		
MNF41704	Monument	Modern	Probable World War Two banks, ditches and pits		
MNF46507	Find Spot	Medieval	Medieval ring		
MNF41374	Monument	Roman	Probable Roman settlement at Beach Road		
MNF1346	Listed Building	Medieval to Post Medieval	St Mary's Church, Holme next the Sea		
MNF1107	Find Spot	Roman	Roman pottery from the Riding School		
MNF41727	Monument	Post Medieval to Modern	Post medieval sea defence and reclamation bank		
MNF21668	Find Spot	Roman to Post Medieval	Multi-period finds		
MNF49946	Listed Building	Post Medieval to Modern	43 to 53 (odd) Kirkgate		
MNF41703	Monument	Modern	Possible modern bank		
MNF49949	Listed Building	Post Medieval to Modern	Wishing Well Cottage, 55, 57 and 59 Kirkgate		
MNF41730	Monument	Post Medieval to Modern	Probable post medieval earthworks		
MNF49947 MNF41915	Listed Building Monument	Post Medieval to Modern	Holme House		
		Unknown Doot Modicus!	Possible post medieval to modern ditch		
MNF19434	Building Find Spot	Post Medieval	6 Westgate Street		
MNF18200	Find Spot	Medieval	Medieval pottery from the garden of Redroofs, Kirkga Street		
MNF49948	Listed Building	Post Medieval to Modern	The Rookery		
MNF49948 MNF42374	Listed Building Monument	Post Medieval to Modern Roman	The Rookery Site of a probable Roman settlement and multi-period finds		
	Monument Listed Building		The Rookery Site of a probable Roman settlement and multi-period finds White Horse Public House		
MNF42374 MNF47096 MNF32395	Monument Listed Building Monument	Roman	The Rookery Site of a probable Roman settlement and multi-period finds White Horse Public House World War Two gun emplacement beside Beach Road		
MNF42374 MNF47096 MNF32395 MNF41729	Monument Listed Building Monument Monument	Post Medieval World War Two Post Medieval	The Rookery Site of a probable Roman settlement and multi-period finds White Horse Public House World War Two gun emplacement beside Beach Road Earthworks of post medieval ridge and furrow		
MNF42374 MNF47096 MNF32395 MNF41729 MNF41738	Monument Listed Building Monument Monument Monument	Post Medieval World War Two Post Medieval Post Medieval to Modern	The Rookery Site of a probable Roman settlement and multi-period finds White Horse Public House World War Two gun emplacement beside Beach Road Earthworks of post medieval ridge and furrow Post medieval ridge and furrow and sea defence bank		
MNF42374 MNF47096 MNF32395 MNF41729 MNF41738 MNF42843	Monument Listed Building Monument Monument Monument Monument Monument	Post Medieval World War Two Post Medieval Post Medieval to Modern Medieval to Post Medieval	The Rookery Site of a probable Roman settlement and multi-period finds White Horse Public House World War Two gun emplacement beside Beach Road Earthworks of post medieval ridge and furrow Post medieval ridge and furrow and sea defence bank Medieval to post medieval road or trackway		
MNF42374 MNF47096 MNF32395 MNF41729 MNF41738 MNF42843 MNF41717	Monument Listed Building Monument Monument Monument Monument Monument Monument	Post Medieval World War Two Post Medieval Post Medieval to Modern Medieval to Post Medieval World War Two	The Rookery Site of a probable Roman settlement and multi-period finds White Horse Public House World War Two gun emplacement beside Beach Road Earthworks of post medieval ridge and furrow Post medieval ridge and furrow and sea defence bank Medieval to post medieval road or trackway World War Two tank trap		
MNF42374 MNF47096 MNF32395 MNF41729 MNF41738 MNF42843 MNF41717 MNF47095	Monument Listed Building Monument Monument Monument Monument Monument Listed Building	Post Medieval World War Two Post Medieval Post Medieval to Modern Medieval to Post Medieval World War Two Post Medieval	The Rookery Site of a probable Roman settlement and multi-period finds White Horse Public House World War Two gun emplacement beside Beach Road Earthworks of post medieval ridge and furrow Post medieval ridge and furrow and sea defence bank Medieval to post medieval road or trackway World War Two tank trap Whitehall Farmhouse		
MNF42374 MNF47096 MNF32395 MNF41729 MNF41738 MNF42843 MNF41717	Monument Listed Building Monument Monument Monument Monument Monument Monument	Post Medieval World War Two Post Medieval Post Medieval to Modern Medieval to Post Medieval World War Two Post Medieval Roman to Post Medieval	The Rookery Site of a probable Roman settlement and multi-period finds White Horse Public House World War Two gun emplacement beside Beach Road Earthworks of post medieval ridge and furrow Post medieval ridge and furrow and sea defence bank Medieval to post medieval road or trackway World War Two tank trap Whitehall Farmhouse Undated pit, possible ditch and medieval/post medieval trackway.		
MNF42374 MNF47096 MNF32395 MNF41729 MNF41738 MNF42843 MNF41717 MNF47095 MNF57555 MNF41913	Monument Listed Building Monument Monument Monument Monument Monument Listed Building Monument Monument	Post Medieval World War Two Post Medieval Post Medieval to Modern Medieval to Post Medieval World War Two Post Medieval Roman to Post Medieval World War Two	The Rookery Site of a probable Roman settlement and multi-period finds White Horse Public House World War Two gun emplacement beside Beach Road Earthworks of post medieval ridge and furrow Post medieval ridge and furrow and sea defence bank Medieval to post medieval road or trackway World War Two tank trap Whitehall Farmhouse Undated pit, possible ditch and medieval/post medieval trackway. Possible World War Two banks		
MNF42374 MNF47096 MNF32395 MNF41729 MNF41738 MNF42843 MNF42843 MNF47095 MNF57555	Monument Listed Building Monument Monument Monument Monument Monument Listed Building Monument	Post Medieval World War Two Post Medieval Post Medieval to Modern Medieval to Post Medieval World War Two Post Medieval Roman to Post Medieval World War Two Unknown	The Rookery Site of a probable Roman settlement and multi-period finds White Horse Public House World War Two gun emplacement beside Beach Road Earthworks of post medieval ridge and furrow Post medieval ridge and furrow and sea defence bank Medieval to post medieval road or trackway World War Two tank trap Whitehall Farmhouse Undated pit, possible ditch and medieval/post medieval trackway. Possible World War Two banks Beloe's Camps		
MNF42374 MNF47096 MNF32395 MNF41729 MNF41738 MNF42843 MNF41717 MNF47095 MNF57555 MNF41913 MNF1298 MNF42227	Monument Listed Building Monument Monument Monument Monument Monument Listed Building Monument Monument Monument Monument Monument Monument Monument Monument	Roman Post Medieval World War Two Post Medieval Post Medieval to Modern Medieval to Post Medieval World War Two Post Medieval Roman to Post Medieval World War Two Unknown Roman to Post Medieval	The Rookery Site of a probable Roman settlement and multi-period finds White Horse Public House World War Two gun emplacement beside Beach Road Earthworks of post medieval ridge and furrow Post medieval ridge and furrow and sea defence bank Medieval to post medieval road or trackway World War Two tank trap Whitehall Farmhouse Undated pit, possible ditch and medieval/post medieval trackway. Possible World War Two banks Beloe's Camps Multi-period finds from Beloe's Camps		
MNF42374 MNF47096 MNF32395 MNF41729 MNF41738 MNF42843 MNF41717 MNF47095 MNF57555 MNF41913 MNF1298	Monument Listed Building Monument Monument Monument Monument Monument Listed Building Monument Monument Monument Monument Monument	Post Medieval World War Two Post Medieval Post Medieval to Modern Medieval to Post Medieval World War Two Post Medieval Roman to Post Medieval World War Two Unknown	The Rookery Site of a probable Roman settlement and multi-period finds White Horse Public House World War Two gun emplacement beside Beach Road Earthworks of post medieval ridge and furrow Post medieval ridge and furrow and sea defence bank Medieval to post medieval road or trackway World War Two tank trap Whitehall Farmhouse Undated pit, possible ditch and medieval/post medieval trackway. Possible World War Two banks Beloe's Camps		
MNF42374 MNF47096 MNF32395 MNF41729 MNF41738 MNF42843 MNF41717 MNF47095 MNF57555 MNF41913 MNF1298 MNF42227 MNF41700 MNF41702	Monument Listed Building Monument Monument Monument Monument Monument Listed Building Monument	Post Medieval World War Two Post Medieval Post Medieval to Modern Medieval to Post Medieval World War Two Post Medieval Roman to Post Medieval World War Two Unknown Roman to Post Medieval World War Two Unknown Medieval to Modern	The Rookery Site of a probable Roman settlement and multi-period finds White Horse Public House World War Two gun emplacement beside Beach Road Earthworks of post medieval ridge and furrow Post medieval ridge and furrow and sea defence bank Medieval to post medieval road or trackway World War Two tank trap Whitehall Farmhouse Undated pit, possible ditch and medieval/post medieval trackway. Possible World War Two banks Beloe's Camps Multi-period finds from Beloe's Camps World War Two pillbox and a possible gun emplacement Probable medieval and/or post medieval earthworks		
MNF42374 MNF47096 MNF32395 MNF41729 MNF41738 MNF42843 MNF41717 MNF47095 MNF57555 MNF41913 MNF41913 MNF42227 MNF41700 MNF41702 MNF41702	Monument Listed Building Monument Monument Monument Monument Monument Listed Building Monument	Post Medieval World War Two Post Medieval Post Medieval to Modern Medieval to Post Medieval World War Two Post Medieval Roman to Post Medieval World War Two Unknown Roman to Post Medieval World War Two Unknown Roman to Post Medieval World War Two Medieval to Modern Neolithic	The Rookery Site of a probable Roman settlement and multi-period finds White Horse Public House World War Two gun emplacement beside Beach Road Earthworks of post medieval ridge and furrow Post medieval ridge and furrow and sea defence bank Medieval to post medieval road or trackway World War Two tank trap Whitehall Farmhouse Undated pit, possible ditch and medieval/post medieval trackway. Possible World War Two banks Beloe's Camps Multi-period finds from Beloe's Camps World War Two pillbox and a possible gun emplacement Probable medieval and/or post medieval earthworks Neolithic polished axehead		
MNF42374 MNF47096 MNF32395 MNF41729 MNF41738 MNF42843 MNF41717 MNF47095 MNF57555 MNF41913 MNF1298 MNF42227 MNF41700 MNF41702 MNF1147 MNF41906	Monument Listed Building Monument Monument Monument Monument Monument Listed Building Monument Monument Monument Monument Monument Monument Monument Monument Find Spot Monument	Post Medieval World War Two Post Medieval Post Medieval to Modern Medieval to Post Medieval World War Two Post Medieval Roman to Post Medieval World War Two Unknown Roman to Post Medieval World War Two Unknown Roman to Post Medieval World War Two Hodieval to Modern Neolithic Post Medieval to Modern	The Rookery Site of a probable Roman settlement and multi-period finds White Horse Public House World War Two gun emplacement beside Beach Road Earthworks of post medieval ridge and furrow Post medieval ridge and furrow and sea defence bank Medieval to post medieval road or trackway World War Two tank trap Whitehall Farmhouse Undated pit, possible ditch and medieval/post medieval trackway. Possible World War Two banks Beloe's Camps Multi-period finds from Beloe's Camps World War Two pillbox and a possible gun emplacement Probable medieval and/or post medieval earthworks Neolithic polished axehead Possible wreck or structure of unknown date		
MNF42374 MNF47096 MNF32395 MNF41729 MNF41738 MNF42843 MNF41717 MNF47095 MNF57555 MNF41913 MNF41913 MNF412227 MNF41700 MNF41702 MNF41702 MNF41706 MNF41731	Monument Listed Building Monument Monument Monument Monument Monument Listed Building Monument	Post Medieval World War Two Post Medieval Post Medieval to Modern Medieval to Post Medieval World War Two Post Medieval Roman to Post Medieval World War Two Unknown Roman to Post Medieval World War Two Unknown Roman to Post Medieval World War Two Medieval to Modern Neolithic Post Medieval to Modern Unknown	The Rookery Site of a probable Roman settlement and multi-period finds White Horse Public House World War Two gun emplacement beside Beach Road Earthworks of post medieval ridge and furrow Post medieval ridge and furrow and sea defence bank Medieval to post medieval road or trackway World War Two tank trap Whitehall Farmhouse Undated pit, possible ditch and medieval/post medieval trackway. Possible World War Two banks Beloe's Camps Multi-period finds from Beloe's Camps World War Two pillbox and a possible gun emplacement Probable medieval and/or post medieval earthworks Neolithic polished axehead Possible wreck or structure of unknown date Undated circular bank		
MNF42374 MNF47096 MNF32395 MNF41729 MNF41738 MNF42843 MNF41717 MNF47095 MNF57555 MNF41913 MNF41900 MNF41702 MNF41702 MNF41701 MNF41701	Monument Listed Building Monument Monument Monument Monument Monument Listed Building Monument	Post Medieval World War Two Post Medieval Post Medieval to Modern Medieval to Post Medieval World War Two Post Medieval Roman to Post Medieval World War Two Unknown Roman to Post Medieval World War Two Unknown Roman to Post Medieval World War Two Unknown Roman to Modern Neolithic Post Medieval to Modern Unknown Post Medieval	The Rookery Site of a probable Roman settlement and multi-period finds White Horse Public House World War Two gun emplacement beside Beach Road Earthworks of post medieval ridge and furrow Post medieval ridge and furrow and sea defence bank Medieval to post medieval road or trackway World War Two tank trap Whitehall Farmhouse Undated pit, possible ditch and medieval/post medieval trackway. Possible World War Two banks Beloe's Camps Multi-period finds from Beloe's Camps World War Two pillbox and a possible gun emplacement Probable medieval and/or post medieval earthworks Neolithic polished axehead Possible wreck or structure of unknown date Undated circular bank Probable post medieval land reclamation features		
MNF42374 MNF47096 MNF32395 MNF41729 MNF41738 MNF42843 MNF41717 MNF57555 MNF41913 MNF1298 MNF41700 MNF41700 MNF41702 MNF41702 MNF41702 MNF41731 MNF42807 MNF41726	Monument Listed Building Monument Monument Monument Monument Monument Listed Building Monument	Post Medieval World War Two Post Medieval Post Medieval to Modern Medieval to Post Medieval World War Two Post Medieval Roman to Post Medieval World War Two Unknown Roman to Post Medieval World War Two Unknown Roman to Post Medieval World War Two Unknown Roman to Modern Neolithic Post Medieval to Modern Unknown Post Medieval Post Medieval Post Medieval to Modern	The Rookery Site of a probable Roman settlement and multi-period finds White Horse Public House World War Two gun emplacement beside Beach Road Earthworks of post medieval ridge and furrow Post medieval ridge and furrow and sea defence bank Medieval to post medieval road or trackway World War Two tank trap Whitehall Farmhouse Undated pit, possible ditch and medieval/post medieval trackway. Possible World War Two banks Beloe's Camps Multi-period finds from Beloe's Camps World War Two pillbox and a possible gun emplacement Probable medieval and/or post medieval earthworks Neolithic polished axehead Possible wreck or structure of unknown date Undated circular bank Probable post medieval land reclamation features Post medieval sea defence bank to the west of Thornham harbour		
MNF42374 MNF47096 MNF32395 MNF41729 MNF41738 MNF42843 MNF41717 MNF57555 MNF41913 MNF1298 MNF42227 MNF41700 MNF41702 MNF41702 MNF41702 MNF41702 MNF41702 MNF41702 MNF41706 MNF41706 MNF41731 MNF42807 MNF41726 MNF41725	Monument Listed Building Monument Monument Monument Monument Monument Listed Building Monument	Post Medieval World War Two Post Medieval Post Medieval to Modern Medieval to Post Medieval World War Two Post Medieval Roman to Post Medieval World War Two Unknown Roman to Post Medieval World War Two Unknown Roman to Post Medieval World War Two Medieval to Modern Neolithic Post Medieval to Modern Unknown Post Medieval Post Medieval to Modern Post Medieval to Modern	The Rookery Site of a probable Roman settlement and multi-period finds White Horse Public House World War Two gun emplacement beside Beach Road Earthworks of post medieval ridge and furrow Post medieval ridge and furrow and sea defence bank Medieval to post medieval road or trackway World War Two tank trap Whitehall Farmhouse Undated pit, possible ditch and medieval/post medieval trackway. Possible World War Two banks Beloe's Camps Multi-period finds from Beloe's Camps World War Two pillbox and a possible gun emplacement Probable medieval and/or post medieval earthworks Neolithic polished axehead Possible wreck or structure of unknown date Undated circular bank Probable post medieval land reclamation features Post medieval sea defence bank to the west of Thornham harbour Post medieval ridge and furrow		
MNF42374 MNF47096 MNF32395 MNF41729 MNF41738 MNF42843 MNF41717 MNF47095 MNF57555 MNF41913 MNF1298 MNF42227 MNF41700 MNF41702 MNF41702 MNF41702 MNF41706 MNF41726 MNF41726 MNF41726	Monument Listed Building Monument Monument Monument Monument Monument Listed Building Monument Find Spot Monument	Roman Post Medieval World War Two Post Medieval Post Medieval to Modern Medieval to Post Medieval World War Two Post Medieval Roman to Post Medieval World War Two Unknown Roman to Post Medieval World War Two Unknown Roman to Post Medieval World War Two Medieval to Modern Neolithic Post Medieval to Modern Unknown Post Medieval to Modern Unknown Post Medieval to Modern Post Medieval to Modern Post Medieval to Modern Post Medieval to Modern	The Rookery Site of a probable Roman settlement and multi-period finds White Horse Public House World War Two gun emplacement beside Beach Road Earthworks of post medieval ridge and furrow Post medieval ridge and furrow and sea defence bank Medieval to post medieval road or trackway World War Two tank trap Whitehall Farmhouse Undated pit, possible ditch and medieval/post medieval trackway. Possible World War Two banks Beloe's Camps Multi-period finds from Beloe's Camps World War Two pillbox and a possible gun emplacement Probable medieval and/or post medieval earthworks Neolithic polished axehead Possible wreck or structure of unknown date Undated circular bank Probable post medieval land reclamation features Post medieval sea defence bank to the west of Thornham harbour Post medieval ridge and furrow Possible medieval/post medieval sea defence banks		
MNF42374 MNF47096 MNF32395 MNF41729 MNF41738 MNF42843 MNF41717 MNF47095 MNF57555 MNF41913 MNF1298 MNF42227 MNF41700 MNF41702 MNF41702 MNF41702 MNF41706 MNF41731 MNF42807 MNF41726 MNF41725 MNF42815 MNF1341	Monument Listed Building Monument Monument Monument Monument Monument Listed Building Monument	Roman Post Medieval World War Two Post Medieval Post Medieval to Modern Medieval to Post Medieval World War Two Post Medieval Roman to Post Medieval World War Two Unknown Roman to Post Medieval World War Two Unknown Roman to Post Medieval World War Two Medieval to Modern Neolithic Post Medieval to Modern Unknown Post Medieval to Modern Post Medieval	The Rookery Site of a probable Roman settlement and multi-period finds White Horse Public House World War Two gun emplacement beside Beach Road Earthworks of post medieval ridge and furrow Post medieval ridge and furrow and sea defence bank Medieval to post medieval road or trackway World War Two tank trap Whitehall Farmhouse Undated pit, possible ditch and medieval/post medieval trackway. Possible World War Two banks Beloe's Camps Multi-period finds from Beloe's Camps World War Two pillbox and a possible gun emplacement Probable medieval and/or post medieval earthworks Neolithic polished axehead Possible wreck or structure of unknown date Undated circular bank Probable post medieval land reclamation features Post medieval sea defence bank to the west of Thornham harbour Post medieval ridge and furrow Possible medieval/post medieval sea defence banks The Thornham Composite		
MNF42374 MNF47096 MNF32395 MNF41729 MNF41738 MNF42843 MNF41717 MNF47095 MNF57555 MNF41913 MNF1298 MNF42227 MNF41700 MNF41702 MNF41702 MNF41702 MNF41706 MNF41731 MNF42807 MNF41726 MNF41725 MNF42815 MNF1341 MNF41707	Monument Listed Building Monument Monument Monument Monument Monument Listed Building Monument	Post Medieval World War Two Post Medieval Post Medieval to Modern Medieval to Post Medieval World War Two Post Medieval Roman to Post Medieval World War Two Unknown Roman to Post Medieval World War Two Unknown Roman to Post Medieval World War Two Medieval to Modern Neolithic Post Medieval to Modern Unknown Post Medieval to Modern Post Medieval to Modern Post Medieval Post Medieval Post Medieval Medieval to Post Medieval Post Medieval Medieval Modern	The Rookery Site of a probable Roman settlement and multi-period finds White Horse Public House World War Two gun emplacement beside Beach Road Earthworks of post medieval ridge and furrow Post medieval ridge and furrow and sea defence bank Medieval to post medieval road or trackway World War Two tank trap Whitehall Farmhouse Undated pit, possible ditch and medieval/post medieval trackway. Possible World War Two banks Beloe's Camps Multi-period finds from Beloe's Camps World War Two pillbox and a possible gun emplacement Probable medieval and/or post medieval earthworks Neolithic polished axehead Possible wreck or structure of unknown date Undated circular bank Probable post medieval land reclamation features Post medieval sea defence bank to the west of Thornham harbour Post medieval ridge and furrow Possible medieval/post medieval sea defence banks The Thornham Composite Possible wreck or structure of unknown date		
MNF42374 MNF47096 MNF32395 MNF41729 MNF41738 MNF42843 MNF41717 MNF47095 MNF57555 MNF41913 MNF1298 MNF42227 MNF41700 MNF41702 MNF41702 MNF41706 MNF41731 MNF42807 MNF41726 MNF41725 MNF41725 MNF41707 MNF42789	Monument Listed Building Monument Monument Monument Monument Monument Listed Building Monument	Post Medieval World War Two Post Medieval Post Medieval to Modern Medieval to Post Medieval World War Two Post Medieval Roman to Post Medieval World War Two Unknown Roman to Post Medieval World War Two Unknown Roman to Post Medieval World War Two Medieval to Modern Neolithic Post Medieval to Modern Unknown Post Medieval to Modern Unknown Post Medieval to Modern Post Medieval Post Medieval Post Medieval Medieval to Post Medieval Post Medieval Medieval to Post Medieval Post Medieval Modern Unknown	The Rookery Site of a probable Roman settlement and multi-period finds White Horse Public House World War Two gun emplacement beside Beach Road Earthworks of post medieval ridge and furrow Post medieval ridge and furrow and sea defence bank Medieval to post medieval road or trackway World War Two tank trap Whitehall Farmhouse Undated pit, possible ditch and medieval/post medieval trackway. Possible World War Two banks Beloe's Camps Multi-period finds from Beloe's Camps World War Two pillbox and a possible gun emplacement Probable medieval and/or post medieval earthworks Neolithic polished axehead Possible wreck or structure of unknown date Undated circular bank Probable post medieval land reclamation features Post medieval sea defence bank to the west of Thornham harbour Post medieval ridge and furrow Possible medieval/post medieval sea defence banks The Thornham Composite Possible wreck or structure of unknown date Undated circular bank		
MNF42374 MNF47096 MNF32395 MNF41729 MNF41738 MNF42843 MNF41717 MNF47095 MNF57555 MNF41913 MNF41900 MNF41700 MNF41702 MNF41702 MNF41706 MNF41725 MNF41726 MNF41726 MNF41725 MNF41726 MNF41707 MNF42789 MNF41706	Monument Listed Building Monument Monument Monument Monument Monument Listed Building Monument Monument	Roman Post Medieval World War Two Post Medieval to Modern Medieval to Post Medieval World War Two Post Medieval World War Two Post Medieval Roman to Post Medieval World War Two Unknown Roman to Post Medieval World War Two Unknown Roman to Modern Neolithic Post Medieval to Modern Unknown Post Medieval to Modern Unknown Post Medieval Post Medieval to Modern Post Medieval Post Medieval Medieval to Post Medieval Post Medieval Modern Unknown World War Two	Site of a probable Roman settlement and multi-period finds White Horse Public House World War Two gun emplacement beside Beach Road Earthworks of post medieval ridge and furrow Post medieval ridge and furrow and sea defence bank Medieval to post medieval road or trackway World War Two tank trap Whitehall Farmhouse Undated pit, possible ditch and medieval/post medieval trackway. Possible World War Two banks Beloe's Camps Multi-period finds from Beloe's Camps World War Two pillbox and a possible gun emplacement Probable medieval and/or post medieval earthworks Neolithic polished axehead Possible wreck or structure of unknown date Undated circular bank Probable post medieval land reclamation features Post medieval sea defence bank to the west of Thornham harbour Post medieval ridge and furrow Possible medieval/post medieval sea defence banks The Thornham Composite Possible wreck or structure of unknown date Undated circular bank World War Two slit trenches		
MNF42374 MNF47096 MNF32395 MNF41729 MNF41738 MNF42843 MNF41717 MNF47095 MNF57555 MNF41913 MNF1298 MNF42227 MNF41700 MNF41702 MNF41702 MNF41706 MNF41731 MNF42807 MNF41726 MNF41725 MNF41725 MNF41707 MNF42789	Monument Listed Building Monument Monument Monument Monument Monument Listed Building Monument	Post Medieval World War Two Post Medieval Post Medieval to Modern Medieval to Post Medieval World War Two Post Medieval Roman to Post Medieval World War Two Unknown Roman to Post Medieval World War Two Unknown Roman to Post Medieval World War Two Medieval to Modern Neolithic Post Medieval to Modern Unknown Post Medieval to Modern Unknown Post Medieval to Modern Post Medieval Post Medieval Post Medieval Medieval to Post Medieval Post Medieval Medieval to Post Medieval Post Medieval Modern Unknown	The Rookery Site of a probable Roman settlement and multi-period finds White Horse Public House World War Two gun emplacement beside Beach Road Earthworks of post medieval ridge and furrow Post medieval ridge and furrow and sea defence bank Medieval to post medieval road or trackway World War Two tank trap Whitehall Farmhouse Undated pit, possible ditch and medieval/post medieval trackway. Possible World War Two banks Beloe's Camps Multi-period finds from Beloe's Camps World War Two pillbox and a possible gun emplacement Probable medieval and/or post medieval earthworks Neolithic polished axehead Possible wreck or structure of unknown date Undated circular bank Probable post medieval land reclamation features Post medieval sea defence bank to the west of Thornham harbour Post medieval ridge and furrow Possible medieval/post medieval sea defence banks The Thornham Composite Possible wreck or structure of unknown date Undated circular bank		

Reference	Type/Designation	Period	Description		
MNF23513	Monument	World War Two	World War Two pillbox in sand dunes at Hunstanton go		
			course		
MNF43138	Building	Post Medieval to Modern	The Tower		
MNF41721	Monument	World War Two	World War Two military training site		
MNF44206	Find Spot	Medieval	Medieval buckle		
MNF41693	Monument	World War Two	World War Two slit trenches and bank		
MNF16377	Find Spot	Neolithic	Neolithic flint artefacts		
MNF45999	Monument	World War Two	World War Two spigot mortar pedestals in Holme Dunes		
MNF17148	Monument	World War Two	World War Two spigot mortar pedestals in Holme Dune		
MNF41720	Monument	World War Two	World War Two minefield		
MNF1319	Building	Post Medieval	Coal Barn		
MNF46013	Monument	Unknown	Revetment of unknown date		
MNF17150	Monument	World War Two	World War Two pillbox		
MNF41722	Monument	World War Two	World War Two military structures		
MNF46006	Monument	Modern	Modern jetty		
MNF46014	Monument	Unknown	Revetment of unknown date		
MNF41694	Monument	World War Two	Site of a World War Two pillbox on Holme Beach		
MNF41719	Monument	World War Two	World War Two minefield		
MNF46010	Monument	Unknown	Sluice of unknown date		
MNF46015	Monument	Unknown	Sluice of unknown date		
MNF41723	Monument	Post Medieval	Probable post medieval ridge and furrow		
MNF41724	Monument	Post Medieval to Modern	Post medieval sea defence bank		
MNF46012	Monument	Unknown	Sluice of unknown date		
MNF17149	Monument	World War Two	World War Two gun emplacements		
MNF46009	Monument	Unknown	Brick walls of unknown date		
MNF46007	Monument	Unknown	Post group of unknown date		
MNF23518	Monument	World War Two	World War Two military installation at Holme Dunes		
MNF42790	Monument	World War Two	World War Two beach defences		
MNF46008	Monument	Unknown	Revetment of unknown date		
MNF42750	Monument	Lower Palaeolithic to Post Medieval	Holme Beach Archaeological Survey		
MNF41728	Monument	Post Medieval to Modern	Post medieval and modern pits		
MNF23519	Monument	World War Two	World War Two spigot mortar emplacement		
MNF1088	Find Spot	Early Mesolithic to Late Neolithic	Probable Mesolithic or Neolithic worked bone from Holme next the Sea beach		
MNF41718	Monument	Post Medieval to Modern	Probable post medieval and/or modern sea defence banks		
MNF42786	Monument	World War Two	Possible World War Two scaffolding		
MNF32533	Monument	World War Two	World War Two underground shelter or bunker in Holme Dunes		
MNF55876	Building	World War Two	World War Two shelter in Holme Dunes		
MNF23998	Monument	Unknown	Undated timber circle on Holme Beach		
MNF42809	Monument	Post Medieval to Modern	Post medieval or modern bank		
MNF55877	Building	World War Two	World War Two bunker or shelter		
MNF42751	Monument	Bronze Age	Bronze Age trackway or platform on Holme Beach (platform I)		
MNF42788	Monument	World War Two	Possible World War Two ring ditch		
MNF23517	Monument	World War Two	World War Two bunker or shelter		
MNF33910	Find Spot	Bronze Age	Bronze Age palstave		
MNF55885	Building	World War Two	Probable World War Two building.		
MNF41716	Monument	World War Two	Probable World War Two bank and structures		
MNF42783	Monument	Undated	Undated post on Holme Beach		
MNF55878	Building	World War Two	World War Two blockhouse and building		
MNF42752	Monument	Undated	Possible plank on Holme Beach		
MNF55881	Building	World War Two	World War Two bunker or shelter		
MNF55880	Building	World War Two	World War Two pillbox in Holme Dunes		
MNF45570	Monument	Undated	Two undated posts on Holme Beach		
MNF42754	Monument	Bronze Age	Possible Bronze Age platform or trackway on Holme Beach (platform III)		
MNF12951	Find Spot	Medieval	Medieval pottery from Holme next the Sea beach		
MNF42762	Monument	Unknown	Natural tree trunk on Holme Beach		
<u>-</u>	<u> </u>	<u> </u>	2 2 2 2 2 2 2 2 2 2 2 2 2 2 2 2 2 2 2 2		

Reference	Type/Designation	Period	Description		
MNF55759	Find Spot	Undated	Deer antler		
MNF42764	Monument	Undated	Undated plank on Holme Beach		
MNF42757	Monument	Bronze Age	Possible Bronze Age coppice on Holme Beach		
MNF42755	Monument	Bronze Age	Possible Bronze Age coppice on Holme Beach		
MNF42765	Monument	Unknown	Undated post alignment on Holme Beach		
MNF42782	Monument	Unknown	Undated landing stage in Thornham Channel		
MNF42756	Monument	Undated	Undated post on Holme Beach		
MNF42760	Monument	Modern	Metal post on Holme Beach		
MNF42779	Monument	Undated	Undated post on Holme Beach		
MNF42778	Monument	Middle Saxon to Late Saxon	Probable Middle Saxon fish trap on Holme Beach (fish trap V)		
MNF42776	Monument	Modern	Natural wood on Holme Beach		
MNF42749	Monument	Middle Saxon	Middle Saxon fish trap on Holme Beach (fish trap III)		
MNF50018	Monument	Undated	Undated timber post		
MNF41435	Find Spot	Roman	Roman pottery from Holme Beach		
MNF50019	Monument	Unknown	Undated timbers on Holme Beach		
MNF42245	Monument	Early Bronze Age	Early Bronze Age timber circle on Holme Beach (Holme II)		
MNF42241	Monument	Middle Bronze Age	Holme Beach Walkover Survey and Middle Bronze Age palstave		
MNF42758	Monument	Undated	Undated post on Holme Beach		
MNF42243	Monument	Early Saxon to Late Saxon	Probable Middle Saxon fish trap on Holme Beach (fish trap I)		
MNF41000	Monument	Modern	Natural feature on Holme Beach		
MNF42242	Monument	Bronze Age	Bronze Age finds from Holme Beach		
MNF42759	Monument	Undated	Undated post on Holme Beach		
MNF40774	Find Spot	Prehistoric	Prehistoric flint flakes from Holme Beach		
MNF42781	Monument	Undated	Undated plank on Holme Beach		
MNF42777	Monument	Middle Bronze Age to Late Bronze Age	Middle to Late Bronze Age trackway on Holme Beach		
MNF42766	Monument	Unknown	Two undated posts on Holme Beach		
MNF42780	Monument	Undated	Undated post on Holme Beach		
MNF50136	Maritime	Unknown	Undated dated wreck on Holme Beach		
MNF42775	Monument	Undated	Undated post on Holme Beach		
MNF42246	Monument	Undated	Group of planks on Holme Beach		
MNF42761	Monument	Bronze Age	Bronze Age timber structure on Holme Beach		
MNF33771	Monument	Beaker to Middle Bronze Age	'Seahenge' Early Bronze Age timber circle on Holme Beach		
MNF41947	Monument	Early Saxon to Middle Saxon	Early or Middle Saxon fish trap on Holme Beach (fish trap IV)		
MNF42774	Monument	Unknown	Possible trackway on Holme Beach		
MNF46268	Monument	Unknown	Undated post alignment on Holme Beach (fish trap VI)		
MNF42244	Monument	Early Saxon to Middle Saxon	Probable Early or Middle Saxon fish trap on Holme Beach (fish trap II)		
MNF57272	Find Spot	Prehistoric	Single prehistoric find at Holme-next-the-sea		
MNF42770	Monument	Undated	Undated plank or fallen post on Holme Beach		
MNF42773	Monument	Undated	Two undated timber posts on Holme Beach		
MNF42772	Monument	Undated	Undated post on Holme Beach		
MNF42763	Monument	Modern	Undated post on Holme Beach		
MNF42771	Monument	Undated	Possible plank on Holme Beach		
MNF41743	Monument	Modern	Modern structure		
MNF41742	Maritime	Modern	Possible wreck		
MNF42769	Monument	Unknown	Undated post cluster on Holme Beach, possibly part of a trackway		
MNF42767	Monument	Modern	Undated post on Holme Beach		
MNF46000	Monument	Unknown	Two undated posts on Holme Beach		
MNF42768	Monument	Bronze Age	Bronze Age post cluster on Holme Beach, possibly part of a trackway		
MNF42787	Maritime	Post Medieval to Modern	Wreck of unknown date		
MNF21961	Maritime	Post Medieval	Wreck of the Vicuna on Holme Beach		
MNF21962	Maritime	Post Medieval	Post medieval wreck, possibly the Carrington		

ANNEX A2

Listed Buildings in Lincolnshire within Flood Zone

ID	NAME/DESCRIPTION	GRADE	EASTING	NORTHING
418575	OLD CHEQUER'S INN	II	550344	361170
419585	THORPE FARMHOUSE	II	550303	360409
419584	PRIMROSE FARMHOUSE	II	550028	360267
418572	GRANARY TO EAST OF TOWER MILL	II	550083	359607
418570	WINDMILL	II	550091	359518
420253	WAR MEMORIAL CEMETERY GATEWAY	II	549880	359266
420249	31,29 ST JOHN'S STREET	II	549873	359105
420251	A.C. WHITTINGTON	II	549896	359101
419603	52 HIGH STREET	II	549782	359086
419595	14-22 BARKHAM STREET	II	549854	359076
419607	51 HIGH STREET	II	549770	359075
419614	NO 75 AND BOSCH AUTO SHOP	II	549812	359056
419591	3-12 BARKHAM STREET	II	549856	359055
419619	CROSS	II*	549834	358958
420233	CLOCK TOWER	II	549810	358955
419611	NO 36 AND ANGLIA BUILDING SOCIETY	II	549788	358944
419617	5 HIGH STREET	II	549788	358893
419618	6,7 HIGH STREET	II	549788	358880
420248	MAGDALEN COLLEGE SCHOOL, NOW LIBRARY	I	549893	358765
420463	PIGEONCOTE EAST OF MERRIFIELD'S FARMHOUSE	II	550847	358754
420256	CHURCH OF ALL SAINTS	II	549712	358689
420461	CHURCH OF ST MARY	II*	547111	358672
420259	11 STATION ROAD	II	549573	358664
420462	CROSS 9 METRES SOUTH OF NAVE OF CHURCH OF ST MARY	II	547113	358653
420243	SALEM BRIDGE WINDMILL WITH ATTACHED MILL BUILDING	II	549540	358637
420262	7 AND 9 STATION ROAD	II	549565	358636
420456	5 STATION ROAD	II	549548	358624
420457	1 AND 3 STATION ROAD	II	549544	358616
420465	HORSE ENGINE	II	549349	358573
419600	OUTBUILDING TO REAR OF BRIDGE HOUSE	II	549600	358562
419598	BRIDGE HOUSE	II	549592	358548
449411	THE OLD VICARAGE	II	549091	358524
420586	WINDMILL AT MILL GARAGE	II	549038	358131
420678	STANTON HOUSE	II	549521	357840
420464	PEPPERTHORNE HALL	II	548319	357244
420460	TOFT HOUSE FARMHOUSE	II	549270	357213
418916	HOYLE'S WINDMILL	II	548067	356796
418920	ASH TREE FARMHOUSE	II	547697	356512
418919	BRIDGE FARMHOUSE	II	547149	356257
418917	THE COTTAGE (TO THE EAST OF AVENUE FARMHOUSE)	II	545944	355867
418922	METHODIST CHAPEL	II*	547186	355762
418912	OLD SUNDAY SCHOOLHOUSE TO REAR OF VICARAGE COTTAGE	П	546013	355420
418911	THE VICARAGE	II	546010	355395
418915	LAMPSTAND 3 METRES TO THE SOUTH OF THE	II	546059	355374

ID	NAME/DESCRIPTION	GRADE	EASTING	NORTHING
	CHURCH OF ALL SAINT			
418914	CROSS	1	548102	355223
418918	FOX HOUSE	II	547242	354517
192041	HIGH TOFT FARMHOUSE	II	545070	352420
192036	MILE POST, NORTH EAST OF JUDE GATE	II	544764	352417
192042	LOWTOFT FARMHOUSE	II	544993	352123
192040	TOFT MILL	II	544289	351595
192037	MILE POST, NORTH OF GYPSY LANE	II	543465	351344
192038	METHODIST CHURCH	II	543253	351252
192039	WRANGLE MILL	II	543956	351123
192035	OLD VICARAGE	II*	542518	350914
192034	SUNDIAL IN SOUTH SIDE OF CHURCHYARD OF CHURCH OF ST MARY AND ST NICHOLAS	I	542480	350818
469434	MILEPOST AT NGR 423508	II	542300	350800
192017	LYCHGATE	II	540767	350307
192016	CHURCH OF ST MARY	II	540744	350281
192027	CHURCH END COTTAGE	II	540906	349937
192028	BRICK COTTAGE	II	543407	349937
408987	MOULTON CHANTRY HOUSE	II	539737	349313
192023	GREEN FARMHOUSE	II	542925	349203
192026	MILE POST NEAR HERONSHAW HALL	II	540353	349183
192014	HERONSHAW HALL	II	540248	349113
192011	HERONSHAW COTTAGE	11	540315	349042
192010	THE COTTAGE	II	541809	348692
192013	MILE POST IN CENTRE OF VILLAGE	II	540075	347677
191916	THE LIMES	II	539892	346655
191919	PURRIL'S ALMSHOUSES	II	539738	346566
191918	GRAVESTONE 1 PACE SOUTH OF SOUTH AISLE, 4 PACES FROM EAST END IN CHURCHYARD OF CHURCH OF ALL SAINTS	II	539705	346502
191958	MASTIN'S BRIDGE	II	534781	346407
191920	BAY HALL	II*	539370	346387
191915	THE OLD RECTORY	II	540773	346249
191991	BAKERS BRIDGE	II	536225	345944
191935	COTTAGE AT TF 379459	II	537900	345900
191931	STABLE BLOCK TO MILL FARM	II	538430	345842
191930	MILL FARMHOUSE	II	538416	345819
191929	MILE POST, WEST OF JUNCTION WITH MILL LANE	II	538285	345722
191932	BUTTERWICK MILL	II	538533	345503
486483	138 SPILSBY ROAD	II	533668	345141
486368	68 HORNCASTLE ROAD	II	533010	345134
486482	134 AND 136 SPILSBY ROAD	II	533655	345126
486481	132 SPILSBY ROAD	II	533639	345102
192008	MILEPOST WEST OF CHURCH END ROAD	II	536913	345089
191956	MILEPOST ON A52 SOUTH SIDE, 100 YARDS EAST OF ROCHFORD TOWER LANE	II	535248	345058
191926	37 BRAND END ROAD	II	538547	345041
486532	HOSPITAL BRIDGE	II	533117	344925

ID	NAME/DESCRIPTION	GRADE	EASTING	NORTHING
486540	WITHAM TAVERN PUBLIC HOUSE	II	531921	344915
486543	50 WITHAM BANK WEST	II	531921	344914
486531	30-39 WILLOUGHBY ROAD	II	533144	344902
486542	NUMBER 48 AND RAILINGS	II	531933	344899
191994	HOUSE NEXT SOUTH OF FREISTON HALL	II	537114	344899
486480	TRINITY HOUSE	II	533453	344886
486479	76-82 SPILSBY ROAD	II	533419	344855
191928	THE OLD BREWHOUSE	II	538702	344846
479732	NUMBER 44 AND RAILINGS	DL	531983	344845
486478	72 AND 74 BOSTON	II	533402	344840
486477	68 AND 70 SPILSBY ROAD	II	533390	344829
486367	24 HORNCASTLE ROAD	II	533084	344807
486541	NUMBER 38 AND RAILINGS	II	532028	344800
486485	CHURCH OF THE HOLY TRINITY	II	533350	344775
486366	14, 15 AND 16 HORNCASTLE ROAD	II	533101	344770
486534	MAUD FOSTER WINDMILL AND GRANARY	I	533172	344754
486537	13 WITHAM BANK	II	532218	344739
486369	THE KING'S ARMS	II	533107	344737
486536	NUMBER 11 AND SCREEN AND GATE AND PIERS	II	532225	344728
191933	OLD SCHOOL	II	538377	344701
486530	4–12 WILLOUGHBY ROAD	II	533156	344664
486529	3 WILLOUGHBY ROAD	II	533159	344650
486533	MAUD FOSTER DRAIN AND WALLS AND STEPS AND RAILINGS	II	533129	344645
486298	BARGATE BRIDGE	II	533156	344560
486525	84, 86 AND 88 WIDE BARGATE	II	533098	344541
486538	GRAND SLUICE RAILWAY BRIDGE	II	532348	344540
486526	90 AND 90A WIDE BARGATE	II	533110	344539
191949	ROCHFORD TOWER HOUSE	II	535079	344510
486517	THE GEORGIANS	II	533045	344506
486524	BARGATE LODGE HOUSE	II	533128	344506
486488	THE BARGE INN	II	532464	344505
486539	GRAND SLUICE AND BRIDGE AND LIGHTS	II	532378	344503
191948	ROCHFORD TOWER	1	535096	344496
486516	THE RED COW AND GATE PIERS	II	533025	344485
486523	71 WIDE BARGATE	II	533135	344478
486522	HOLLAND HOUSE	II	533120	344477
486494	4 UNION STREET	II	532534	344476
486515	44 AND 46 WIDE BARGATE	II	533020	344474
486493	2 UNION PLACE	II	532522	344470
486514	40 AND 42 WIDE BARGATE	II	533014	344468
486528	WAREHOUSE	II	533121	344456
486548	14 WITHAM PLACE	II	532528	344440
486521	65 AND 67 WIDE BARGATE	II	533127	344440
192001	THE GRANGE	II	537286	344440
486490	17 TOWER ROAD	II	533386	344438
486547	13 WITHAM PLACE	II	532530	344432

ID	NAME/DESCRIPTION	GRADE	EASTING	NORTHING
486520	63 WIDE BARGATE	II	533134	344428
486546	11, 11A AND 12 WITHAM PLACE	II	532538	344420
191934	PINCHBECK HOUSE	II	538580	344420
486550	CARPENTERS ARMS PUBLIC HOUSE	II	532602	344416
486549	14 WITHAM STREET	II	532593	344408
486545	6-10 WITHAM PLACE	II	532549	344404
486519	53 AND 55WIDE BARGATE	II	533094	344391
486437	CENTENARY METHODIST CHURCH AND ATTACHED CHURCH HALL	II*	532772	344382
486510	24 AND 26 WIDE BARGATE	II	532940	344381
486544	1, 2 AND 3 WITHAM PLACE	II	532569	344368
486508	22 WIDE BARGATE	II	532924	344367
486507	TRUSTEE SAVINGS BANK	II	532909	344363
486512	31 WIDE BARGATE	II	532994	344349
486513	33 WIDE BARGATE	II	533009	344348
486527	WAR MEMORIAL	II	532951	344346
486504	CENTRAL POST OFFICE	II	532884	344345
486511	27 AND 29 WIDE BARGATE	II	532989	344337
486436	NUMBERS 47 AND 49 AND ATTACHED WALL	II	532615	344335
486434	7 RED LION STREET	II	532736	344334
486418	6 PEN STREET	II	533064	344333
486505	3 TELEPHONE KIOSKS OUTSIDE NUMBER 18	II	532892	344330
486503	14 WIDE BARGATE	II	532876	344324
486435	36 RED LION STREET	II	532624	344322
486509	23 AND 25 WIDE BARGATE	II	532981	344321
486506	19 AND 21 WIDE BARGATE	II	532967	344319
486561	33 WORMGATE	II	532635	344313
486419	13 PEN STREET	II	533042	344313
486499	4 WIDE BARGATE	II	532853	344307
486560	31 WORMGATE	II	532636	344305
486420	15 AND 17 PEN STREET	II	533056	344302
486324	2, 4 AND 6 GROVE STREET WEST	II	533096	344302
486559	29 WORMGATE	II	532639	344300
486421	16 PEN STREET	II	533078	344296
486502	11 WIDE BARGATE	II	532902	344292
486558	23, 25 AND 27 WORMGATE	II	532644	344288
486501	9 WIDE BARGATE	II	532896	344285
486500	5 AND 7 WIDE BARGATE	II	532889	344283
486556	19 AND 19A WORMGATE	II	532652	344281
486422	23 AND 25 PEN STREET	II	533061	344278
486498	1 WIDE BARGATE	II	532880	344276
486555	15 AND 17 WORMGATE	II	532656	344274
486557	20 AND 20A WORMGATE	II	532634	344273
486487	23 STRAIT BARGATE	II	532864	344265
486306	THE MAGISTRATES COURT	II	532714	344262
486554	12-18 WORMGATE	II	532644	344255
486423	31 AND 33 PEN STREET	II	533075	344253

ID	NAME/DESCRIPTION	GRADE	EASTING	NORTHING
486553	10 WORMGATE	II	532649	344247
486424	35 PEN STREET	II	533073	344244
486552	GOODBARNS YARD PUBLIC HOUSE	II	532651	344234
486425	37 PEN STREET	II	533085	344231
486551	CHURCH HOUSE	II	532664	344218
486307	WALL TO THE FORECOURT OF MAGISTRATES COURT	II	532708	344217
486426	42 PEN STREET	II	533109	344214
486427	44 PEN STREET	II	533112	344209
486412	60 MARKET PLACE	II	532780	344201
486409	BARCLAYS BANK	II	532753	344196
486429	3, 4 AND 4A PETTICOAT LANE	II	532824	344194
486428	51 AND 53 PEN STREET	II	533099	344190
486411	57 AND 58 MARKET PLACE	ll ll	532780	344189
486410	53 AND 54 MARKET PLACE	ll II	532765	344187
486417	OLD PESCOD HALL	II	532897	344186
486415	3 STONE PIERS ADJACENT TO STATUE OF HERBERT INGRAM	II	532764	344167
486414	STATUE OF HERBERT INGRAM	II	532749	344166
486491	1 TOWER STREET	II	532574	344158
486370	IRBY HOUSE	II	532575	344147
486408	LLOYDS BANK	II	532726	344146
486322	112 FREISTON ROAD	II	533619	344145
486387	12 AND 14 MAIN RIDGE	II	532970	344138
486386	6 MAIN RIDGE	II	532952	344137
486303	5 CHURCH CLOSE	II	532701	344136
486302	3 CHURCH CLOSE	II	532712	344136
486385	2 AND 4 MAIN RIDGE	II	532944	344135
486304	7 CHURCH CLOSE	II	532695	344133
486430	1 AND 2 PUMP SQUARE	II	532908	344130
486407	45-50 MARKET PLACE	II	532748	344126
486431	3 AND 4 PUMP SQUARE	II	532926	344126
486314	23 CHURCH STREET	II	532691	344125
486389	15 MARKET PLACE	II	532807	344125
486390	16 MARKET PLACE	II	532804	344119
486388	FREEMASONS' HALL	*	532974	344116
486315	30, 30A AND 30B CHURCH STREET	II	532676	344114
486432	5 AND 6 PUMP SQUARE	II	532938	344114
486406	43 AND 44 MARKET PLACE	II	532755	344109
486317	9 DOLPHIN LANE	II	532831	344106
486405	42A AND 42 MARKET PLACE	II	532757	344101
486391	18 MARKET STREET	II	532803	344101
486311	9 AND 11 CHURCH STREET	II	532721	344099
486313	14 CHURCH STREET	II	532705	344098
486392	19 MARKET PLACE	II	532809	344095
486433	7-10 PUMP SQUARE	II	532934	344094
486310	7 CHURCH STREET	II	532726	344092
486312	10 AND 12 CHURCH STREET	II	532708	344090

ID	NAME/DESCRIPTION	GRADE	EASTING	NORTHING
486404	41, 41A AND 41B MARKET PLACE	II	532758	344090
486393	20 MARKET PLACE	II	532810	344090
486486	WAREHOUSE	II	532868	344085
486308	3 CHURCH STREET	II	532735	344082
486413	MARTHA'S VINEYARD	II	532744	344081
486309	THE BRITANNIA PUBLIC HOUSE	II	532714	344078
486394	22 MARKET PLACE	II	532814	344075
486323	BONDED WAREHOUSE	II	532872	344075
486395	THE STILL PUBLIC HOUSE	II	532818	344069
486396	24 MARKET PLACE	II	532821	344062
192003	FREISTON BRIDGE	II	536768	344061
486416	THE ASSEMBLY ROOMS	II*	532748	344055
486447	29, 31 AND 33 SLEAFORD ROAD	II	532112	344053
486403	3 TELEPHONE BOXES OUTSIDE THE EXCHANGE BUILDINGS	II	532791	344037
486397	27 AND 28 MARKET PLACE	II	532831	344036
486402	EXCHANGE BUILDINGS	II*	532786	344030
486398	29 MARKET PLACE	II	532836	344030
486365	TOWN BRIDGE	II	532755	344028
486364	THE WHITE HART HOTEL	II	532702	344023
486438	6 AND 8 SIBSEY LANE	II	532899	344017
486401	35 MARKET PLACE	II	532803	344015
486362	DRINKING FOUNTAIN	II	532733	344009
486446	5 SLEAFORD ROAD	II	532203	344008
486400	NUMBER 34 AND WAREHOUSE	II	532809	344006
486460	SHODFRIARS HALL	II*	532858	344000
486399	32 AND 33 MARKET PLACE	II	532820	343998
486363	THE MIDLAND BANK	II	532715	343996
486461	PILGRIM HOUSE	II	532852	343977
486325	13 HIGH STREET	II	532734	343975
486326	15 HIGH STREET	II	532737	343969
486462	10 SOUTH STREET	II	532849	343966
486316	SHIP TAVERN	II	532867	343963
486463	THE CUSTOMS HOUSE	II	532849	343957
486299	7-15 BRIDGE STREET	II	532714	343951
486476	UNITARIAN CHURCH	II	532964	343951
486448	WEST STREET JUNCTION BOX	II	532236	343948
486464	14 AND 16 SOUTH STREET	II	532849	343946
486328	19 HIGH STREET	II	532740	343943
486465	18 SOUTH STREET	II	532852	343940
486300	19 BRIDGE STREET	II	532697	343938
486329	21 HIGH STREET	II	532739	343937
486327	16A, 18 AND 20 HIGH STREET	II	532759	343937
486301	21 AND 23 BRIDGE STREET	II	532693	343933
486468	PILGRIM MANSIONS	II	532852	343930
486330	23 AND 25 HIGH STREET	II	532740	343927
486475	BLACKFRIARS ARTS CENTRE	II*	532896	343921

ID	NAME/DESCRIPTION	GRADE	EASTING	NORTHING
486492	FOGARTY FEATHERS	II	532461	343919
486474	3-9 SPAIN LANE	II*	532859	343917
486466	20 AND 22 SOUTH STREET	II	532841	343916
486332	27 HIGH STREET	II	532737	343915
486497	30 WEST STREET	II	532657	343914
486496	24, 26 AND 28 WEST STREET	II	532668	343912
486331	26, 28 AND 30 HIGH STREET	II	532755	343910
486495	18, 20 AND 22 WEST STREET	II	532680	343909
486473	1-12 SPAIN COURT	II.	532898	343901
486333	32 HIGH STREET	II.	532753	343900
486470	THE SAM NEWSON MUSIC CENTRE	II	532818	343897
486467	24, 26 AND 28 SOUTH STREET	II	532840	343897
486334	33 HIGH STREET	II	532730	343891
486335	35 HIGH STREET	II	532728	343885
486336	36 AND 38 HIGH STREET	II.	532752	343884
486456	MAGNET TAVERN	II	532823	343879
486337	42 HIGH STREET	II	532748	343876
486457	FYDELL HOUSE AND WALL AND RAILINGS AND 2 URNS	I	532855	343876
486458	HAVEN HOUSE	II	532800	343868
486338	THE GOLDEN LION PUBLIC HOUSE	II	532746	343862
486459	JOHNSON'S WAREHOUSE	II	532801	343849
486341	50 HIGH STREET	II	532743	343845
486339	47 HIGH STREET	II	532723	343833
486340	49 HIGH STREET	II	532721	343824
486342	51 AND 51A HIGH STREET	II	532723	343818
486452	4 SOUTH SQUARE	II	532851	343814
486453	5 SOUTH SQUARE	II*	532854	343803
191996	CROSS SHAFT IN CHURCHYARD OF CHURCH OF ST JAMES	II	537624	343795
486454	GREYFRIARS	II	532868	343750
486343	61 HIGH STREET	II	532718	343745
486455	7 SOUTH SQUARE	II	532869	343740
191998	STABLES AT THE PRIORY	II	537719	343727
486449	OLD SCHOOL HOUSE	II.	532888	343721
486451	BOSTON GRAMMAR SCHOOL	II.	532956	343721
486344	76 HIGH STREET	II	532730	343694
191997	THE PRIORY	11*	537749	343693
486450	QUAYSIDE	II	532919	343675
486371	LAMP STANDARD	II	532636	343674
486346	84 HIGH STREET	II	532723	343656
486347	88 AND 90 HIGH STREET	II	532727	343640
486443	HUSSEY TOWER	II*	533086	343635
486360	BAPTIST CHAPEL AND SCHOOLROOM	II.	532763	343613
486361	MEMORIAL IN BAPTIST CHAPEL FORECOURT	II	532742	343609
486345	83, 85 AND 87 HIGH STREET	II	532712	343606
486348	89 AND 91 HIGH STREET	II	532720	343592
486350	THE ROBIN HOOD PUBLIC HOUSE	II	532738	343592

ID	NAME/DESCRIPTION	GRADE	EASTING	NORTHING
486349	93 HIGH STREET	II	532719	343582
486353	110 HIGH STREET	II	532739	343571
486439	2 AND 4 SKIRBECK ROAD	II	532995	343570
486354	114 HIGH STREET	II	532748	343546
486355	116 HIGH STREET	*	532748	343534
486351	107 HIGH STREET	II	532723	343527
486440	ST JOHN'S PLACE	II	533053	343526
486472	1-9 SOUTH TERRACE	II	532950	343523
486352	109 HIGH STREET	II	532724	343521
192009	WHITELOAF HALL	II	538627	343487
486357	118A, 120 AND 122 HIGH STREET	*	532742	343486
486356	117A HIGH STREET	II	532717	343465
486359	124-136 HIGH STREET	*	532737	343454
486358	119-125 HIGH STREET	II	532702	343424
486441	CONWAY HOUSE	II	533273	343416
486445	WALL AND GATEWAY TO ST JOHN'S BUILDINGS	II	533262	343387
486444	ST JOHNS BUILDINGS	II	533244	343355
486442	86 AND 88 SKIRBECK ROAD	II	533370	343348
486372	2 AND 3 LONDON ROAD	II	532659	343345
486373	4 LONDON ROAD	II	532659	343330
486374	SILTSIDE WAREHOUSE	II	532654	343317
486318	NUMBERS 2-10 AND ATTACHED GARDEN WALL	II	533512	343300
486375	THE SHIP INN	II	532646	343295
191957	OLD FEVER HOSPITAL	II	534485	343253
486376	10 LONDON ROAD	II	532633	343240
486377	12 LONDON ROAD	II	532628	343225
486319	80-86 FISHTOFT	II	533826	343185
486378	PLAQUE ATTACHED TO NUMBER 21 (21 NOT INCLUDED)	II	532626	343166
486321	SKIRBECK HALL	II	533744	343159
486320	PARISH CHURCH OF ST NICHOLAS	*	533789	343104
486382	SWING BRIDGE	II	532680	343077
486535	MAUD FOSTER SLUICE	II	533538	343074
486383	LONDON ROAD GATEHOUSE AND SIGNALS CABIN	II	532642	343066
191992	FREISTON MILL	II	539035	342799
191999	COUPLEDYKE HALL	II	538054	342785
192002	CLAMP GATE BRIDGE	DL	536865	342758
486381	ST THOMAS CHURCH	II	532456	342683
191940	CHURCHYARD WALL, WEST SIDE, TO CHURCH OF ST GUTHLAC	II	536392	342548
191939	2 GRAVESTONES 9 PACES SOUTH OF PORCH OF CHURCH OF ST GUTHLAC	II	536449	342528
192007	MARINE HOTEL	II	539734	342475
486379	126 LONDON ROAD	II	532280	342412
192000	PEACHY HOUSE	II	538060	342399
486384	WEST SKIRBECK HOUSE	II	531869	342348
191941	MANOR HOUSE CLUB	II	536427	342321

ID	NAME/DESCRIPTION	GRADE	EASTING	NORTHING
192006	PLUMMERS HOTEL	II	539661	342310
192005	MILL PIT FARM	II	538032	342186
486380	NUMBER 179 AND GATEWAY	II	531892	342112
192004	MIRAMAR HOUSE	II	538667	341546
480797	SLIPPERY GOWT SLUICE	II	534121	341387
192046	MILESTONE BESIDE WORTLEY'S LANE	l II	531568	341224
192045	WYBERTON PARK	ll*	532830	340730
192047	CRAWFORD'S FARMHOUSE	II	534837	340243
191943	HOBHOLE SLUICE	II	536450	339940
191971	MILESTONE NORTH OF WEST END ROAD JUNCTION	II	530715	339842
191978	BARN, CONSERVATORY, WALLS AND GATEWAY AT FRAMPTON HALL	II	532527	339387
191977	WALLS AND STABLE BLOCK TO FRAMPTON HALL	II	532552	339364
191975	FRAMPTON HALL	II*	532516	339352
191979	GARDEN WALL, ARCHWAYS AND GARDEN HOUSE	II	532468	339350
191976	GATES, SCREEN, PIERS AND WALL TO FRAMPTON HALL	*	532529	339334
191961	THE BEECHES	II	532041	339278
191962	COACH HOUSE AND STABLE BLOCK AT THE BEECHES	II	532045	339268
191974	GATEPIERS TO FRAMPTON HALL	II	532387	339242
191973	PARK COTTAGES	II	532359	339237
191981	GARAGE AT MANOR HOUSE	II	532642	339224
191982	CHURCH VIEW COTTAGES	II	532720	339223
191980	MANOR HOUSE	II	532615	339220
191984	THATCHED COTTAGE	II	532416	339218
191972	MEMORIAL COTTAGE	II	532306	339215
191986	MOUNTING BLOCK AND CHURCHYARD WALL AT CHURCH OF ST MARY	II	532544	339201
191966	COTTON HALL AND GARDEN WALL	II	533319	339190
191967	STABLES TO COTTON HALL	II	533341	339178
191987	GROUP OF 5 TABLE TOMBS AT CHURCH OF ST MARY 10 METRES NORTH EAST OF CHANCEL	II	532611	339170
191983	HUNWELL HOUSE	II*	532140	339106
191968	ROADS FARMHOUSE	II	535066	338910
191963	PIGEONCOTE AT PARKS FARM	II	531816	338906
192109	STATUE TO WILLIAM DENNIS, IN FRONT OF KIRTON TOWN HALL	II	530744	338458
192101	KIRTON HOUSE	II	530296	338089
192103	GATES TO NUMBER 96	II	530191	338044
192102	96 LONDON ROAD	II	530205	338024
192104	THE COTTAGE	II	529931	337917
192105	BLOSSOM HALL	II	533005	337617
192106	IVY HOUSE	II	533394	337294
192117	MILESTONE BY STRUGGS HILL	II	529270	337207
192123	STRUGGS HILL FARMHOUSE	II	529360	337198
192115	CHAPEL HOUSE	II	528641	336088
192116	MILESTONE (SOUTH OF TUDOR LODGE)	II	528555	335880
192056	DEAN'S FARMHOUSE	II	530276	335880

ID	NAME/DESCRIPTION	GRADE	EASTING	NORTHING
192057	FARM BUILDINGS AND MOUNTING BLOCK AT DEAN'S FARM	Ш	530252	335859
192118	THATCHED COTTAGE	II	528187	335648
192120	THE GEORGIAN HOUSE	II	528507	335508
192121	OUTBUILDINGS TO GEORGIAN HOUSE	II	528508	335494
192122	LODGE	II	528543	335424
192060	TRAP HOUSE AT WOODLANDS FARM	II	531840	335274
192059	THE WOODLANDS FARMHOUSE	II	531809	335246
192055	SOUTH COTTAGE, VILLAGE HALL AND CHURCH VIEW COTTAGE AND GARDEN WALL	II	529112	335167
192061	MANOR HOUSE	II	530038	334279
192058	MILEPOST, EAST OF WASTE GREEN LANE	II	530671	333451
192080	THE VICARAGE	II	531591	333368
192082	CHURCH OF ALL SAINTS	II	531508	333335
192083	MIDDLECOTT'S HOSPITAL	II	532164	332935
192081	MILE POST (NORTH OF GRAVES FARM)	II	531645	332650
192084	SUFFOLK HOUSE	II	532078	332398
198031	LEADEN HALL	II	535633	331826
198021	STABLE BLOCK AT CHRISTIE FARMHOUSE	II	539089	331576
198020	CHRISTIE FARMHOUSE	II	539090	331543
505176	WAR MEMORIAL AT HOLBEACH ST MARK'S	II	537233	331284
198073	THE FARMHOUSE (170 METRES SOUTH-WEST OF LANDELL HOUSE)	II	533190	331004
486723	DAWSMERE HOUSE	II	544848	330914
198093	WRAGGMARSH HOUSE FARMHOUSE	II	529893	330434
198094	PIGEONCOTE TO THE SOUTH OF WRAGGMARSH HOUSE	II	529880	330371
198058	THE FARMHOUSE (AT RH SCRIMWSHAW AND SONS)	II	532468	330141
505175	War memorial in the churchyard of Christ Church, Gedney Dawsmere		544227	330140
197852	WILES FARMHOUSE	Ш	543285	330073
197854	NOFOLK HOUSE	Ш	544037	328697
198100	WHAPLODE MANOR HOUSE	Ш	533989	327702
198072	METHODIST CHAPEL	II	532200	327545
198107	PIPEWELL MANOR HOUSE	II	534179	326956
198039	TEDDINGTON MANOR HOUSE	II	534756	326833
197911	BARWELLS COTTAGE & HOUSE	II	543611	326364
197932	WEST LIGHTHOUSE ON BANK OF RIVER NENE	II*	549116	325750
197927	EAST LIGHTHOUSE ON BANK OF BANK OF NENE	11*	549310	325717
197916	STABLE BLOCK AT LUTTON HOUSE	Ш	543340	325594
197914	WALL TO PERIMETER OF CHURCH YARD OF CHURCH OF ST NICHOLAS	II	543311	325590
197915	LUTTON HOUSE	II	543350	325575
197913	CHURCH OF ST NICHOLAS	I	543305	325559
197928	CURLEW LODGE	II	548437	324593
197919	MONMOUTH HOUSE	II	544298	324464
197918	SNEATHS MILL	I	543584	324299

ID	NAME/DESCRIPTION	GRADE	EASTING	NORTHING
197929	MILESTONE	II	546242	321924
197925	64, 66 AND 68 BRIDGE ROAD	11	547951	321229
197921	CHURCH OF ST MATTHEW	II	547869	321204
197924	NEW INN	II	548028	321197
197923	8 AND 10 BRIDGE ROAD	II	548150	321145
197920	NUMBER 27, THE PARK	II	547988	321132
197922	BRIDGE HOUSE WEST	П	548175	321075
197963	K6 TELEPHONE KIOSK 20 METRES NORTH OF CROSS KEYS BRIDGE	II	548283	321036
197930	CROSS KEYS BRIDGE (FORMERLY INCLUDING HYDRAULIC ENGINE HOUSE)	II*	548217	321030
197931	HYDRAULIC ENGINE HOUSE	II*	548006	320902

Intentionally blank page.

ANNEX A3Risk Gazetteer

PDZ	Threat	ID	Description	Issue Associated with Feature	Affect policy?	Benefits Why is issue important	Scale	Issue Type / Theme	Who are the beneficiaries ?	What could effect its value?	Is there enough of this benefit?	Potential for substitution	Objective
1 E	rosion	MNF42626	Post medieval sea defence	In the event of encroachment of the sea and erosion, loss of historic site.	No	Historical value	Local	Н	Broader society	Coastal erosion		No	Minimise disturbance from coastal management measures and protect from loss where sustainable.
1 E	rosion	MNF45949	Post medieval sea defence bank	In the event of encroachment of the sea and erosion, loss of historic site.	No	Historical value	Local	Н	Broader society	Coastal erosion		No	Minimise disturbance from coastal management measures and protect from loss where sustainable.
1 E	rosion	MNF45946	Undated possible sea defence wall	In the event of encroachment of the sea and erosion, loss of historic site.	No	Historical value	Local	Н	Broader society	Coastal erosion		No	Minimise disturbance from coastal management measures and protect from loss where sustainable.
1 E	rosion	MNF45948	Undated or post medieval possible sea defence bank	In the event of encroachment of the sea and erosion, loss of historic site.	No	Historical value	Local	Н	Broader society	Coastal erosion		No	Minimise disturbance from coastal management measures and protect from loss where sustainable.
1 E	rosion	MNF45951	Post medieval sea defences	In the event of encroachment of the sea and erosion, loss of historic site.	No	Historical value	Local	Н	Broader society	Coastal erosion		No	Minimise disturbance from coastal management measures and protect from loss where sustainable.
1 E	rosion	MNF45950	Undated possible boundary marker or sea defence bank	In the event of encroachment of the sea and erosion, loss of historic site.	No	Historical value	Local	Н	Broader society	Coastal erosion		No	Minimise disturbance from coastal management measures and protect from loss where sustainable.
1 E	rosion	MNF42991	Probable 19th century sea defence bank	In the event of encroachment of the sea and erosion, loss of historic site.	No	Historical value	Local	Н	Broader society	Coastal erosion		No	Minimise disturbance from coastal management measures and protect from loss where sustainable.
1 F	looding	MNF42617	Site of 19th century mission church	In the event of increased coastal flooding, potential deterioration to the site/structure.	No	Historical value	Local	н	Broader society	Extreme coastal flooding		No	Minimise disturbance from coastal management measures and protect from flooding where sustainable
1 F	looding	MNF12385	Porch House	In the event of increased coastal flooding, potential deterioration to the site/structure.	No	Historical value	Local	н	Broader society	Extreme coastal flooding		No	Minimise disturbance from coastal management measures and protect from flooding where sustainable
1 F	looding	MNF42655	Modern shipwrecks	In the event of increased coastal flooding, potential deterioration to the site/structure.	No	Historical value	Local	Н	Broader society	Extreme coastal flooding		No	Minimise disturbance from coastal management measures and protect from flooding where sustainable
1 F	looding	MNF32374	World War Two type 23b pillbox	In the event of increased coastal flooding, potential deterioration to the site/structure.	No	Historical value	Local (Group)	Н	Broader society	Extreme coastal flooding		No	Minimise disturbance from coastal management measures and protect from flooding where sustainable
1 F	looding	MNF22803	World War Two type 22 pillbox	In the event of increased coastal flooding, potential deterioration to the site/structure.	No	Historical value	Local (Group)	Н	Broader society	Extreme coastal flooding		No	Minimise disturbance from coastal management measures and protect from flooding where sustainable
1 F	looding	MNF22802	World War Two type 22 pillbox	In the event of increased coastal flooding, potential deterioration to the site/structure.	No	Historical value	Local (Group)	н	Broader society	Extreme coastal flooding		No	Minimise disturbance from coastal management measures and protect from flooding where sustainable
1 F	looding	MNF2187	The Sea Bank	In the event of increased coastal flooding, potential deterioration to the site/structure.	No	Historical value	Regional	Н	Broader society	Extreme coastal flooding		No	Minimise disturbance from coastal management measures and protect from flooding where sustainable
1 F	looding	MNF42598	Site of World War Two bombing range marker and building	In the event of increased coastal flooding, potential deterioration to the site/structure.	No	Historical value	Local	Н	Broader society	Extreme coastal flooding		No	Minimise disturbance from coastal management measures and protect from flooding where sustainable
1 F	looding	MNF13609	Site of World War decoy airfield for Sutton Bridge Airfield	In the event of increased coastal flooding, potential deterioration to the site/structure.	No	Historical value	Local	Н	Broader society	Extreme coastal flooding		No	Minimise disturbance from coastal management measures and protect from flooding where sustainable
1 F	looding	MNF42618	Earthwork and cropmark of post medieval sea bank	In the event of increased coastal flooding, potential deterioration to the site/structure.	No	Historical value	Local	Н	Broader society	Extreme coastal flooding		No	Minimise disturbance from coastal management measures and protect from flooding where sustainable
1 F	looding	MNF42596	Site of World War Two pillbox or strongpoint	In the event of increased coastal flooding, potential deterioration to the site/structure.	No	Historical value	Local	Н	Broader society	Extreme coastal flooding		No	Minimise disturbance from coastal management measures and protect from flooding where sustainable
1 F	looding	MNF42606	Cropmark of possible medieval saltern mound	In the event of increased coastal flooding, potential deterioration to the site/structure.	No	Historical value	National (Group)	Н	Broader society	Extreme coastal flooding		No	Minimise disturbance from coastal management measures and protect from flooding where sustainable
1 F	looding	MNF42604	Cropmark of undated but probably post medieval ring ditch	In the event of increased coastal flooding, potential deterioration to the site/structure.	No	Historical value	Local	Н	Broader society	Extreme coastal flooding		No	Minimise disturbance from coastal management measures and protect from flooding where sustainable
1 F	looding	MNF22998	Cropmarks of a probable medieval saltern mound	In the event of increased coastal flooding, potential deterioration to the site/structure.	No	Historical value	National (Group)	Н	Broader society	Extreme coastal flooding		No	Minimise disturbance from coastal management measures and protect from flooding where sustainable
1 F	looding	MNF42602	Cropmark of possible undated square enclosure	In the event of increased coastal flooding, potential deterioration to the site/structure.	No	Historical value	Local	н	Broader society	Extreme coastal flooding		No	Minimise disturbance from coastal management measures and protect from flooding where sustainable
1 F	looding	MNF16591	Possible ring ditch, undated curvilinear feature and saltern mound	In the event of increased coastal flooding, potential deterioration to the site/structure.	No	Historical value	National (Group)	Н	Broader society	Extreme coastal flooding		No	Minimise disturbance from coastal management measures and protect from flooding where sustainable
1 F	looding	MNF42619	Earthwork of post medieval sea bank	In the event of increased coastal flooding, potential deterioration to the site/structure.	No	Historical value	Local	н	Broader society	Extreme coastal flooding		No	Minimise disturbance from coastal management measures and protect from flooding where sustainable
1 F	looding	MNF42610	Cropmarks of possible undated saltern mounds	In the event of increased coastal flooding, potential deterioration to the site/structure.	No	Historical value	National (Group)	Н	Broader society	Extreme coastal flooding		No	Minimise disturbance from coastal management measures and protect from flooding where sustainable
1 F	looding	MNF42594	Cropmark and earthwork of probable post medieval sea defence bank	In the event of increased coastal flooding, potential deterioration to the site/structure.	No	Historical value	Local	Н	Broader society	Extreme coastal flooding		No	Minimise disturbance from coastal management measures and protect from flooding where sustainable
1 F	looding	MNF42613	Cropmark of undated but possibly medieval saltern mound	In the event of increased coastal flooding, potential deterioration to the site/structure.	No	Historical value	National (Group)	Н	Broader society	Extreme coastal flooding		No	Minimise disturbance from coastal management measures and protect from flooding where sustainable
1 F	looding	MNF42597	Earthwork of probable late post medieval or modern linear feature	In the event of increased coastal flooding, potential deterioration to the site/structure.	No	Historical value	Local	Н	Broader society	Extreme coastal flooding		No	Minimise disturbance from coastal management measures and protect from flooding where sustainable
1 F	looding	MNF22496	Medieval saltern mound and pottery sherds	In the event of increased coastal flooding, potential deterioration to the site/structure.	No	Historical value	National (Group)	Н	Broader society	Extreme coastal flooding		No	Minimise disturbance from coastal management measures and protect from flooding where sustainable
1 F	looding	MNF42595	Earthwork of modern ring ditch with internal linear features	In the event of increased coastal flooding, potential deterioration to the site/structure.	No	Historical value	Local	Н	Broader society	Extreme coastal flooding		No	Minimise disturbance from coastal management measures and protect from flooding where sustainable
1 F	looding	MNF22495	Undated but probably medieval saltern mound	In the event of increased coastal flooding, potential deterioration to the site/structure.	No	Historical value	National (Group)	Н	Broader society	Extreme coastal flooding		No	Minimise disturbance from coastal management measures and protect from flooding where sustainable
1 F	looding	MNF42615	Cropmarks of a number of possible medieval saltern mounds	In the event of increased coastal flooding, potential deterioration to the site/structure.	No	Historical value	National (Group)	Н	Broader society	Extreme coastal flooding		No	Minimise disturbance from coastal management measures and protect from flooding where sustainable
1 F	looding	MNF42624	Undated or Saxon linear bank	In the event of increased coastal flooding, potential deterioration to the site/structure.	No	Historical value	Local	Н	Broader society	Extreme coastal flooding		No	Minimise disturbance from coastal management measures and protect from flooding where sustainable
1 F	looding	MNF42614	Cropmark of possible medieval saltern mound	In the event of increased coastal flooding, potential deterioration to the site/structure.	No	Historical value	National (Group)	Н	Broader society	Extreme coastal flooding		No	Minimise disturbance from coastal management measures and protect from flooding where sustainable
1 F	looding	MNF42620	Cropmarks of possible medieval saltern mounds and former saltmarsh channel	In the event of increased coastal flooding, potential deterioration to the site/structure.	No	Historical value	National (Group)	н	Broader society	Extreme coastal flooding		No	Minimise disturbance from coastal management measures and protect from flooding where sustainable
1 F	looding	MNF42623	Medieval salt works	In the event of increased coastal flooding, potential deterioration to the site/structure.	No	Historical value	National (Group)	Н	Broader society	Extreme coastal flooding		No	Minimise disturbance from coastal management measures and protect from flooding where sustainable
1 F	looding	MNF42628	Earthwork of probable post medieval linear road	In the event of increased coastal flooding, potential deterioration to the site/structure.	No	Historical value	Local	Н	Broader society	Extreme coastal flooding		No	Minimise disturbance from coastal management measures and protect from flooding where sustainable
1 F	looding	MNF2190	Possible site of undated house	In the event of increased coastal flooding, potential deterioration to the site/structure.	No	Historical value	Local	Н	Broader society	Extreme coastal flooding		No	Minimise disturbance from coastal management measures and protect from flooding where sustainable
1 F	looding	MNF42627	Earthworks of possible undated saltern mounds and pits	In the event of increased coastal flooding, potential deterioration to the site/structure.	No	Historical value	National (Group)	Н	Broader society	Extreme coastal flooding		No	Minimise disturbance from coastal management measures and protect from flooding where sustainable
1 F	looding	MNF42616	Medieval salt works	In the event of increased coastal flooding, potential deterioration to the site/structure.	No	Historical value	National (Group)	Н	Broader society	Extreme coastal flooding		No	Minimise disturbance from coastal management measures and protect from flooding where sustainable

PDZ Threat	ID	Description	Issue Associated with Feature	Affect policy?	Benefits Why is issue important	Scale	Issue Type / Theme	Who are the beneficiaries ?	What could effect its value?	Is there enough of this benefit?	Potential for substitution	Objective
1 Flooding	MNF2189	Multi-period finds and probable site of medieval building	In the event of increased coastal flooding, potential deterioration to the site/structure.	No	Historical value	Local	Н	Broader society	Extreme coastal flooding		No	Minimise disturbance from coastal management measures and protect from flooding where sustainable
1 Flooding	MNF42625	Earthwork of post medieval sea defence bank	In the event of increased coastal flooding, potential deterioration to the site/structure.	No	Historical value	Local	Н	Broader society	Extreme coastal flooding		No	Minimise disturbance from coastal management measures and protect from flooding where sustainable
1 Flooding	MNF23051	Late Saxon and medieval features and finds	In the event of increased coastal flooding, potential deterioration to the site/structure.	No	Historical value	Local	н	Broader society	Extreme coastal flooding		No	Minimise disturbance from coastal management measures and protect from flooding where sustainable
1 Flooding	MNF25792	World War Two 'Kings Lynn' coastal defence battery and rare battery observation post	In the event of increased coastal flooding, potential deterioration to the site/structure.	No	Historical value	Regional (Group)	н	Broader society	Extreme coastal flooding		No	Minimise disturbance from coastal management measures and protect from flooding where sustainable
1 Flooding	MNF42136	Undated ring ditch	In the event of increased coastal flooding, potential deterioration to the site/structure.	No	Historical value	Local	Н	Broader society	Extreme coastal flooding		No	Minimise disturbance from coastal management measures and protect from flooding where sustainable
1 Flooding	MNF42636	Site of World War Two military style buildings	In the event of increased coastal flooding, potential deterioration to the site/structure.	No	Historical value	Local	Н	Broader society	Extreme coastal flooding		No	Minimise disturbance from coastal management measures and protect from flooding where sustainable
1 Flooding	MNF42601	Post medieval sea defence	In the event of increased coastal flooding, potential deterioration to the site/structure.	No	Historical value	Local	Н	Broader society	Extreme coastal flooding		No	Minimise disturbance from coastal management measures and protect from flooding where sustainable
1 Flooding	MNF42635	Medieval salt works	In the event of increased coastal flooding, potential deterioration to the site/structure.	No	Historical value	National (Group)	Н	Broader society	Extreme coastal flooding		No	Minimise disturbance from coastal management measures and protect from flooding where sustainable
1 Flooding	MNF42634	Possible medieval salt works	In the event of increased coastal flooding, potential deterioration to the site/structure.	No	Historical value	National (Group)	Н	Broader society	Extreme coastal flooding		No	Minimise disturbance from coastal management measures and protect from flooding where sustainable
1 Flooding	MNF22308	Medieval pottery finds	In the event of increased coastal flooding, potential deterioration to the site/structure.	No	Historical value	Local	Н	Broader society	Extreme coastal flooding		No	Minimise disturbance from coastal management measures and protect from flooding where sustainable
1 Flooding	MNF42629	Undated or medieval ditches	In the event of increased coastal flooding, potential deterioration to the site/structure.	No	Historical value	Local	Н	Broader society	Extreme coastal flooding		No	Minimise disturbance from coastal management measures and protect from flooding where sustainable
1 Flooding	MNF22588	Medieval pottery finds	In the event of increased coastal flooding, potential deterioration to the site/structure.	No	Historical value	Local	Н	Broader society	Extreme coastal flooding		No	Minimise disturbance from coastal management measures and protect from flooding where sustainable
1 Flooding	MNF42631	Medieval salt works	In the event of increased coastal flooding, potential deterioration to the site/structure.	No	Historical value	National (Group)	н	Broader society	Extreme coastal flooding		No	Minimise disturbance from coastal management measures and protect from flooding where sustainable
1 Flooding	MNF42622	Undated bank and enclosure	In the event of increased coastal flooding, potential deterioration to the site/structure.	No	Historical value	Local	Н	Broader society	Extreme coastal flooding		No	Minimise disturbance from coastal management measures and protect from flooding where sustainable
1 Flooding	MNF42626	Post medieval sea defence	In the event of increased coastal flooding, potential deterioration to the site/structure.	No	Historical value	Local	Н	Broader society	Extreme coastal flooding		No	Minimise disturbance from coastal management measures and protect from flooding where sustainable
1 Flooding	MNF42632	Medieval salt works	In the event of increased coastal flooding, potential deterioration to the site/structure.	No	Historical value	National (Group)	н	Broader society	Extreme coastal flooding		No	Minimise disturbance from coastal management measures and protect from flooding where sustainable
1 Flooding	MNF2192	Maidenhouse deserted medieval port	In the event of increased coastal flooding, potential deterioration to the site/structure.	No	Historical value	Local	Н	Broader society	Extreme coastal flooding		No	Minimise disturbance from coastal management measures and protect from flooding where sustainable
1 Flooding	MNF45940	Undated salt working mounds	In the event of increased coastal flooding, potential deterioration to the site/structure.	No	Historical value	National (Group)	Н	Broader society	Extreme coastal flooding		No	Minimise disturbance from coastal management measures and protect from flooding where sustainable
1 Flooding	MNF42600	Possible medieval salt works	In the event of increased coastal flooding, potential deterioration to the site/structure.	No	Historical value	National (Group)	Н	Broader society	Extreme coastal flooding		No	Minimise disturbance from coastal management measures and protect from flooding where sustainable
1 Flooding	MNF46563	Undated post alignment	In the event of increased coastal flooding, potential deterioration to the site/structure.	No	Historical value	Local	Н	Broader society	Extreme coastal flooding		No	Minimise disturbance from coastal management measures and protect from flooding where sustainable
1 Flooding	MNF45942	Undated bank	In the event of increased coastal flooding, potential deterioration to the site/structure.	No	Historical value	Local	Н	Broader society	Extreme coastal flooding		No	Minimise disturbance from coastal management measures and protect from flooding where sustainable
1 Flooding	MNF45943	Post medieval quay or jetty	In the event of increased coastal flooding, potential deterioration to the site/structure.	No	Historical value	Local	Н	Broader society	Extreme coastal flooding		No	Minimise disturbance from coastal management measures and protect from flooding where sustainable
1 Flooding	MNF45944	Post medieval quay or jetty	In the event of increased coastal flooding, potential deterioration to the site/structure.	No	Historical value	Local	Н	Broader society	Extreme coastal flooding		No	Minimise disturbance from coastal management measures and protect from flooding where sustainable
1 Flooding	MNF45941	Undated jetty remains	In the event of increased coastal flooding, potential deterioration to the site/structure.	No	Historical value	Local	н	Broader society	Extreme coastal flooding		No	Minimise disturbance from coastal management measures and protect from flooding where sustainable
1 Flooding	MNF42630	Post medieval road	In the event of increased coastal flooding, potential deterioration to the site/structure.	No	Historical value	Local	Н	Broader society	Extreme coastal flooding		No	Minimise disturbance from coastal management measures and protect from flooding where sustainable
1 Flooding	MNF42743	Saxon or medieval salt works	In the event of increased coastal flooding, potential deterioration to the site/structure.	No	Historical value	National (Group)	н	Broader society	Extreme coastal flooding		No	Minimise disturbance from coastal management measures and protect from flooding where sustainable
1 Flooding	MNF22589	Undated mound	In the event of increased coastal flooding, potential deterioration to the site/structure.	No	Historical value	Local	Н	Broader society	Extreme coastal flooding		No	Minimise disturbance from coastal management measures and protect from flooding where sustainable
1 Flooding	MNF2188	Multi - period finds	In the event of increased coastal flooding, potential deterioration to the site/structure.	No	Historical value	Local	Н	Broader society	Extreme coastal flooding		No	Minimise disturbance from coastal management measures and protect from flooding where sustainable
1 Flooding	MNF16348	Site of post medieval windmill	In the event of increased coastal flooding, potential deterioration to the site/structure.	No	Historical value	Local	Н	Broader society	Extreme coastal flooding		No	Minimise disturbance from coastal management measures and protect from flooding where sustainable
1 Flooding	MNF42744	Saxon or medieval salt works	In the event of increased coastal flooding, potential deterioration to the site/structure.	No	Historical value	National (Group)	Н	Broader society	Extreme coastal flooding		No	Minimise disturbance from coastal management measures and protect from flooding where sustainable
1 Flooding	MNF20879	Possible saltworks	In the event of increased coastal flooding, potential deterioration to the site/structure.	No	Historical value	National (Group)	Н	Broader society	Extreme coastal flooding		No	Minimise disturbance from coastal management measures and protect from flooding where sustainable
1 Flooding	MNF3293	Site of medieval cross	In the event of increased coastal flooding, potential deterioration to the site/structure.	No	Historical value	Local	Н	Broader society	Extreme coastal flooding		No	Minimise disturbance from coastal management measures and protect from flooding where sustainable
1 Flooding	MNF42657	Probably medieval saltern mounds	In the event of increased coastal flooding, potential deterioration to the site/structure.	No	Historical value	National (Group)	Н	Broader society	Extreme coastal flooding		No	Minimise disturbance from coastal management measures and protect from flooding where sustainable
1 Flooding	MNF45949	Post medieval sea defence bank	In the event of increased coastal flooding, potential deterioration to the site/structure.	No	Historical value	Local	Н	Broader society	Extreme coastal flooding		No	Minimise disturbance from coastal management measures and protect from flooding where sustainable
1 Flooding	MNF45947	Undated post alignment	In the event of increased coastal flooding, potential deterioration to the site/structure.	No	Historical value	Local	Н	Broader society	Extreme coastal flooding		No	Minimise disturbance from coastal management measures and protect from flooding where sustainable
1 Flooding	MNF45952	Post medieval sea defences	In the event of increased coastal flooding, potential deterioration to the site/structure.	No	Historical value	Local	Н	Broader society	Extreme coastal flooding		No	Minimise disturbance from coastal management measures and protect from flooding where sustainable
1 Flooding	MNF42740	Undated possible enclosures, linear bank and ditch	In the event of increased coastal flooding, potential deterioration to the site/structure.	No	Historical value	Local	Н	Broader society	Extreme coastal flooding		No	Minimise disturbance from coastal management measures and protect from flooding where sustainable
1 Flooding	MNF42737	Possible medieval saltern mound	In the event of increased coastal flooding, potential deterioration to the site/structure.	No	Historical value	National (Group)	Н	Broader society	Extreme coastal flooding		No	Minimise disturbance from coastal management measures and protect from flooding where sustainable
1 Flooding	MNF42658	Post medieval sea defence	In the event of increased coastal flooding, potential deterioration to the site/structure.	No	Historical value	Local	Н	Broader society	Extreme coastal flooding		No	Minimise disturbance from coastal management measures and protect from flooding where sustainable
1 Flooding	MNF42738	Possible undated sea defence	In the event of increased coastal flooding, potential deterioration to the site/structure.	No	Historical value	Local	Н	Broader society	Extreme coastal flooding		No	Minimise disturbance from coastal management measures and protect from flooding where sustainable

PDZ	Threat	ID	Description	Issue Associated with Feature	Affect policy?	Benefits Why is issue important	Scale	Issue Type / Theme	Who are the beneficiaries ?	What could effect its value?	Is there enough of this benefit?	Potential for substitution	Objective
1 F	looding	MNF45963	Undated sea/flood defences	In the event of increased coastal flooding, potential deterioration to the site/structure.	No	Historical value	Local	Н	Broader society	Extreme coastal flooding		No	Minimise disturbance from coastal management measures and protect from flooding where sustainable
1 F	looding	MNF42661	Undated enclosure	In the event of increased coastal flooding, potential deterioration to the site/structure.	No	Historical value	Local	Н	Broader society	Extreme coastal flooding		No	Minimise disturbance from coastal management measures and protect from flooding where sustainable
1 F	looding	MNF42660	Probably medieval saltern mounds	In the event of increased coastal flooding, potential deterioration to the site/structure.	No	Historical value	National (Group)	Н	Broader society	Extreme coastal flooding		No	Minimise disturbance from coastal management measures and protect from flooding where sustainable
1 F	looding	MNF42739	Probably post medieval sea defence	In the event of increased coastal flooding, potential deterioration to the site/structure.	No	Historical value	Local	н	Broader society	Extreme coastal flooding		No	Minimise disturbance from coastal management measures and protect from flooding where sustainable
1 F	looding	MNF42659	Undated features and enclosure	In the event of increased coastal flooding, potential deterioration to the site/structure.	No	Historical value	Local	Н	Broader society	Extreme coastal flooding		No	Minimise disturbance from coastal management measures and protect from flooding where sustainable
1 F	looding	MNF42741	Possibly post medieval enclosure or field	In the event of increased coastal flooding, potential deterioration to the site/structure.	No	Historical value	Local	Н	Broader society	Extreme coastal flooding		No	Minimise disturbance from coastal management measures and protect from flooding where sustainable
1 F	looding	MNF45951	Post medieval sea defences	In the event of increased coastal flooding, potential deterioration to the site/structure.	No	Historical value	Local	Н	Broader society	Extreme coastal flooding		No	Minimise disturbance from coastal management measures and protect from flooding where sustainable
1 F	looding	MNF45945	Undated post group	In the event of increased coastal flooding, potential deterioration to the site/structure.	No	Historical value	Local	Н	Broader society	Extreme coastal flooding		No	Minimise disturbance from coastal management measures and protect from flooding where sustainable
1 F	looding	MNF22594	West Lynn medieval saltern complex	In the event of increased coastal flooding, potential deterioration to the site/structure.	No	Historical value	National (Group)	Н	Broader society	Extreme coastal flooding		No	Minimise disturbance from coastal management measures and protect from flooding where sustainable
1 F	looding	MNF42662	Medieval to post medieval features	In the event of increased coastal flooding, potential deterioration to the site/structure.	No	Historical value	Local	Н	Broader society	Extreme coastal flooding		No	Minimise disturbance from coastal management measures and protect from flooding where sustainable
1 F	looding	MNF45950	Undated possible boundary marker or sea defence bank	In the event of increased coastal flooding, potential deterioration to the site/structure.	No	Historical value	Local	Н	Broader society	Extreme coastal flooding		No	Minimise disturbance from coastal management measures and protect from flooding where sustainable
1 F	looding	MNF42663	Possible medieval saltern mounds	In the event of increased coastal flooding, potential deterioration to the site/structure.	No	Historical value	National (Group)	Н	Broader society	Extreme coastal flooding		No	Minimise disturbance from coastal management measures and protect from flooding where sustainable
1 F	looding	MNF42742	Probably post medieval sea defence	In the event of increased coastal flooding, potential deterioration to the site/structure.	No	Historical value	Local	Н	Broader society	Extreme coastal flooding		No	Minimise disturbance from coastal management measures and protect from flooding where sustainable
1 F	looding	MNF41132	Site of post medieval sea defences and breakwater	In the event of increased coastal flooding, potential deterioration to the site/structure.	No	Historical value	Local	Н	Broader society	Extreme coastal flooding		No	Minimise disturbance from coastal management measures and protect from flooding where sustainable
1 F	looding	MNF42654	North Lynn Deserted Medieval Village and church	In the event of increased coastal flooding, potential deterioration to the site/structure.	No	Historical value	Local	Н	Broader society	Extreme coastal flooding		No	Minimise disturbance from coastal management measures and protect from flooding where sustainable
1 F	looding	MNF43223	North Lynn Farm German Prisoner of War Camp	In the event of increased coastal flooding, potential deterioration to the site/structure.	No	Historical value	Local	Н	Broader society	Extreme coastal flooding		No	Minimise disturbance from coastal management measures and protect from flooding where sustainable
1 F	looding	MNF43219	Medieval and post medieval earthworks	In the event of increased coastal flooding, potential deterioration to the site/structure.	No	Historical value	Local	Н	Broader society	Extreme coastal flooding		No	Minimise disturbance from coastal management measures and protect from flooding where sustainable
1 F	looding	MNF5546	Medieval to post medieval enclosure	In the event of increased coastal flooding, potential deterioration to the site/structure.	No	Historical value	Local	Н	Broader society	Extreme coastal flooding		No	Minimise disturbance from coastal management measures and protect from flooding where sustainable
1 F	looding	MNF42664	Post medieval sea defence	In the event of increased coastal flooding, potential deterioration to the site/structure.	No	Historical value	Local	Н	Broader society	Extreme coastal flooding		No	Minimise disturbance from coastal management measures and protect from flooding where sustainable
1 F	looding	MNF42707	Site of World War Two defence emplacement	In the event of increased coastal flooding, potential deterioration to the site/structure.	No	Historical value	Local	Н	Broader society	Extreme coastal flooding		No	Minimise disturbance from coastal management measures and protect from flooding where sustainable
1 F	looding	MNF5529	Old West Sea Bank	In the event of increased coastal flooding, potential deterioration to the site/structure.	No	Historical value	Local	Н	Broader society	Extreme coastal flooding		No	Minimise disturbance from coastal management measures and protect from flooding where sustainable
1 F	looding	MNF42665	Post medieval sea defences	In the event of increased coastal flooding, potential deterioration to the site/structure.	No	Historical value	Local	Н	Broader society	Extreme coastal flooding		No	Minimise disturbance from coastal management measures and protect from flooding where sustainable
1 F	looding	MNF41136	Site of World War Two anti-aircraft obstruction ditches	In the event of increased coastal flooding, potential deterioration to the site/structure.	No	Historical value	Local	Н	Broader society	Extreme coastal flooding		No	Minimise disturbance from coastal management measures and protect from flooding where sustainable
1 F	looding	MNF42644	Undated pits	In the event of increased coastal flooding, potential deterioration to the site/structure.	No	Historical value	Local	Н	Broader society	Extreme coastal flooding		No	Minimise disturbance from coastal management measures and protect from flooding where sustainable
1 F	looding	MNF13592	King's Lynn Dock Railway	In the event of increased coastal flooding, potential deterioration to the site/structure.	No	Historical value	Local	Н	Broader society	Extreme coastal flooding		No	Minimise disturbance from coastal management measures and protect from flooding where sustainable
1 F	looding	MNF42746	Post medieval sea defence	In the event of increased coastal flooding, potential deterioration to the site/structure.	No	Historical value	Local	Н	Broader society	Extreme coastal flooding		No	Minimise disturbance from coastal management measures and protect from flooding where sustainable
1 F	looding	MNF41076	World War Two bombing or artillery range	In the event of increased coastal flooding, potential deterioration to the site/structure.	No	Historical value	Local	Н	Broader society	Extreme coastal flooding		No	Minimise disturbance from coastal management measures and protect from flooding where sustainable
1 F	looding	MNF45964	Undated possible duck decoy	In the event of increased coastal flooding, potential deterioration to the site/structure.	No	Historical value	Local	Н	Broader society	Extreme coastal flooding		No	Minimise disturbance from coastal management measures and protect from flooding where sustainable
1 F	looding	MNF41131	Site of post medieval/modern rifle range	In the event of increased coastal flooding, potential deterioration to the site/structure.	No	Historical value	Local	Н	Broader society	Extreme coastal flooding		No	Minimise disturbance from coastal management measures and protect from flooding where sustainable
1 F	looding	MNF41077	Site of World War Two bombing range indicator arrow	In the event of increased coastal flooding, potential deterioration to the site/structure.	No	Historical value	Local	Н	Broader society	Extreme coastal flooding		No	Minimise disturbance from coastal management measures and protect from flooding where sustainable
1 F	looding	MNF42699	Post medieval sea bank	In the event of increased coastal flooding, potential deterioration to the site/structure.	No	Historical value	Local	Н	Broader society	Extreme coastal flooding		No	Minimise disturbance from coastal management measures and protect from flooding where sustainable
1 F	looding	MNF42721	Earthwork of medieval or post medieval saltern	In the event of increased coastal flooding, potential deterioration to the site/structure.	No	Historical value	National (Group)	Н	Broader society	Extreme coastal flooding		No	Minimise disturbance from coastal management measures and protect from flooding where sustainable
1 F	looding	MNF41134	Site of post medieval sea defences and breakwater	In the event of increased coastal flooding, potential deterioration to the site/structure.	No	Historical value	Local	Н	Broader society	Extreme coastal flooding		No	Minimise disturbance from coastal management measures and protect from flooding where sustainable
1 F	looding	MNF5528	Old East Sea Bank	In the event of increased coastal flooding, potential deterioration to the site/structure.	No	Historical value	Local	Н	Broader society	Extreme coastal flooding		No	Minimise disturbance from coastal management measures and protect from flooding where sustainable
1 F	looding	MNF42695	Possible medieval salterns	In the event of increased coastal flooding, potential deterioration to the site/structure.	No	Historical value	National (Group)	Н	Broader society	Extreme coastal flooding		No	Minimise disturbance from coastal management measures and protect from flooding where sustainable
1 F	looding	MNF42720	Earthwork of medieval saltern	In the event of increased coastal flooding, potential deterioration to the site/structure.	No	Historical value	National (Group)	Н	Broader society	Extreme coastal flooding		No	Minimise disturbance from coastal management measures and protect from flooding where sustainable
1 F	looding	MNF42717	Earthwork of medieval saltern	In the event of increased coastal flooding, potential deterioration to the site/structure.	No	Historical value	National (Group)	Н	Broader society	Extreme coastal flooding		No	Minimise disturbance from coastal management measures and protect from flooding where sustainable
1 F	looding	MNF42638	Site of World War Two structure	In the event of increased coastal flooding, potential deterioration to the site/structure.	No	Historical value	Local	Н	Broader society	Extreme coastal flooding		No	Minimise disturbance from coastal management measures and protect from flooding where sustainable
1 F	looding	MNF23220	Site of World War Two decoy	In the event of increased coastal flooding, potential deterioration to the site/structure.	No	Historical value	Local	Н	Broader society	Extreme coastal flooding		No	Minimise disturbance from coastal management measures and protect from flooding where sustainable
1 F	looding	MNF42734	Possible medieval salterns	In the event of increased coastal flooding, potential deterioration to the site/structure.	No	Historical value	National (Group)	Н	Broader society	Extreme coastal flooding		No	Minimise disturbance from coastal management measures and protect from flooding where sustainable

PDZ	Threat	ID	Description	Issue Associated with Feature	Affect policy?	Benefits Why is issue important	Scale	Issue Type / Theme	Who are the beneficiaries ?	What could effect its value?	Is there enough of this benefit?	Potential for substitution	Objective
1	Flooding	MNF42673	Possible medieval salterns	In the event of increased coastal flooding, potential deterioration to the site/structure.	No	Historical value	National (Group)	Н	Broader society	Extreme coastal flooding		No	Minimise disturbance from coastal management measures and protect from flooding where sustainable
1	Flooding	MNF42685	Modern ring ditch	In the event of increased coastal flooding, potential deterioration to the site/structure.	No	Historical value	Local	Н	Broader society	Extreme coastal flooding		No	Minimise disturbance from coastal management measures and protect from flooding where sustainable
1	Flooding	MNF42672	Possible medieval salterns	In the event of increased coastal flooding, potential deterioration to the site/structure.	No	Historical value	National (Group)	Н	Broader society	Extreme coastal flooding		No	Minimise disturbance from coastal management measures and protect from flooding where sustainable
1	Flooding	MNF42692	Possible medieval salterns	In the event of increased coastal flooding, potential deterioration to the site/structure.	No	Historical value	National (Group)	Н	Broader society	Extreme coastal flooding		No	Minimise disturbance from coastal management measures and protect from flooding where sustainable
1 1	Flooding	MNF42700	Possible medieval saltern	In the event of increased coastal flooding, potential deterioration to the site/structure.	No	Historical value	National (Group)	Н	Broader society	Extreme coastal flooding		No	Minimise disturbance from coastal management measures and protect from flooding where sustainable
1 1	Flooding	MNF42637	Site of World War Two structure	In the event of increased coastal flooding, potential deterioration to the site/structure.	No	Historical value	Local	Н	Broader society	Extreme coastal flooding		No	Minimise disturbance from coastal management measures and protect from flooding where sustainable
1	Flooding	MNF42718	Earthwork of medieval salterns	In the event of increased coastal flooding, potential deterioration to the site/structure.	No	Historical value	National (Group)	Н	Broader society	Extreme coastal flooding		No	Minimise disturbance from coastal management measures and protect from flooding where sustainable
1	Flooding	MNF42703	Possible medieval salterns and post medieval agricultural system	In the event of increased coastal flooding, potential deterioration to the site/structure.	No	Historical value	National (Group)	Н	Broader society	Extreme coastal flooding		No	Minimise disturbance from coastal management measures and protect from flooding where sustainable
1	Flooding	MNF42639	Site of World War Two structure	In the event of increased coastal flooding, potential deterioration to the site/structure.	No	Historical value	Local	Н	Broader society	Extreme coastal flooding		No	Minimise disturbance from coastal management measures and protect from flooding where sustainable
1	Flooding	MNF42702	Possible medieval salterns	In the event of increased coastal flooding, potential deterioration to the site/structure.	No	Historical value	National (Group)	Н	Broader society	Extreme coastal flooding		No	Minimise disturbance from coastal management measures and protect from flooding where sustainable
1	Flooding	MNF42679	Possible medieval salterns	In the event of increased coastal flooding, potential deterioration to the site/structure.	No	Historical value	National (Group)	Н	Broader society	Extreme coastal flooding		No	Minimise disturbance from coastal management measures and protect from flooding where sustainable
1	Flooding	MNF42733	Possible medieval salterns	In the event of increased coastal flooding, potential deterioration to the site/structure.	No	Historical value	National (Group)	Н	Broader society	Extreme coastal flooding		No	Minimise disturbance from coastal management measures and protect from flooding where sustainable
1	Flooding	MNF42674	Possible medieval salterns	In the event of increased coastal flooding, potential deterioration to the site/structure.	No	Historical value	National (Group)	Н	Broader society	Extreme coastal flooding		No	Minimise disturbance from coastal management measures and protect from flooding where sustainable
1	Flooding	MNF42666	Probable post medieval ridge and furrow features	In the event of increased coastal flooding, potential deterioration to the site/structure.	No	Historical value	Local	Н	Broader society	Extreme coastal flooding		No	Minimise disturbance from coastal management measures and protect from flooding where sustainable
1	Flooding	MNF42701	Possible medieval salterns and undated bank/road	In the event of increased coastal flooding, potential deterioration to the site/structure.	No	Historical value	National (Group)	Н	Broader society	Extreme coastal flooding		No	Minimise disturbance from coastal management measures and protect from flooding where sustainable
1	Flooding	MNF42682	Possible medieval salterns	In the event of increased coastal flooding, potential deterioration to the site/structure.	No	Historical value	National (Group)	Н	Broader society	Extreme coastal flooding		No	Minimise disturbance from coastal management measures and protect from flooding where sustainable
1	Flooding	MNF42678	Post medieval sea defence bank	In the event of increased coastal flooding, potential deterioration to the site/structure.	No	Historical value	Local	Н	Broader society	Extreme coastal flooding		No	Minimise disturbance from coastal management measures and protect from flooding where sustainable
1 1	Flooding	MNF42714	Earthworks of medieval salterns	In the event of increased coastal flooding, potential deterioration to the site/structure.	No	Historical value	National (Group)	Н	Broader society	Extreme coastal flooding		No	Minimise disturbance from coastal management measures and protect from flooding where sustainable
1	looding	MNF42684	Possible medieval salterns	In the event of increased coastal flooding, potential deterioration to the site/structure.	No	Historical value	National (Group)	Н	Broader society	Extreme coastal flooding		No	Minimise disturbance from coastal management measures and protect from flooding where sustainable
1	Flooding	MNF41135	Site of World War Two searchlight battery	In the event of increased coastal flooding, potential deterioration to the site/structure.	No	Historical value	Local	Н	Broader society	Extreme coastal flooding		No	Minimise disturbance from coastal management measures and protect from flooding where sustainable
1	Flooding	MNF31431	Possible medieval salterns and possible post medieval fort	In the event of increased coastal flooding, potential deterioration to the site/structure.	No	Historical value	National (Group)	Н	Broader society	Extreme coastal flooding		No	Minimise disturbance from coastal management measures and protect from flooding where sustainable
1 1	Flooding	MNF42681	Possible post medieval ridge and furrow	In the event of increased coastal flooding, potential deterioration to the site/structure.	No	Historical value	Local	Н	Broader society	Extreme coastal flooding		No	Minimise disturbance from coastal management measures and protect from flooding where sustainable
1	Flooding	MNF42691	Possible medieval salterns	In the event of increased coastal flooding, potential deterioration to the site/structure.	No	Historical value	National (Group)	Н	Broader society	Extreme coastal flooding		No	Minimise disturbance from coastal management measures and protect from flooding where sustainable
1	Flooding	MNF42668	Probable medieval saltern mounds	potential deterioration to the site/structure.	No	Historical value	National (Group)	Н	Broader society	Extreme coastal flooding		No	Minimise disturbance from coastal management measures and protect from flooding where sustainable
1	Flooding	MNF42686	Possible medieval salterns and pits	In the event of increased coastal flooding, potential deterioration to the site/structure.	No	Historical value	National (Group)	Н	Broader society	Extreme coastal flooding		No	Minimise disturbance from coastal management measures and protect from flooding where sustainable
1	Flooding	MNF42677	Probable medieval saltern mounds and post medieval linear features	In the event of increased coastal flooding, potential deterioration to the site/structure.	No	Historical value	National (Group)	Н	Broader society	Extreme coastal flooding		No	Minimise disturbance from coastal management measures and protect from flooding where sustainable
1	Flooding	MNF42688	Possible medieval salterns	In the event of increased coastal flooding, potential deterioration to the site/structure.	No	Historical value	National (Group)	Н	Broader society	Extreme coastal flooding		No	Minimise disturbance from coastal management measures and protect from flooding where sustainable
1	Flooding	MNF42671	Possible medieval salterns	In the event of increased coastal flooding, potential deterioration to the site/structure.	No	Historical value	National (Group)	Н	Broader society	Extreme coastal flooding		No	Minimise disturbance from coastal management measures and protect from flooding where sustainable
1	Flooding	MNF41127	Probably post medieval sea defence bank	In the event of increased coastal flooding, potential deterioration to the site/structure.	No	Historical value	Local	Н	Broader society	Extreme coastal flooding		No	Minimise disturbance from coastal management measures and protect from flooding where sustainable
1 [Flooding	MNF42715	Earthworks of medieval salterns	In the event of increased coastal flooding, potential deterioration to the site/structure.	No	Historical value	National (Group)	Н	Broader society	Extreme coastal flooding		No	Minimise disturbance from coastal management measures and protect from flooding where sustainable
1	Flooding	MNF42736	Possible medieval saltern mounds	In the event of increased coastal flooding, potential deterioration to the site/structure.	No	Historical value	National (Group)	Н	Broader society	Extreme coastal flooding		No	Minimise disturbance from coastal management measures and protect from flooding where sustainable
1	Flooding	MNF42680	Possible post medieval sea defences/boundary banks	In the event of increased coastal flooding, potential deterioration to the site/structure.	No	Historical value	Local	Н	Broader society	Extreme coastal flooding		No	Minimise disturbance from coastal management measures and protect from flooding where sustainable
1	Flooding	MNF41123	Medieval saltern mound	In the event of increased coastal flooding, potential deterioration to the site/structure.	No	Historical value	National (Group)	Н	Broader society	Extreme coastal flooding		No	Minimise disturbance from coastal management measures and protect from flooding where sustainable
1	Flooding	MNF42689	Possible medieval saltern	In the event of increased coastal flooding, potential deterioration to the site/structure.	No	Historical value	National (Group)	Н	Broader society	Extreme coastal flooding		No	Minimise disturbance from coastal management measures and protect from flooding where sustainable
1	Flooding	MNF48561	North Wootton Bridge, Marsh Road	In the event of increased coastal flooding, potential deterioration to the site/structure.	No	Historical value	Local	Н	Broader society	Extreme coastal flooding		No	Minimise disturbance from coastal management measures and protect from flooding where sustainable
1	Flooding	MNF41087	Medieval saltern mound	In the event of increased coastal flooding, potential deterioration to the site/structure.	No	Historical value	National (Group)	Н	Broader society	Extreme coastal flooding		No	Minimise disturbance from coastal management measures and protect from flooding where sustainable
1	Flooding	MNF42640	Site of World War Two structure	In the event of increased coastal flooding, potential deterioration to the site/structure.	No	Historical value	Local	Н	Broader society	Extreme coastal flooding		No	Minimise disturbance from coastal management measures and protect from flooding where sustainable
1	Flooding	MNF42690	Possible medieval saltern	In the event of increased coastal flooding, potential deterioration to the site/structure.	No	Historical value	National (Group)	Н	Broader society	Extreme coastal flooding		No	Minimise disturbance from coastal management measures and protect from flooding where sustainable
1	Flooding	MNF41120	Medieval saltern mound	In the event of increased coastal flooding, potential deterioration to the site/structure.	No	Historical value	National (Group)	Н	Broader society	Extreme coastal flooding		No	Minimise disturbance from coastal management measures and protect from flooding where sustainable
1	Flooding	MNF42675	Possible medieval saltern and enclosure	In the event of increased coastal flooding, potential deterioration to the site/structure.	No	Historical value	National (Group)	Н	Broader society	Extreme coastal flooding		No	Minimise disturbance from coastal management measures and protect from flooding where sustainable

PDZ Threat	ID	Description	Issue Associated with Feature	Affect policy?	Benefits Why is issue important	Scale	Issue Type / Theme	Who are the beneficiaries ?	What could effect its value?	Is there enough of this benefit?	Potential for substitution	Objective
1 Flooding	MNF42669	Probable medieval saltern mounds	In the event of increased coastal flooding, potential deterioration to the site/structure.	No	Historical value	National (Group)	Н	Broader society	Extreme coastal flooding		No	Minimise disturbance from coastal management measures and protect from flooding where sustainable
1 Flooding	MNF42694	Possible medieval salterns and possible post medieval bank	In the event of increased coastal flooding, potential deterioration to the site/structure.	No	Historical value	National (Group)	Н	Broader society	Extreme coastal flooding		No	Minimise disturbance from coastal management measures and protect from flooding where sustainable
1 Flooding	MNF41113	Medieval saltern mound	In the event of increased coastal flooding, potential deterioration to the site/structure.	No	Historical value	National (Group)	н	Broader society	Extreme coastal flooding		No	Minimise disturbance from coastal management measures and protect from flooding where sustainable
1 Flooding	MNF41088	Medieval saltern mound and pond	In the event of increased coastal flooding, potential deterioration to the site/structure.	No	Historical value	National (Group)	Н	Broader society	Extreme coastal flooding		No	Minimise disturbance from coastal management measures and protect from flooding where sustainable
1 Flooding	MNF41093	Medieval saltern mound	In the event of increased coastal flooding, potential deterioration to the site/structure.	No	Historical value	National (Group)	Н	Broader society	Extreme coastal flooding		No	Minimise disturbance from coastal management measures and protect from flooding where sustainable
1 Flooding	MNF41086	Medieval saltern mound	In the event of increased coastal flooding, potential deterioration to the site/structure.	No	Historical value	National (Group)	Н	Broader society	Extreme coastal flooding		No	Minimise disturbance from coastal management measures and protect from flooding where sustainable
1 Flooding	MNF41124	Medieval saltern mound	In the event of increased coastal flooding, potential deterioration to the site/structure.	No	Historical value	National (Group)	Н	Broader society	Extreme coastal flooding		No	Minimise disturbance from coastal management measures and protect from flooding where sustainable
1 Flooding	MNF13784	Medieval saltern converted into post medieval fortification	In the event of increased coastal flooding, potential deterioration to the site/structure.	No	Historical value	National (Group)	Н	Broader society	Extreme coastal flooding		No	Minimise disturbance from coastal management measures and protect from flooding where sustainable
1 Flooding	MNF41114	Undated possible sea defence	In the event of increased coastal flooding, potential deterioration to the site/structure.	No	Historical value	Local	Н	Broader society	Extreme coastal flooding		No	Minimise disturbance from coastal management measures and protect from flooding where sustainable
1 Flooding	MNF42687	Possible medieval salterns	In the event of increased coastal flooding, potential deterioration to the site/structure.	No	Historical value	National (Group)	Н	Broader society	Extreme coastal flooding		No	Minimise disturbance from coastal management measures and protect from flooding where sustainable
1 Flooding	MNF41115	Medieval saltern mound	In the event of increased coastal flooding, potential deterioration to the site/structure.	No	Historical value	National (Group)	Н	Broader society	Extreme coastal flooding		No	Minimise disturbance from coastal management measures and protect from flooding where sustainable
1 Flooding	MNF42670	Probable medieval saltern mounds	In the event of increased coastal flooding, potential deterioration to the site/structure.	No	Historical value	National (Group)	Н	Broader society	Extreme coastal flooding		No	Minimise disturbance from coastal management measures and protect from flooding where sustainable
1 Flooding	MNF42683	Possible medieval saltern	In the event of increased coastal flooding, potential deterioration to the site/structure.	No	Historical value	National (Group)	Н	Broader society	Extreme coastal flooding		No	Minimise disturbance from coastal management measures and protect from flooding where sustainable
1 Flooding	MNF41125	Medieval saltern mound	In the event of increased coastal flooding, potential deterioration to the site/structure.	No	Historical value	National (Group)	Н	Broader society	Extreme coastal flooding		No	Minimise disturbance from coastal management measures and protect from flooding where sustainable
1 Flooding	MNF41089	Medieval saltern mound	In the event of increased coastal flooding,	No	Historical value	National (Group)	Н	Broader society	Extreme coastal flooding		No	Minimise disturbance from coastal management measures and protect from flooding where sustainable
1 Flooding	MNF41122	Medieval saltern mound	In the event of increased coastal flooding,	No	Historical value	National (Group)	Н	Broader society	Extreme coastal flooding		No	Minimise disturbance from coastal management measures and
1 Flooding	MNF41116	Medieval saltern mound	potential deterioration to the site/structure. In the event of increased coastal flooding,	No	Historical value	National (Group)	Н	Broader society	Extreme coastal flooding		No	protect from flooding where sustainable Minimise disturbance from coastal management measures and
1 Flooding	MNF42667	Probable medieval saltern mounds	potential deterioration to the site/structure. In the event of increased coastal flooding,	No	Historical value	National (Group)	Н	_	Extreme coastal flooding		No	protect from flooding where sustainable Minimise disturbance from coastal management measures and
1 Flooding	MNF41112	Medieval saltern mound	potential deterioration to the site/structure. In the event of increased coastal flooding,	No	Historical value	National (Group)	Н		Extreme coastal flooding		No	protect from flooding where sustainable Minimise disturbance from coastal management measures and
1 Flooding	MNF41111	Medieval saltern mound	potential deterioration to the site/structure. In the event of increased coastal flooding,	No	Historical value	National (Group)	н	_	Extreme coastal flooding		No	protect from flooding where sustainable Minimise disturbance from coastal management measures and
1 Flooding	MNF42697	Medieval saltern mound	potential deterioration to the site/structure. In the event of increased coastal flooding,	No	Historical value	National (Group)	н		Extreme coastal flooding		No	protect from flooding where sustainable Minimise disturbance from coastal management measures and
1 Flooding	MNF41085	Possible medieval saltern mound	In the event of increased coastal flooding,	No	Historical value	National (Group)	Н		Extreme coastal flooding		No	protect from flooding where sustainable Minimise disturbance from coastal management measures and
1 Flooding	MNF42676	Probable medieval saltern mounds	potential deterioration to the site/structure. In the event of increased coastal flooding,	No	Historical value	National (Group)	н		Extreme coastal flooding		No	protect from flooding where sustainable Minimise disturbance from coastal management measures and
1 Flooding		Medieval saltern mound	potential deterioration to the site/structure. In the event of increased coastal flooding,	No	Historical value		Н		Extreme coastal flooding		No	protect from flooding where sustainable Minimise disturbance from coastal management measures and
-	MNF19801	Possible saltern with medieval and Saxon pottery sherds, east side of	potential deterioration to the site/structure. In the event of increased coastal flooding,	No	Historical value	National (Group)			Extreme coastal flooding		No	protect from flooding where sustainable Minimise disturbance from coastal management measures and
1 Flooding	MNF41092	former railway	potential deterioration to the site/structure. In the event of increased coastal flooding,									protect from flooding where sustainable Minimise disturbance from coastal management measures and
1 Flooding		Medieval saltern mound	potential deterioration to the site/structure. In the event of increased coastal flooding,	No	Historical value	National (Group)	П		Extreme coastal flooding			protect from flooding where sustainable Minimise disturbance from coastal management measures and
1 Flooding	MNF41117	Medieval saltern mound	potential deterioration to the site/structure. In the event of increased coastal flooding,	No	Historical value	National (Group)	н		Extreme coastal flooding			protect from flooding where sustainable Minimise disturbance from coastal management measures and
1 Flooding	MNF41119	Medieval saltern mound	potential deterioration to the site/structure. In the event of increased coastal flooding,	No	Historical value	National (Group)	H	_	Extreme coastal flooding			protect from flooding where sustainable Minimise disturbance from coastal management measures and
1 Flooding	MNF25143		potential deterioration to the site/structure. In the event of increased coastal flooding,	No	Historical value	Local	H		Extreme coastal flooding			protect from flooding where sustainable Minimise disturbance from coastal management measures and
1 Flooding	MNF41090	Medieval saltern mound	potential deterioration to the site/structure. In the event of increased coastal flooding,	No	Historical value	National (Group)	Н		Extreme coastal flooding			protect from flooding where sustainable Minimise disturbance from coastal management measures and
1 Flooding	MNF41094	Medieval saltern mound	potential deterioration to the site/structure. In the event of increased coastal flooding,	No	Historical value	National (Group)	Н		Extreme coastal flooding			Protect from flooding where sustainable Minimise disturbance from coastal management measures and
1 Flooding	MNF2195	Undated mound on Marsh Common	potential deterioration to the site/structure.	No	Historical value	National (Group)	Н		Extreme coastal flooding		No	protect from flooding where sustainable Minimise disturbance from coastal management measures and
1 Flooding	MNF41118	Medieval saltern mound	In the event of increased coastal flooding, potential deterioration to the site/structure.	No	Historical value	National (Group)	Н		Extreme coastal flooding		No	protect from flooding where sustainable
1 Flooding	MNF42698	Medieval saltern mound	In the event of increased coastal flooding, potential deterioration to the site/structure.	No	Historical value	National (Group)	Н		Extreme coastal flooding		No	Minimise disturbance from coastal management measures and protect from flooding where sustainable
1 Flooding	MNF41084	Medieval or post medieval sea bank	In the event of increased coastal flooding, potential deterioration to the site/structure.	No	Historical value	Local	Н	Broader society	Extreme coastal flooding		No	Minimise disturbance from coastal management measures and protect from flooding where sustainable
1 Flooding	MNF41091	Medieval saltern mound	In the event of increased coastal flooding, potential deterioration to the site/structure.	No	Historical value	National (Group)	Н	Broader society	Extreme coastal flooding		No	Minimise disturbance from coastal management measures and protect from flooding where sustainable
1 Flooding	MNF42729	Undated linear feature	In the event of increased coastal flooding, potential deterioration to the site/structure.	No	Historical value	Local	Н	Broader society	Extreme coastal flooding		No	Minimise disturbance from coastal management measures and protect from flooding where sustainable
1 Flooding	MNF13351	Possible medieval iron working site	In the event of increased coastal flooding, potential deterioration to the site/structure.	No	Historical value	Local	Н	Broader society	Extreme coastal flooding		No	Minimise disturbance from coastal management measures and protect from flooding where sustainable
1 Flooding	MNF42647	Modern extraction pits	In the event of increased coastal flooding, potential deterioration to the site/structure.	No	Historical value	Local	н	Broader society	Extreme coastal flooding		No	Minimise disturbance from coastal management measures and protect from flooding where sustainable
1 Flooding	MNF41096	Medieval saltern mound	In the event of increased coastal flooding, potential deterioration to the site/structure.	No	Historical value	National (Group)	Н	Broader society	Extreme coastal flooding		No	Minimise disturbance from coastal management measures and protect from flooding where sustainable

PDZ Threat	ID	Description	Issue Associated with Feature	Affect policy?	Benefits Why is issue important	Scale	Type / Theme	Who are the beneficiaries ?	What could effect its value?	Is there enough of this benefit?	Potential for substitution	Objective
1 Flooding	MNF41110	Medieval saltern mound	In the event of increased coastal flooding, potential deterioration to the site/structure.	No	Historical value	National (Group)	Н	Broader society	Extreme coastal flooding		No	Minimise disturbance from coastal management measures and protect from flooding where sustainable
1 Flooding	MNF41095	Medieval saltern mound	In the event of increased coastal flooding, potential deterioration to the site/structure.	No	Historical value	National (Group)	Н	Broader society	Extreme coastal flooding		No	Minimise disturbance from coastal management measures and protect from flooding where sustainable
1 Flooding	MNF41137	World War Two anti-tank ditch	In the event of increased coastal flooding, potential deterioration to the site/structure.	No	Historical value	Local	Н	Broader society	Extreme coastal flooding		No	Minimise disturbance from coastal management measures and protect from flooding where sustainable
1 Flooding	MNF3292	Late medieval warehouses and medieval pottery sherds and tiles	In the event of increased coastal flooding, potential deterioration to the site/structure.	No	Historical value	Local	Н	Broader society	Extreme coastal flooding		No	Minimise disturbance from coastal management measures and protect from flooding where sustainable
1 Flooding	MNF42643	Possible medieval salterns	In the event of increased coastal flooding, potential deterioration to the site/structure.	No	Historical value	National (Group)	Н	Broader society	Extreme coastal flooding		No	Minimise disturbance from coastal management measures and protect from flooding where sustainable
1 Flooding	MNF41097	Medieval saltern mound	In the event of increased coastal flooding, potential deterioration to the site/structure.	No	Historical value	National (Group)	Н	Broader society	Extreme coastal flooding		No	Minimise disturbance from coastal management measures and protect from flooding where sustainable
1 Flooding	MNF41081	Possible medieval saltern mound	In the event of increased coastal flooding, potential deterioration to the site/structure.	No	Historical value	National (Group)	Н	Broader society	Extreme coastal flooding		No	Minimise disturbance from coastal management measures and protect from flooding where sustainable
1 Flooding	MNF41082	Possible medieval saltern mound	In the event of increased coastal flooding, potential deterioration to the site/structure.	No	Historical value	National (Group)	Н	Broader society	Extreme coastal flooding		No	Minimise disturbance from coastal management measures and protect from flooding where sustainable
1 Flooding	MNF42650	Probable medieval saltern mounds	In the event of increased coastal flooding, potential deterioration to the site/structure.	No	Historical value	National (Group)	Н	Broader society	Extreme coastal flooding		No	Minimise disturbance from coastal management measures and protect from flooding where sustainable
1 Flooding	MNF42642	Possible medieval sea defence or boundary bank	In the event of increased coastal flooding, potential deterioration to the site/structure.	No	Historical value	Local	Н	Broader society	Extreme coastal flooding		No	Minimise disturbance from coastal management measures and protect from flooding where sustainable
1 Flooding	MNF41080	Medieval or post medieval sea bank	In the event of increased coastal flooding, potential deterioration to the site/structure.	No	Historical value	Local	Н	Broader society	Extreme coastal flooding		No	Minimise disturbance from coastal management measures and protect from flooding where sustainable
1 Flooding	MNF41060	Possible post medieval breakwaters or sea defences	In the event of increased coastal flooding, potential deterioration to the site/structure.	No	Historical value	Local	Н	Broader society	Extreme coastal flooding		No	Minimise disturbance from coastal management measures and protect from flooding where sustainable
1 Flooding	MNF42649	Probable medieval saltern mounds	In the event of increased coastal flooding, potential deterioration to the site/structure.	No	Historical value	National (Group)	Н	Broader society	Extreme coastal flooding		No	Minimise disturbance from coastal management measures and protect from flooding where sustainable
1 Flooding	MNF41126	Possible post medieval sea defence bank	In the event of increased coastal flooding, potential deterioration to the site/structure.	No	Historical value	Local	Н	Broader society	Extreme coastal flooding		No	Minimise disturbance from coastal management measures and protect from flooding where sustainable
1 Flooding	MNF24222	Route of North Wootton Mineral Railway	In the event of increased coastal flooding, potential deterioration to the site/structure.	No	Historical value	Local	Н	Broader society	Extreme coastal flooding		No	Minimise disturbance from coastal management measures and protect from flooding where sustainable
1 Flooding	MNF42648	Probable medieval saltern mound	In the event of increased coastal flooding, potential deterioration to the site/structure.	No	Historical value	National (Group)	Н	Broader society	Extreme coastal flooding		No	Minimise disturbance from coastal management measures and protect from flooding where sustainable
1 Flooding	MNF42646	Probable medieval salterns	In the event of increased coastal flooding, potential deterioration to the site/structure.	No	Historical value	National (Group)	Н	Broader society	Extreme coastal flooding		No	Minimise disturbance from coastal management measures and protect from flooding where sustainable
1 Flooding	MNF41083	Possible medieval saltern mound	In the event of increased coastal flooding, potential deterioration to the site/structure.	No	Historical value	National (Group)	Н	Broader society	Extreme coastal flooding		No	Minimise disturbance from coastal management measures and protect from flooding where sustainable
1 Flooding	MNF41056	Probable medieval saltern	In the event of increased coastal flooding,	No	Historical value	National (Group)	Н	Broader society	Extreme coastal flooding		No	Minimise disturbance from coastal management measures and protect from flooding where sustainable
1 Flooding	MNF41057	Probable medieval saltern	potential deterioration to the site/structure. In the event of increased coastal flooding,	No	Historical value	National (Group)	Н		Extreme coastal flooding		No	Minimise disturbance from coastal management measures and
1 Flooding	MNF41079	Medieval or post medieval sea bank	potential deterioration to the site/structure. In the event of increased coastal flooding,	No	Historical value	Local	Н	Broader society	Extreme coastal flooding		No	protect from flooding where sustainable Minimise disturbance from coastal management measures and
1 Flooding	MNF41058	Probable medieval saltern	potential deterioration to the site/structure. In the event of increased coastal flooding,	No	Historical value	National (Group)	Н	1	Extreme coastal flooding		No	protect from flooding where sustainable Minimise disturbance from coastal management measures and
1 Flooding	MNF41128	Medieval or post medieval sea defence bank	potential deterioration to the site/structure. In the event of increased coastal flooding,	No	Historical value	Local	Н	Broader society	Extreme coastal flooding		No	protect from flooding where sustainable Minimise disturbance from coastal management measures and
1 Flooding	MNF2197	Site of post medieval windpump	potential deterioration to the site/structure. In the event of increased coastal flooding,	No	Historical value	Local	Н	Broader society	Extreme coastal flooding		No	protect from flooding where sustainable Minimise disturbance from coastal management measures and
1 Flooding	MNF41078	Possible Saxon or medieval saltern mound	potential deterioration to the site/structure. In the event of increased coastal flooding,	No	Historical value	National (Group)	Н	Broader society	Extreme coastal flooding		No	protect from flooding where sustainable Minimise disturbance from coastal management measures and
1 Flooding	MNF41055	Probable medieval saltern	potential deterioration to the site/structure. In the event of increased coastal flooding,	No	Historical value	National (Group)	Н	<u> </u>	Extreme coastal flooding		No	protect from flooding where sustainable Minimise disturbance from coastal management measures and
1 Flooding	MNF41064	Medieval or post medieval sea defence bank	potential deterioration to the site/structure. In the event of increased coastal flooding,	No	Historical value	Local	Н		Extreme coastal flooding		No	protect from flooding where sustainable Minimise disturbance from coastal management measures and
1 Flooding	MNF41073	Undated circular enclosure	In the event of increased coastal flooding,	No	Historical value	Local	н		Extreme coastal flooding		No	protect from flooding where sustainable Minimise disturbance from coastal management measures and
1 Flooding	MNF41129	Possible medieval sea defence or boundary bank	potential deterioration to the site/structure. In the event of increased coastal flooding,	No	Historical value	Local	Н		Extreme coastal flooding		No	protect from flooding where sustainable Minimise disturbance from coastal management measures and
1 Flooding	MNF41059	Probable medieval salterns and undated bank or causeway	potential deterioration to the site/structure. In the event of increased coastal flooding,	No	Historical value	National (Group)	н		Extreme coastal flooding		No	protect from flooding where sustainable Minimise disturbance from coastal management measures and
1 Flooding	MNF41130	Site of post medieval windmill	potential deterioration to the site/structure. In the event of increased coastal flooding,	No	Historical value	Local	н	1	Extreme coastal flooding		No	protect from flooding where sustainable Minimise disturbance from coastal management measures and
1 Flooding	MNF41063	Medieval or post medieval sea defences	potential deterioration to the site/structure. In the event of increased coastal flooding,	No	Historical value	Local	н		Extreme coastal flooding		No	protect from flooding where sustainable Minimise disturbance from coastal management measures and
	MNF41053	,	potential deterioration to the site/structure. In the event of increased coastal flooding,				П					protect from flooding where sustainable Minimise disturbance from coastal management measures and
1 Flooding	MNF41054	Probable medieval saltern	potential deterioration to the site/structure. In the event of increased coastal flooding,	No	Historical value	National (Group)	''	•	Extreme coastal flooding			protect from flooding where sustainable Minimise disturbance from coastal management measures and
1 Flooding		Probable medieval saltern	potential deterioration to the site/structure. In the event of increased coastal flooding,	No	Historical value	National (Group)	n		Extreme coastal flooding			protect from flooding where sustainable Minimise disturbance from coastal management measures and
1 Flooding	MNF41043	Medieval or post medieval sea defence bank	potential deterioration to the site/structure. In the event of increased coastal flooding,	No	Historical value	Local	<u></u>		Extreme coastal flooding			protect from flooding where sustainable Minimise disturbance from coastal management measures and
1 Flooding	MNF33600	Post medieval gravel extraction pits	potential deterioration to the site/structure. In the event of increased coastal flooding,	No	Historical value	Local	Н		Extreme coastal flooding			protect from flooding where sustainable Minimise disturbance from coastal management measures and
1 Flooding	MNF41049	Probable medieval salterns	potential deterioration to the site/structure. In the event of increased coastal flooding,	No	Historical value	National (Group)	H		Extreme coastal flooding			protect from flooding where sustainable Minimise disturbance from coastal management measures and
1 Flooding	MNF41052	Probable medieval saltern	potential deterioration to the site/structure. In the event of increased coastal flooding,	No	Historical value	National (Group)	H		Extreme coastal flooding			protect from flooding where sustainable Minimise disturbance from coastal management measures and
1 Flooding	MNF42641	Medieval saltern mound	potential deterioration to the site/structure.	No	Historical value	National (Group)	Н		Extreme coastal flooding		No	protect from flooding where sustainable Minimise disturbance from coastal management measures and
1 Flooding	MNF18555	Undated earthworks	In the event of increased coastal flooding, potential deterioration to the site/structure.	No	Historical value	Local	Н	Broader society	Extreme coastal flooding		No	protect from flooding where sustainable

PDZ Threat	ID	Description	Issue Associated with Feature	Affect policy?	Benefits Why is issue important	Scale	Issue Type / Theme	Who are the beneficiaries ?	What could effect its value?	Is there enough of this benefit?	Potential for substitution	Objective
1 Flooding	MNF41048	Probable medieval saltern	In the event of increased coastal flooding, potential deterioration to the site/structure.	No	Historical value	National (Group)	Н	Broader society	Extreme coastal flooding		No	Minimise disturbance from coastal management measures and protect from flooding where sustainable
1 Flooding	MNF42645	Undated linear features	In the event of increased coastal flooding, potential deterioration to the site/structure.	No	Historical value	Local	Н	Broader society	Extreme coastal flooding		No	Minimise disturbance from coastal management measures and protect from flooding where sustainable
1 Flooding	MNF42651	Undated enclosure and post medieval ridge and furrow features	In the event of increased coastal flooding, potential deterioration to the site/structure.	No	Historical value	Local	н	Broader society	Extreme coastal flooding		No	Minimise disturbance from coastal management measures and protect from flooding where sustainable
1 Flooding	MNF41051	Probable medieval saltern	In the event of increased coastal flooding, potential deterioration to the site/structure.	No	Historical value	National (Group)	Н	Broader society	Extreme coastal flooding		No	Minimise disturbance from coastal management measures and protect from flooding where sustainable
1 Flooding	MNF41042	Medieval or post medieval sea defence bank	In the event of increased coastal flooding, potential deterioration to the site/structure.	No	Historical value	Local	Н	Broader society	Extreme coastal flooding		No	Minimise disturbance from coastal management measures and protect from flooding where sustainable
1 Flooding	MNF41074	Undated mound	In the event of increased coastal flooding, potential deterioration to the site/structure.	No	Historical value	Local	Н	Broader society	Extreme coastal flooding		No	Minimise disturbance from coastal management measures and protect from flooding where sustainable
1 Flooding	MNF41046	Probable medieval saltern	In the event of increased coastal flooding, potential deterioration to the site/structure.	No	Historical value	National (Group)	Н	Broader society	Extreme coastal flooding		No	Minimise disturbance from coastal management measures and protect from flooding where sustainable
1 Flooding	MNF41047	Probable medieval saltern	In the event of increased coastal flooding, potential deterioration to the site/structure.	No	Historical value	National (Group)	Н	Broader society	Extreme coastal flooding		No	Minimise disturbance from coastal management measures and protect from flooding where sustainable
1 Flooding	MNF33601	Undated ponds or quarries	In the event of increased coastal flooding, potential deterioration to the site/structure.	No	Historical value	Local	Н	Broader society	Extreme coastal flooding		No	Minimise disturbance from coastal management measures and protect from flooding where sustainable
1 Flooding	MNF41062	Undated sea bank or causeway	In the event of increased coastal flooding, potential deterioration to the site/structure.	No	Historical value	Local	Н	Broader society	Extreme coastal flooding		No	Minimise disturbance from coastal management measures and protect from flooding where sustainable
1 Flooding	MNF42652	Undated mound	In the event of increased coastal flooding, potential deterioration to the site/structure.	No	Historical value	Local	Н	Broader society	Extreme coastal flooding		No	Minimise disturbance from coastal management measures and protect from flooding where sustainable
1 Flooding	MNF41044	Probable medieval saltern	In the event of increased coastal flooding, potential deterioration to the site/structure.	No	Historical value	National (Group)	Н	Broader society	Extreme coastal flooding		No	Minimise disturbance from coastal management measures and protect from flooding where sustainable
1 Flooding	MNF41050	Probable medieval saltern	In the event of increased coastal flooding, potential deterioration to the site/structure.	No	Historical value	National (Group)	Н	Broader society	Extreme coastal flooding		No	Minimise disturbance from coastal management measures and protect from flooding where sustainable
1 Flooding	MNF41041	Post medieval ridge and furrow marks	In the event of increased coastal flooding, potential deterioration to the site/structure.	No	Historical value	Local	Н	Broader society	Extreme coastal flooding		No	Minimise disturbance from coastal management measures and protect from flooding where sustainable
1 Flooding	MNF41061	Undated linear feature	In the event of increased coastal flooding, potential deterioration to the site/structure.	No	Historical value	Local	Н	Broader society	Extreme coastal flooding		No	Minimise disturbance from coastal management measures and protect from flooding where sustainable
1 Flooding	MNF41075	Medieval ridge and furrow marks	In the event of increased coastal flooding, potential deterioration to the site/structure.	No	Historical value	Local	Н	Broader society	Extreme coastal flooding		No	Minimise disturbance from coastal management measures and protect from flooding where sustainable
1 Flooding	MNF3265	Site of undated saltworking mound	In the event of increased coastal flooding, potential deterioration to the site/structure.	No	Historical value	National (Group)	Н	Broader society	Extreme coastal flooding		No	Minimise disturbance from coastal management measures and protect from flooding where sustainable
1 Flooding	MNF31021	Possible medieval tofts	In the event of increased coastal flooding, potential deterioration to the site/structure.	No	Historical value	Local	Н	Broader society	Extreme coastal flooding		No	Minimise disturbance from coastal management measures and protect from flooding where sustainable
1 Flooding	MNF3259	Wolferton deserted medieval settlement	In the event of increased coastal flooding, potential deterioration to the site/structure.	No	Historical value	Local	Н	Broader society	Extreme coastal flooding		No	Minimise disturbance from coastal management measures and protect from flooding where sustainable
1 Flooding	MNF13591	Route of Lynn and Hunstanton Railway	In the event of increased coastal flooding, potential deterioration to the site/structure.	No	Historical value	Local	Н	Broader society	Extreme coastal flooding		No	Minimise disturbance from coastal management measures and protect from flooding where sustainable
1 Flooding	428314	Tower to Church of Saint Clement	In the event of increased coastal flooding, potential deterioration to the site/structure.	Yes	Historical value and landscape	National (Listed Building)	н	Broader society	Extreme coastal flooding		No	Avoid disturbance from coastal management measures and protect from flooding where sustainable
1 Flooding	428313	Church of St Clement	In the event of increased coastal flooding, potential deterioration to the site/structure.	Yes	Historical value and landscape	National (Listed Building)	Н	Broader society	Extreme coastal flooding		No	Avoid disturbance from coastal management measures and protect from flooding where sustainable
1 Flooding	488047	The Church Hall	In the event of increased coastal flooding, potential deterioration to the site/structure.	Yes	Historical value and landscape	National (Listed Building)	Н	Broader society	Extreme coastal flooding		No	Avoid disturbance from coastal management measures and protect from flooding where sustainable
1 Flooding	428318	Terrington Lodge	In the event of increased coastal flooding, potential deterioration to the site/structure.	Yes	Historical value and landscape	National (Listed Building)	Н	Broader society	Extreme coastal flooding		No	Avoid disturbance from coastal management measures and protect from flooding where sustainable
1 Flooding	428319	Stable Block North of Terrington Lodge	In the event of increased coastal flooding, potential deterioration to the site/structure.	Yes	Historical value and landscape	National (Listed Building)	Н	Broader society	Extreme coastal flooding		No	Avoid disturbance from coastal management measures and protect from flooding where sustainable
1 Flooding	428322	Barn 20m north of Emorsgate Farm	In the event of increased coastal flooding, potential deterioration to the site/structure.	Yes	Historical value and landscape	National (Listed Building)	Н	Broader society	Extreme coastal flooding		No	Avoid disturbance from coastal management measures and protect from flooding where sustainable
1 Flooding	428315	Old Beams	In the event of increased coastal flooding, potential deterioration to the site/structure.	Yes	Historical value and landscape	National (Listed Building)	Н	Broader society	Extreme coastal flooding		No	Avoid disturbance from coastal management measures and protect from flooding where sustainable
1 Flooding	428326	Lovells Cottage	In the event of increased coastal flooding, potential deterioration to the site/structure.	Yes	Historical value and landscape	National (Listed Building)	Н	Broader society	Extreme coastal flooding		No	Avoid disturbance from coastal management measures and protect from flooding where sustainable
1 Flooding	428616	17 and 19 Marshland Street	In the event of increased coastal flooding, potential deterioration to the site/structure.	Yes	Historical value and landscape	National (Listed Building)	Н	Broader society	Extreme coastal flooding		No	Avoid disturbance from coastal management measures and protect from flooding where sustainable
1 Flooding	428321	Emorsgate Farmhouse	In the event of increased coastal flooding, potential deterioration to the site/structure.	Yes	Historical value and landscape	National (Listed Building)	Н	Broader society	Extreme coastal flooding		No	Avoid disturbance from coastal management measures and protect from flooding where sustainable
1 Flooding	428324	Stable Block to Terrington Court	In the event of increased coastal flooding, potential deterioration to the site/structure.	Yes	Historical value and landscape	National (Listed Building)	Н	Broader society	Extreme coastal flooding		No	Avoid disturbance from coastal management measures and protect from flooding where sustainable
1 Flooding	428320	Tower House	In the event of increased coastal flooding, potential deterioration to the site/structure.	Yes	Historical value and landscape	National (Listed Building)	Н	Broader society	Extreme coastal flooding		No	Avoid disturbance from coastal management measures and protect from flooding where sustainable
1 Flooding	428323	Terrington Court including Walls and Entrance	In the event of increased coastal flooding, potential deterioration to the site/structure.	Yes	Historical value and landscape	National (Listed Building)	Н	Broader society	Extreme coastal flooding		No	Avoid disturbance from coastal management measures and protect from flooding where sustainable
1 Flooding	428316	Old Post Office	In the event of increased coastal flooding, potential deterioration to the site/structure.	Yes	Historical value and landscape	National (Listed Building)	Н	Broader society	Extreme coastal flooding		No	Avoid disturbance from coastal management measures and protect from flooding where sustainable
1 Flooding	428312	Memorial to C Hudson	In the event of increased coastal flooding, potential deterioration to the site/structure.	Yes	Historical value and landscape	National (Listed Building)	Н	Broader society	Extreme coastal flooding		No	Avoid disturbance from coastal management measures and protect from flooding where sustainable
1 Flooding	31121/428311/MN	Medieval cross	In the event of increased coastal flooding, potential deterioration to the site/structure.	Yes	Historical value and landscape	National (Scheduled Mon	Н	Broader society	Extreme coastal flooding		No	Avoid disturbance from coastal management measures and protect from flooding where sustainable
1 Flooding	384303	114 and 116 St Peter's Road	In the event of increased coastal flooding, potential deterioration to the site/structure.	Yes	Historical value and landscape	National (Listed Building)	н	Broader society	Extreme coastal flooding		No	Avoid disturbance from coastal management measures and protect from flooding where sustainable
1 Flooding	384306	Marlborough House	In the event of increased coastal flooding, potential deterioration to the site/structure.	Yes	Historical value and landscape	National (Listed Building)	н	Broader society	Extreme coastal flooding		No	Avoid disturbance from coastal management measures and protect from flooding where sustainable
1 Flooding	428310/MNF2193	St Margaret's Church, Clenchwarton	In the event of increased coastal flooding, potential deterioration to the site/structure.	Yes	Historical value and landscape	National (Listed Building)	Н	Broader society	Extreme coastal flooding		No	Avoid disturbance from coastal management measures and protect from flooding where sustainable
1 Flooding	384305	Church of St Peter	In the event of increased coastal flooding, potential deterioration to the site/structure.	Yes	Historical value and landscape	National (Listed Building)	Н	Broader society	Extreme coastal flooding		No	Avoid disturbance from coastal management measures and protect from flooding where sustainable

PDZ	Threat	ID	Description	Issue Associated with Feature	Affect policy?	Benefits Why is issue important	Scale	Issue Type / Theme	Who are the beneficiaries ?	What could effect its value?	Is there enough of this benefit?	Potential for substitution	Objective
1	Flooding	20823	Medieval settlement remains north of Kenwick Farm house	In the event of increased coastal flooding, potential deterioration to the site/structure.	Yes	Historical value and landscape	National (Listed Building)	Н	Broader society	Extreme coastal flooding		No	Avoid disturbance from coastal management measures and protect from flooding where sustainable
1	Flooding		Terrington St Clement Conservation Area	potential deterioration to the structures and	Yes	Historical value and landscape	National (Conservation Ar	Н	Broader society	Extreme coastal flooding		No	Avoid disturbance from coastal management measures and protect from flooding where sustainable
1	Flooding	20823	Medieval settlement remains north of Kenwick Farm house	In the event of increased coastal flooding, potential deterioration to the site.	Yes	Historical value and landscape	National (Scheduled Moni	Н	Broader society	Extreme coastal flooding		No	Avoid disturbance from coastal management measures and protect from flooding where sustainable
1	Flooding	30610	Medieval settlement of Babingley	In the event of increased coastal flooding, potential deterioration to the site.	Yes	Historical value and landscape	National (Scheduled Moni	Н	Broader society	Extreme coastal flooding		No	Avoid disturbance from coastal management measures and protect from flooding where sustainable
1	oreshore	MNF42599	Modern wreck used for target practice	In the event of encroachment of the sea and erosion, loss of historic site.	No	Historical value	Local	Н	Broader society	Foreshore erosion		No	Where possible, minimise the use of coastal management measures that exacerbate the rate of foreshore erosion
1	oreshore	MNF38248	Wreck of tank landing craft, Breast Sand	In the event of encroachment of the sea and erosion, loss of historic site.	No	Historical value	Local	Н	Broader society	Foreshore erosion		No	Where possible, minimise the use of coastal management measures that exacerbate the rate of foreshore erosion
1	oreshore	MNF18666	Modern ship wreck used as target practice	In the event of encroachment of the sea and erosion, loss of historic site.	No	Historical value	Local	Н	Broader society	Foreshore erosion		No	Where possible, minimise the use of coastal management measures that exacerbate the rate of foreshore erosion
1	oreshore	MNF45940	Undated salt working mounds	In the event of encroachment of the sea and erosion, loss of historic site.	No	Historical value	National (Group)	Н	Broader society	Foreshore erosion		No	Where possible, minimise the use of coastal management measures that exacerbate the rate of foreshore erosion
1	oreshore	MNF46563	Undated post alignment	In the event of encroachment of the sea and erosion, loss of historic site.	No	Historical value	Local	Н	Broader society	Foreshore erosion		No	Where possible, minimise the use of coastal management measures that exacerbate the rate of foreshore erosion
1	oreshore	MNF45942	Undated bank	In the event of encroachment of the sea and erosion, loss of historic site.	No	Historical value	Local	Н	Broader society	Foreshore erosion		No	Where possible, minimise the use of coastal management measures that exacerbate the rate of foreshore erosion
1	oreshore	MNF45943	Post medieval quay or jetty	In the event of encroachment of the sea and erosion, loss of historic site.	No	Historical value	Local	Н	Broader society	Foreshore erosion		No	Where possible, minimise the use of coastal management measures that exacerbate the rate of foreshore erosion
1	oreshore	MNF45944	Post medieval quay or jetty	In the event of encroachment of the sea and erosion, loss of historic site.	No	Historical value	Local	Н	Broader society	Foreshore erosion		No	Where possible, minimise the use of coastal management measures that exacerbate the rate of foreshore erosion
1	oreshore	MNF45941	Undated jetty remains	In the event of encroachment of the sea and erosion, loss of historic site.	No	Historical value	Local	Н	Broader society	Foreshore erosion		No	Where possible, minimise the use of coastal management measures that exacerbate the rate of foreshore erosion
1	oreshore	MNF13532	Eau Brink Cut	In the event of encroachment of the sea and erosion, loss of historic site.	No	Historical value	Local	Н	Broader society	Foreshore erosion		No	Where possible, minimise the use of coastal management measures that exacerbate the rate of foreshore erosion
1	oreshore	MNF45959	Mooring bollards of unknown date	In the event of encroachment of the sea and erosion, loss of historic site.	No	Historical value	Local	Н	Broader society	Foreshore erosion		No	Where possible, minimise the use of coastal management measures that exacerbate the rate of foreshore erosion
1	oreshore	MNF45956	Revetment of unknown date	In the event of encroachment of the sea and erosion, loss of historic site.	No	Historical value	Local	Н	Broader society	Foreshore erosion		No	Where possible, minimise the use of coastal management measures that exacerbate the rate of foreshore erosion
1	oreshore	MNF45949	Post medieval sea defence bank	In the event of encroachment of the sea and erosion, loss of historic site.	No	Historical value	Local	Н	Broader society	Foreshore erosion		No	Where possible, minimise the use of coastal management measures that exacerbate the rate of foreshore erosion
1	oreshore	MNF45947	Undated post alignment	In the event of encroachment of the sea and erosion, loss of historic site.	No	Historical value	Local	Н	Broader society	Foreshore erosion		No	Where possible, minimise the use of coastal management measures that exacerbate the rate of foreshore erosion
1	oreshore	MNF45954	Revetment, quay or landing stage of unknown date	In the event of encroachment of the sea and erosion, loss of historic site.	No	Historical value	Local	Н	Broader society	Foreshore erosion		No	Where possible, minimise the use of coastal management measures that exacerbate the rate of foreshore erosion
1	oreshore	MNF45953	Post medieval revetment, quay or landing stage	In the event of encroachment of the sea and erosion, loss of historic site.	No	Historical value	Local	Н	Broader society	Foreshore erosion		No	Where possible, minimise the use of coastal management measures that exacerbate the rate of foreshore erosion
1	oreshore	MNF45952	Post medieval sea defences	In the event of encroachment of the sea and erosion, loss of historic site.	No	Historical value	Local	Н	Broader society	Foreshore erosion		No	Where possible, minimise the use of coastal management measures that exacerbate the rate of foreshore erosion
1	oreshore	MNF45955	Jetty of unknown date	In the event of encroachment of the sea and erosion, loss of historic site.	No	Historical value	Local	Н	Broader society	Foreshore erosion		No	Where possible, minimise the use of coastal management measures that exacerbate the rate of foreshore erosion
1	oreshore	MNF45946	Undated possible sea defence wall	In the event of encroachment of the sea and erosion, loss of historic site.	No	Historical value	Local	Н	Broader society	Foreshore erosion		No	Where possible, minimise the use of coastal management measures that exacerbate the rate of foreshore erosion
1	oreshore	MNF45948	Undated or post medieval possible sea defence bank	In the event of encroachment of the sea and erosion, loss of historic site.	No	Historical value	Local	Н	Broader society	Foreshore erosion		No	Where possible, minimise the use of coastal management measures that exacerbate the rate of foreshore erosion
1	oreshore	MNF45951	Post medieval sea defences	In the event of encroachment of the sea and erosion, loss of historic site.	No	Historical value	Local	Н	Broader society	Foreshore erosion		No	Where possible, minimise the use of coastal management measures that exacerbate the rate of foreshore erosion
1	oreshore	MNF45945	Undated post group	In the event of encroachment of the sea and erosion, loss of historic site.	No	Historical value	Local	Н	Broader society	Foreshore erosion		No	Where possible, minimise the use of coastal management measures that exacerbate the rate of foreshore erosion
1	oreshore	MNF45950	Undated possible boundary marker or sea defence bank	In the event of encroachment of the sea and erosion, loss of historic site.	No	Historical value	Local	Н	Broader society	Foreshore erosion		No	Where possible, minimise the use of coastal management measures that exacerbate the rate of foreshore erosion
1	oreshore	MNF45958	Post medieval sea defences	In the event of encroachment of the sea and erosion, loss of historic site.	No	Historical value	Local	Н	Broader society	Foreshore erosion		No	Where possible, minimise the use of coastal management measures that exacerbate the rate of foreshore erosion
1	oreshore	MNF45969	Undated hide	In the event of encroachment of the sea and erosion, loss of historic site.	No	Historical value	Local	Н	Broader society	Foreshore erosion		No	Where possible, minimise the use of coastal management measures that exacerbate the rate of foreshore erosion
1	oreshore	MNF45966	Probable modern wildfowlers' hut	In the event of encroachment of the sea and erosion, loss of historic site.	No	Historical value	Local	Н	Broader society	Foreshore erosion		No	Where possible, minimise the use of coastal management measures that exacerbate the rate of foreshore erosion
1	oreshore	MNF43025	Two possible World War Two buildings	In the event of encroachment of the sea and erosion, loss of historic site.	No	Historical value	Local	Н	Broader society	Foreshore erosion		No	Where possible, minimise the use of coastal management measures that exacerbate the rate of foreshore erosion
1	oreshore	MNF42976	Earthworks and cropmarks of possible post medieval salt production site	In the event of encroachment of the sea and erosion, loss of historic site.	No	Historical value	Local	Н	Broader society	Foreshore erosion		No	Where possible, minimise the use of coastal management measures that exacerbate the rate of foreshore erosion
2	Erosion	MNF57114	Site of Queen Alexandra's Bungalow	In the event of encroachment of the sea and erosion, loss of historic site.	No	Historical value	Local	Н	Broader society	Coastal erosion		No	Minimise disturbance from coastal management measures and protect from loss where sustainable.
2	Erosion	MNF23145	Snettisham Scalp Boer War and World War Two military site	In the event of encroachment of the sea and erosion, loss of historic site.	No	Historical value	Regional	Н	Broader society	Coastal erosion		No	Minimise disturbance from coastal management measures and protect from loss where sustainable.
2	Erosion	MNF43019	Undated sea defence banks	In the event of encroachment of the sea and erosion, loss of historic site.	No	Historical value	Local	Н	Broader society	Coastal erosion		No	Minimise disturbance from coastal management measures and protect from loss where sustainable.
2	Erosion	MNF43020	Undated sea defence banks	In the event of encroachment of the sea and erosion, loss of historic site.	No	Historical value	Local	Н	Broader society	Coastal erosion		No	Minimise disturbance from coastal management measures and protect from loss where sustainable.
2	Erosion	MNF43021	Undated sea defence banks	In the event of encroachment of the sea and erosion, loss of historic site.	No	Historical value	Local	Н	Broader society	Coastal erosion		No	Minimise disturbance from coastal management measures and protect from loss where sustainable.
2	Erosion	MNF43022	Possible 19th century sea defence bank	In the event of encroachment of the sea and erosion, loss of historic site.	No	Historical value	Local	Н	Broader society	Coastal erosion		No	Minimise disturbance from coastal management measures and protect from loss where sustainable.
2	Erosion	MNF43029	Late post medieval sea defence bank	In the event of encroachment of the sea and erosion, loss of historic site.	No	Historical value	Local	Н	Broader society	Coastal erosion		No	Minimise disturbance from coastal management measures and protect from loss where sustainable.
2	Erosion	MNF43016	Earthwork of a 19th or 20th century sea bank	In the event of encroachment of the sea and erosion, loss of historic site.	No	Historical value	Local	Н	Broader society	Coastal erosion		No	Minimise disturbance from coastal management measures and protect from loss where sustainable.

PDZ T	hreat	ID	Description	Issue Associated with Feature	Affect policy?	Benefits Why is issue important	Scale	Issue Type / Theme	Who are the beneficiaries ?	What could effect its value?	Is there enough of this benefit?	Potential for substitution	Objective
2 Eros	sion	MNF45970	Undated quarry or salt works	In the event of encroachment of the sea and erosion, loss of historic site.	No	Historical value	Local	Н	Broader society	Coastal erosion		No	Minimise disturbance from coastal management measures and protect from loss where sustainable.
2 Ero	sion	MNF24558	Possible site of World War Two firing range	In the event of encroachment of the sea and erosion, loss of historic site.	No	Historical value	Local	н	Broader society	Coastal erosion		No	Minimise disturbance from coastal management measures and protect from loss where sustainable.
2 Ero	sion	MNF48440	Earthworks of possible post medieval extraction pits	In the event of encroachment of the sea and erosion, loss of historic site.	No	Historical value	Local	Н	Broader society	Coastal erosion		No	Minimise disturbance from coastal management measures and protect from loss where sustainable.
2 Ero	sion	MNF48540	Earthwork remains of a post medieval rifle butt	In the event of encroachment of the sea and erosion, loss of historic site.	No	Historical value	Local	н	Broader society	Coastal erosion		No	Minimise disturbance from coastal management measures and protect from loss where sustainable.
2 Ero	sion	MNF48500	Site of World War Two structure or pillbox	In the event of encroachment of the sea and erosion, loss of historic site.	No	Historical value	Local	н	Broader society	Coastal erosion		No	Minimise disturbance from coastal management measures and protect from loss where sustainable.
2 Ero	sion	MNF48497	Site of World War Two pillbox	In the event of encroachment of the sea and erosion, loss of historic site.	No	Historical value	Local	н	Broader society	Coastal erosion		No	Minimise disturbance from coastal management measures and protect from loss where sustainable.
2 Ero	sion	MNF46180	Material from World War Two beach defences	In the event of encroachment of the sea and erosion, loss of historic site.	No	Historical value	Local	Н	Broader society	Coastal erosion		No	Minimise disturbance from coastal management measures and protect from loss where sustainable.
2 Floo	oding	MNF23145	Snettisham Scalp Boer War and World War Two military site	In the event of increased coastal flooding, potential deterioration to the site/structure.	No	Historical value	Regional	Н	Broader society	Extreme coastal flooding		No	Minimise disturbance from coastal management measures and protect from flooding where sustainable
2 Floo	oding	MNF13757	Site of Etna Stone and Shingle Works Tramway	In the event of increased coastal flooding, potential deterioration to the site/structure.	No	Historical value	Local	Н	Broader society	Extreme coastal flooding		No	Minimise disturbance from coastal management measures and protect from flooding where sustainable
2 Floo	oding	MNF43021	Undated sea defence banks	In the event of increased coastal flooding, potential deterioration to the site/structure.	No	Historical value	Local	Н	Broader society	Extreme coastal flooding		No	Minimise disturbance from coastal management measures and protect from flooding where sustainable
2 Floo	oding	MNF43028	Late post medieval sea defence banks	In the event of increased coastal flooding, potential deterioration to the site/structure.	No	Historical value	Local	Н	Broader society	Extreme coastal flooding		No	Minimise disturbance from coastal management measures and protect from flooding where sustainable
2 Floo	oding	MNF43029	Late post medieval sea defence bank	In the event of increased coastal flooding, potential deterioration to the site/structure.	No	Historical value	Local	Н	Broader society	Extreme coastal flooding		No	Minimise disturbance from coastal management measures and protect from flooding where sustainable
2 Floo	oding	MNF43016	Earthwork of a 19th or 20th century sea bank	In the event of increased coastal flooding, potential deterioration to the site/structure.	No	Historical value	Local	Н	Broader society	Extreme coastal flooding		No	Minimise disturbance from coastal management measures and protect from flooding where sustainable
2 Floo	oding	MNF42998	Post medieval sea defence bank	In the event of increased coastal flooding, potential deterioration to the site/structure.	No	Historical value	Local	Н	Broader society	Extreme coastal flooding		No	Minimise disturbance from coastal management measures and protect from flooding where sustainable
2 Floo	oding	MNF32386	Site of World War Two military buildings, surviving anti-tank cubes	In the event of increased coastal flooding, potential deterioration to the site/structure.	No	Historical value	Local	Н	Broader society	Extreme coastal flooding		No	Minimise disturbance from coastal management measures and protect from flooding where sustainable
2 Floo	oding	MNF45970	Undated quarry or salt works	In the event of increased coastal flooding, potential deterioration to the site/structure.	No	Historical value	Local	Н	Broader society	Extreme coastal flooding		No	Minimise disturbance from coastal management measures and protect from flooding where sustainable
2 Floo	oding	MNF42972	Cropmarks of undated saltern mounds or post medieval sea bank	In the event of increased coastal flooding, potential deterioration to the site/structure.	No	Historical value	Local	Н	Broader society	Extreme coastal flooding		No	Minimise disturbance from coastal management measures and protect from flooding where sustainable
2 Floo	oding	MNF43014	Post medieval sea defence banks	In the event of increased coastal flooding, potential deterioration to the site/structure.	No	Historical value	Local	Н	Broader society	Extreme coastal flooding		No	Minimise disturbance from coastal management measures and protect from flooding where sustainable
2 Floo	oding	MNF24558	Possible site of World War Two firing range	In the event of increased coastal flooding, potential deterioration to the site/structure.	No	Historical value	Local	Н	Broader society	Extreme coastal flooding		No	Minimise disturbance from coastal management measures and protect from flooding where sustainable
2 Floo	oding	MNF42990	Site of World War Two emplacements and buildings	In the event of increased coastal flooding, potential deterioration to the site/structure.	No	Historical value	Local	Н	Broader society	Extreme coastal flooding		No	Minimise disturbance from coastal management measures and protect from flooding where sustainable
2 Floo	oding	MNF42980	Probable post medieval salt evaporation tanks	In the event of increased coastal flooding, potential deterioration to the site/structure.	No	Historical value	Local	Н	Broader society	Extreme coastal flooding		No	Minimise disturbance from coastal management measures and protect from flooding where sustainable
2 Floo	oding	MNF42981	Site of World War Two temporary camp	In the event of increased coastal flooding, potential deterioration to the site/structure.	No	Historical value	Local	Н	Broader society	Extreme coastal flooding		No	Minimise disturbance from coastal management measures and protect from flooding where sustainable
2 Floo	oding	MNF48443	Post medieval extraction site	In the event of increased coastal flooding, potential deterioration to the site/structure.	No	Historical value	Local	Н	Broader society	Extreme coastal flooding		No	Minimise disturbance from coastal management measures and protect from flooding where sustainable
2 Floo	oding	MNF42991	Probable 19th century sea defence bank	In the event of increased coastal flooding, potential deterioration to the site/structure.	No	Historical value	Local	Н	Broader society	Extreme coastal flooding		No	Minimise disturbance from coastal management measures and protect from flooding where sustainable
2 Floo	oding	MNF48444	Cropmarks and earthworks of post medieval extraction site	In the event of increased coastal flooding, potential deterioration to the site/structure.	No	Historical value	Local	Н	Broader society	Extreme coastal flooding		No	Minimise disturbance from coastal management measures and protect from flooding where sustainable
2 Floo	oding	MNF32390	World War Two Home Guard store or shelter	In the event of increased coastal flooding, potential deterioration to the site/structure.	No	Historical value	Local (Group)	Н	Broader society	Extreme coastal flooding		No	Minimise disturbance from coastal management measures and protect from flooding where sustainable
2 Floo	oding	MNF43009	Post medieval sea defence bank	In the event of increased coastal flooding, potential deterioration to the site/structure.	No	Historical value	Local	Н	Broader society	Extreme coastal flooding		No	Minimise disturbance from coastal management measures and protect from flooding where sustainable
2 Floo	oding	MNF48440	Earthworks of possible post medieval extraction pits	In the event of increased coastal flooding, potential deterioration to the site/structure.	No	Historical value	Local	Н	Broader society	Extreme coastal flooding		No	Minimise disturbance from coastal management measures and protect from flooding where sustainable Minimise disturbance from coastal management measures and
2 Floo	oding	MNF16499	Probable Roman salt production site	In the event of increased coastal flooding, potential deterioration to the site/structure. In the event of increased coastal flooding,	No	Historical value	Regional (Group)	Н	Broader society	Extreme coastal flooding		No	protect from flooding where sustainable Minimise disturbance from coastal management measures and
2 Floo	oding	MNF1573	Uncertain undated circular cropmark	potential deterioration to the site/structure.	No	Historical value	Local	Н		Extreme coastal flooding		No	protect from flooding where sustainable Minimise disturbance from coastal management measures and
2 Floo	oding		Probable 17th or 18th century sea defence bank	In the event of increased coastal flooding, potential deterioration to the site/structure. In the event of increased coastal flooding,	No	Historical value	Local	Н		Extreme coastal flooding		No	protect from flooding where sustainable Minimise disturbance from coastal management measures and
2 Floo	oding		Post medieval sea defence bank	potential deterioration to the site/structure.	No	Historical value	Local	Н	Broader society	Extreme coastal flooding		No	protect from flooding where sustainable Minimise disturbance from coastal management measures and
2 Floo	oding		Earthwork remains of a post medieval rifle butt	In the event of increased coastal flooding, potential deterioration to the site/structure.	No	Historical value	Local	Н	Broader society	Extreme coastal flooding		No	protect from flooding where sustainable Minimise disturbance from coastal management measures and
2 Floo	oding		Earthworks of probable post medieval sea and flood defences	In the event of increased coastal flooding, potential deterioration to the site/structure.	No	Historical value	Local	Н		Extreme coastal flooding		No	protect from flooding where sustainable Minimise disturbance from coastal management measures and
2 Floo	oding		Earthworks of medieval to post medieval salt and oyster processing site	In the event of increased coastal flooding, potential deterioration to the site/structure.	No	Historical value	Local	Н	Broader society	Extreme coastal flooding		No	protect from flooding where sustainable
2 Floo	oding		Cropmarks of possible post medieval sub-rectangular enclosure	In the event of increased coastal flooding, potential deterioration to the site/structure. In the event of increased coastal flooding,	No	Historical value	Local	Н		Extreme coastal flooding		No	Minimise disturbance from coastal management measures and protect from flooding where sustainable Minimise disturbance from coastal management measures and
2 Floo	oding			potential deterioration to the site/structure.	No	Historical value	Regional (Group)	Н		Extreme coastal flooding		No	protect from flooding where sustainable Minimise disturbance from coastal management measures and
2 Floo	oding		Possible World War Two structures	In the event of increased coastal flooding, potential deterioration to the site/structure.	No	Historical value	Local	Н		Extreme coastal flooding		No	protect from flooding where sustainable Minimise disturbance from coastal management measures and
2 Floo	oding		Roman saltern site and pottery finds	In the event of increased coastal flooding, potential deterioration to the site/structure.	No	Historical value	Regional (Group)	Н		Extreme coastal flooding		No	protect from flooding where sustainable Minimise disturbance from coastal management measures and
2 Floo	oding	MNF42987	Probable Roman saltern mounds	In the event of increased coastal flooding, potential deterioration to the site/structure.	No	Historical value	Regional (Group)	Н	Broader society	Extreme coastal flooding		No	protect from flooding where sustainable

PDZ Threat	ID	Description	Issue Associated with Feature	Affect policy?	Benefits Why is issue important	Scale	Issue Type / Theme	Who are the beneficiaries ?	What could effect its value?	Is there enough of this benefit?	Potential for substitution	Objective
2 Flooding	MNF40265	Cropmarks of possible Roman field system	In the event of increased coastal flooding, potential deterioration to the site/structure.	No	Historical value	Local	Н	Broader society	Extreme coastal flooding		No	Minimise disturbance from coastal management measures and protect from flooding where sustainable
2 Flooding	MNF43011	Undated rectangular mound	In the event of increased coastal flooding, potential deterioration to the site/structure.	No	Historical value	Local	Н	Broader society	Extreme coastal flooding		No	Minimise disturbance from coastal management measures and protect from flooding where sustainable
2 Flooding	MNF1562	Roman saltern site and pottery finds	In the event of increased coastal flooding, potential deterioration to the site/structure.	No	Historical value	Regional (Group)	Н	Broader society	Extreme coastal flooding		No	Minimise disturbance from coastal management measures and protect from flooding where sustainable
2 Flooding	MNF42975	Post medieval sea defence bank	In the event of increased coastal flooding, potential deterioration to the site/structure.	No	Historical value	Local	Н	Broader society	Extreme coastal flooding		No	Minimise disturbance from coastal management measures and protect from flooding where sustainable
2 Flooding	MNF48492	Post medieval to modern earthwork bank	In the event of increased coastal flooding, potential deterioration to the site/structure.	No	Historical value	Local	Н	Broader society	Extreme coastal flooding		No	Minimise disturbance from coastal management measures and protect from flooding where sustainable
2 Flooding	MNF48533	Earthworks of medieval to post medieval salterns	In the event of increased coastal flooding, potential deterioration to the site/structure.	No	Historical value	Local	Н	Broader society	Extreme coastal flooding		No	Minimise disturbance from coastal management measures and protect from flooding where sustainable
2 Flooding	MNF48528	Cropmarks of probable medieval to post medieval salterns	In the event of increased coastal flooding, potential deterioration to the site/structure.	No	Historical value	Local	Н	Broader society	Extreme coastal flooding		No	Minimise disturbance from coastal management measures and protect from flooding where sustainable
2 Flooding	MNF48493	Medieval to post medieval earthwork enclosure	In the event of increased coastal flooding, potential deterioration to the site/structure.	No	Historical value	Local	Н	Broader society	Extreme coastal flooding		No	Minimise disturbance from coastal management measures and protect from flooding where sustainable
2 Flooding	MNF32385	World War Two anti tank cubes	In the event of increased coastal flooding, potential deterioration to the site/structure.	No	Historical value	Local	Н	Broader society	Extreme coastal flooding		No	Minimise disturbance from coastal management measures and protect from flooding where sustainable
2 Flooding	MNF48495	World War Two pit or hollow	In the event of increased coastal flooding, potential deterioration to the site/structure.	No	Historical value	Local	Н	Broader society	Extreme coastal flooding		No	Minimise disturbance from coastal management measures and protect from flooding where sustainable
2 Flooding	MNF42986	Late Iron Age or Roman enclosure and linear features	In the event of increased coastal flooding, potential deterioration to the site/structure.	No	Historical value	Local	Н	Broader society	Extreme coastal flooding		No	Minimise disturbance from coastal management measures and protect from flooding where sustainable
2 Flooding	MNF48530	Cropmarks of possible post medieval ditched enclosure	In the event of increased coastal flooding, potential deterioration to the site/structure.	No	Historical value	Local	Н	Broader society	Extreme coastal flooding		No	Minimise disturbance from coastal management measures and protect from flooding where sustainable
2 Flooding	MNF48494	Post medieval to modern earthwork bank	In the event of increased coastal flooding, potential deterioration to the site/structure.	No	Historical value	Local	Н	Broader society	Extreme coastal flooding		No	Minimise disturbance from coastal management measures and protect from flooding where sustainable
2 Flooding	MNF48496	Site of World War Two structure	In the event of increased coastal flooding, potential deterioration to the site/structure.	No	Historical value	Local	Н	Broader society	Extreme coastal flooding		No	Minimise disturbance from coastal management measures and protect from flooding where sustainable
2 Flooding	MNF48453	Medieval to post medieval drainage ditches	In the event of increased coastal flooding, potential deterioration to the site/structure.	No	Historical value	Local	Н	Broader society	Extreme coastal flooding		No	Minimise disturbance from coastal management measures and protect from flooding where sustainable
2 Flooding	MNF48529	Cropmarks of probable post medieval ditches or drains	In the event of increased coastal flooding, potential deterioration to the site/structure.	No	Historical value	Local	Н	Broader society	Extreme coastal flooding		No	Minimise disturbance from coastal management measures and protect from flooding where sustainable
2 Flooding	MNF23516	World War Two pillbox	In the event of increased coastal flooding, potential deterioration to the site/structure.	No	Historical value	Local (Group)	Н	Broader society	Extreme coastal flooding		No	Minimise disturbance from coastal management measures and protect from flooding where sustainable
2 Flooding	MNF28166	Post medieval duck decoy	In the event of increased coastal flooding, potential deterioration to the site/structure.	No	Historical value	Local	Н	Broader society	Extreme coastal flooding		No	Minimise disturbance from coastal management measures and protect from flooding where sustainable
2 Flooding	MNF23515	World War Two pillbox and spigot mortar emplacement	In the event of increased coastal flooding, potential deterioration to the site/structure.	No	Historical value	Local	Н	Broader society	Extreme coastal flooding		No	Minimise disturbance from coastal management measures and protect from flooding where sustainable
2 Flooding	MNF48447	World War Two defensive earthworks	In the event of increased coastal flooding, potential deterioration to the site/structure.	No	Historical value	Local	Н	Broader society	Extreme coastal flooding		No	Minimise disturbance from coastal management measures and protect from flooding where sustainable
2 Flooding	MNF48487	Post medieval oyster beds	In the event of increased coastal flooding, potential deterioration to the site/structure.	No	Historical value	Local	Н	Broader society	Extreme coastal flooding		No	Minimise disturbance from coastal management measures and protect from flooding where sustainable
2 Flooding	MNF43010	Probable post medieval bank	In the event of increased coastal flooding, potential deterioration to the site/structure.	No	Historical value	Local	Н	Broader society	Extreme coastal flooding		No	Minimise disturbance from coastal management measures and protect from flooding where sustainable
2 Flooding	MNF1462	Medieval to post medieval oyster beds	In the event of increased coastal flooding, potential deterioration to the site/structure.	No	Historical value	Local	Н	Broader society	Extreme coastal flooding		No	Minimise disturbance from coastal management measures and protect from flooding where sustainable
2 Flooding	MNF48486	Post medieval earthwork enclosure	In the event of increased coastal flooding, potential deterioration to the site/structure.	No	Historical value	Local	Н	Broader society	Extreme coastal flooding		No	Minimise disturbance from coastal management measures and protect from flooding where sustainable
2 Flooding	MNF48483	Site of World War Two gun emplacements	In the event of increased coastal flooding, potential deterioration to the site/structure.	No	Historical value	Local	Н	Broader society	Extreme coastal flooding		No	Minimise disturbance from coastal management measures and protect from flooding where sustainable
2 Flooding	MNF48481	Earthwork of post medieval sea bank	In the event of increased coastal flooding, potential deterioration to the site/structure.	No	Historical value	Local	Н	Broader society	Extreme coastal flooding		No	Minimise disturbance from coastal management measures and protect from flooding where sustainable
2 Flooding	MNF48482	Cropmarks of possible post medieval water meadows	In the event of increased coastal flooding, potential deterioration to the site/structure.	No	Historical value	Local	Н	Broader society	Extreme coastal flooding		No	Minimise disturbance from coastal management measures and protect from flooding where sustainable
2 Flooding	MNF48450	Earthworks and cropmarks of medieval to post medieval banks	In the event of increased coastal flooding, potential deterioration to the site/structure.	No	Historical value	Local	Н	Broader society	Extreme coastal flooding		No	Minimise disturbance from coastal management measures and protect from flooding where sustainable
2 Flooding	MNF1461	Medieval to post medieval oyster beds	In the event of increased coastal flooding, potential deterioration to the site/structure.	No	Historical value	Local	Н	Broader society	Extreme coastal flooding		No	Minimise disturbance from coastal management measures and protect from flooding where sustainable
2 Flooding	MNF48488	Earthwork of medieval to post medieval building platform	In the event of increased coastal flooding, potential deterioration to the site/structure.	No	Historical value	Local	Н	Broader society	Extreme coastal flooding		No	Minimise disturbance from coastal management measures and protect from flooding where sustainable
2 Flooding	MNF42995	Probable 19th century sea defence bank	In the event of increased coastal flooding, potential deterioration to the site/structure.	No	Historical value	Local	н	Broader society	Extreme coastal flooding		No	Minimise disturbance from coastal management measures and protect from flooding where sustainable
2 Flooding	MNF43008	Earthworks of banks, mound and irregular embanked feature	In the event of increased coastal flooding, potential deterioration to the site/structure.	No	Historical value	Local	н	Broader society	Extreme coastal flooding		No	Minimise disturbance from coastal management measures and protect from flooding where sustainable
2 Flooding	MNF48454	Earthworks of medieval to post medieval ridge and furrow	In the event of increased coastal flooding, potential deterioration to the site/structure.	No	Historical value	Local	н	Broader society	Extreme coastal flooding		No	Minimise disturbance from coastal management measures and protect from flooding where sustainable
2 Flooding	MNF48532	Cropmark of medieval ridge and furrow	In the event of increased coastal flooding, potential deterioration to the site/structure.	No	Historical value	Local	н	Broader society	Extreme coastal flooding		No	Minimise disturbance from coastal management measures and protect from flooding where sustainable
2 Flooding	MNF48500	Site of World War Two structure or pillbox	In the event of increased coastal flooding, potential deterioration to the site/structure.	No	Historical value	Local	Н	Broader society	Extreme coastal flooding		No	Minimise disturbance from coastal management measures and protect from flooding where sustainable
2 Flooding	MNF48497	Site of World War Two pillbox	In the event of increased coastal flooding, potential deterioration to the site/structure.	No	Historical value	Local	Н	Broader society	Extreme coastal flooding		No	Minimise disturbance from coastal management measures and protect from flooding where sustainable
2 Flooding	MNF48470	Earthwork of post medieval sea bank	In the event of increased coastal flooding, potential deterioration to the site/structure.	No	Historical value	Local	н	Broader society	Extreme coastal flooding		No	Minimise disturbance from coastal management measures and protect from flooding where sustainable
2 Flooding	MNF21846	Cropmarks of probable Late Iron Age or Roman square enclosure	In the event of increased coastal flooding, potential deterioration to the site/structure.	No	Historical value	Local	н	Broader society	Extreme coastal flooding		No	Minimise disturbance from coastal management measures and protect from flooding where sustainable
2 Flooding	MNF1460	Medieval to post medieval oyster beds	In the event of increased coastal flooding, potential deterioration to the site/structure.	No	Historical value	Local	Н	Broader society	Extreme coastal flooding		No	Minimise disturbance from coastal management measures and protect from flooding where sustainable
2 Flooding	MNF48509	Post medieval oyster beds and pits	In the event of increased coastal flooding, potential deterioration to the site/structure.	No	Historical value	Local	Н	Broader society	Extreme coastal flooding		No	Minimise disturbance from coastal management measures and protect from flooding where sustainable

PDZ Threat	ID	Description	Issue Associated with Feature	Affect policy?	Benefits Why is issue important	Scale	Issue Type / Theme	Who are the beneficiaries ?	What could effect its value?	Is there enough of this benefit?	Potential for substitution	Objective
2 Flooding	MNF48511	Medieval to post medieval earthwork ditches	In the event of increased coastal flooding, potential deterioration to the site/structure.	No	Historical value	Local	Н	Broader society	Extreme coastal flooding		No	Minimise disturbance from coastal management measures and protect from flooding where sustainable
2 Flooding	MNF48469	Cropmarks and earthworks of medieval to post medieval water meadows	In the event of increased coastal flooding, potential deterioration to the site/structure.	No	Historical value	Local	Н	Broader society	Extreme coastal flooding		No	Minimise disturbance from coastal management measures and protect from flooding where sustainable
2 Flooding	MNF16500	Cropmark of a possible medieval saltern mound	In the event of increased coastal flooding, potential deterioration to the site/structure.	No	Historical value	Local	н	Broader society	Extreme coastal flooding		No	Minimise disturbance from coastal management measures and protect from flooding where sustainable
2 Flooding	MNF48451	Cropmark of post medieval bank	In the event of increased coastal flooding, potential deterioration to the site/structure.	No	Historical value	Local	н	Broader society	Extreme coastal flooding		No	Minimise disturbance from coastal management measures and protect from flooding where sustainable
2 Flooding	MNF48510	Site of World War Two gun emplacement	In the event of increased coastal flooding, potential deterioration to the site/structure.	No	Historical value	Local	н	Broader society	Extreme coastal flooding		No	Minimise disturbance from coastal management measures and protect from flooding where sustainable
2 Flooding	MNF48452	Cropmarks of probable post medieval field boundaries	In the event of increased coastal flooding, potential deterioration to the site/structure.	No	Historical value	Local	Н	Broader society	Extreme coastal flooding		No	Minimise disturbance from coastal management measures and protect from flooding where sustainable
2 Flooding	MNF48501	Cropmark of post medieval sea bank	In the event of increased coastal flooding, potential deterioration to the site/structure.	No	Historical value	Local	Н	Broader society	Extreme coastal flooding		No	Minimise disturbance from coastal management measures and protect from flooding where sustainable
2 Flooding	MNF48508	Linear cropmarks of unknown date	In the event of increased coastal flooding, potential deterioration to the site/structure.	No	Historical value	Local	Н	Broader society	Extreme coastal flooding		No	Minimise disturbance from coastal management measures and protect from flooding where sustainable
2 Flooding	MNF30304	Cropmark of possible Roman enclosures and linear features	In the event of increased coastal flooding, potential deterioration to the site/structure.	No	Historical value	Local	Н	Broader society	Extreme coastal flooding		No	Minimise disturbance from coastal management measures and protect from flooding where sustainable
2 Flooding	MNF48489	Linear cropmarks of unknown date	In the event of increased coastal flooding, potential deterioration to the site/structure.	No	Historical value	Local	Н	Broader society	Extreme coastal flooding		No	Minimise disturbance from coastal management measures and protect from flooding where sustainable
2 Flooding	MNF3263	Undated salt works	In the event of increased coastal flooding, potential deterioration to the site/structure.	No	Historical value	Local	Н	Broader society	Extreme coastal flooding		No	Minimise disturbance from coastal management measures and protect from flooding where sustainable
2 Flooding	MNF44328	Cropmarks of unknown date	In the event of increased coastal flooding, potential deterioration to the site/structure.	No	Historical value	Local	Н	Broader society	Extreme coastal flooding		No	Minimise disturbance from coastal management measures and protect from flooding where sustainable
2 Flooding	MNF33387	Post medieval water meadows	In the event of increased coastal flooding, potential deterioration to the site/structure.	No	Historical value	Local	н	Broader society	Extreme coastal flooding		No	Minimise disturbance from coastal management measures and protect from flooding where sustainable
2 Flooding	MNF48514	Earthworks of post medieval oyster beds	In the event of increased coastal flooding, potential deterioration to the site/structure.	No	Historical value	Local	Н	Broader society	Extreme coastal flooding		No	Minimise disturbance from coastal management measures and protect from flooding where sustainable
2 Flooding	MNF41935	Undated rectilinear enclosure	In the event of increased coastal flooding, potential deterioration to the site/structure.	No	Historical value	Local	Н	Broader society	Extreme coastal flooding		No	Minimise disturbance from coastal management measures and protect from flooding where sustainable
2 Flooding	MNF13032	Cropmarks of Iron Age to Roman field systems and enclosures	In the event of increased coastal flooding, potential deterioration to the site/structure.	No	Historical value	Local	Н	Broader society	Extreme coastal flooding		No	Minimise disturbance from coastal management measures and protect from flooding where sustainable
2 Flooding	MNF48512	Cropmarks of post medieval banks and ditches	In the event of increased coastal flooding, potential deterioration to the site/structure.	No	Historical value	Local	Н	Broader society	Extreme coastal flooding		No	Minimise disturbance from coastal management measures and protect from flooding where sustainable
2 Flooding	MNF48490	Cropmarks of possible post medieval field boundaries and road	In the event of increased coastal flooding, potential deterioration to the site/structure.	No	Historical value	Local	Н	Broader society	Extreme coastal flooding		No	Minimise disturbance from coastal management measures and protect from flooding where sustainable
2 Flooding	MNF46180	Material from World War Two beach defences	In the event of increased coastal flooding, potential deterioration to the site/structure.	No	Historical value	Local	Н	Broader society	Extreme coastal flooding		No	Minimise disturbance from coastal management measures and protect from flooding where sustainable
2 Flooding	MNF42971	Roman or medieval saltern mounds	In the event of increased coastal flooding, potential deterioration to the site/structure.	No	Historical value	National (Group)	Н	Broader society	Extreme coastal flooding		No	Minimise disturbance from coastal management measures and protect from flooding where sustainable
2 Flooding	MNF48502	Cropmark of post medieval sea bank	In the event of increased coastal flooding, potential deterioration to the site/structure.	No	Historical value	Local	Н	Broader society	Extreme coastal flooding		No	Minimise disturbance from coastal management measures and protect from flooding where sustainable
2 Flooding	MNF44327	Cropmark of ring ditch	In the event of increased coastal flooding, potential deterioration to the site/structure.	No	Historical value	Local	Н	Broader society	Extreme coastal flooding		No	Minimise disturbance from coastal management measures and protect from flooding where sustainable
2 Flooding	MNF48507	Cropmark of a Late Iron Age to Roman trackway	In the event of increased coastal flooding, potential deterioration to the site/structure.	No	Historical value	Local	Н	Broader society	Extreme coastal flooding		No	Minimise disturbance from coastal management measures and protect from flooding where sustainable
2 Flooding	MNF48503	Medieval to post medieval drainage earthworks	In the event of increased coastal flooding, potential deterioration to the site/structure.	No	Historical value	Local	Н	Broader society	Extreme coastal flooding		No	Minimise disturbance from coastal management measures and protect from flooding where sustainable
2 Flooding	MNF48513	Site of World War Two gun emplacement and trench	In the event of increased coastal flooding, potential deterioration to the site/structure.	No	Historical value	Local	Н	Broader society	Extreme coastal flooding		No	Minimise disturbance from coastal management measures and protect from flooding where sustainable
2 Flooding	MNF48506	Cropmarks and earthworks of Late Iron Age to post medieval ditches and trackways	In the event of increased coastal flooding, potential deterioration to the site/structure.	No	Historical value	Local	Н	Broader society	Extreme coastal flooding		No	Minimise disturbance from coastal management measures and protect from flooding where sustainable
2 Flooding	MNF21847	THIS SITE IS NOW RECORDED UNDER NHER 26626	In the event of increased coastal flooding, potential deterioration to the site/structure.	No	Historical value	Local	Н	Broader society	Extreme coastal flooding		No	Minimise disturbance from coastal management measures and protect from flooding where sustainable
2 Flooding	MNF48491	Cropmarks and earthworks of possible drainage ditches and field boundaries	In the event of increased coastal flooding, potential deterioration to the site/structure.	No	Historical value	Local	Н	Broader society	Extreme coastal flooding		No	Minimise disturbance from coastal management measures and protect from flooding where sustainable
2 Flooding	MNF48504	Linear cropmarks of unknown date	In the event of increased coastal flooding, potential deterioration to the site/structure.	No	Historical value	Local	Н	Broader society	Extreme coastal flooding		No	Minimise disturbance from coastal management measures and protect from flooding where sustainable
2 Flooding	MNF42999	Probable Roman and post Roman field systems and droveways	In the event of increased coastal flooding, potential deterioration to the site/structure.	No	Historical value	Local	Н	Broader society	Extreme coastal flooding		No	Minimise disturbance from coastal management measures and protect from flooding where sustainable
2 Flooding	MNF42978	Possible ridge and furrow or water meadow earthworks	In the event of increased coastal flooding, potential deterioration to the site/structure.	No	Historical value	Local	Н	Broader society	Extreme coastal flooding		No	Minimise disturbance from coastal management measures and protect from flooding where sustainable
2 Flooding	MNF39737	Possible ridge and furrow or water meadow earthworks	In the event of increased coastal flooding, potential deterioration to the site/structure.	No	Historical value	Local	Н	Broader society	Extreme coastal flooding		No	Minimise disturbance from coastal management measures and protect from flooding where sustainable
2 Flooding	MNF1515	Possible Roman pottery kiln and metal working site	In the event of increased coastal flooding, potential deterioration to the site/structure.	No	Historical value	Regional	Н	Broader society	Extreme coastal flooding		No	Minimise disturbance from coastal management measures and protect from flooding where sustainable
2 Flooding	MNF28850	Iron Age coin hoard and multi-period finds	In the event of increased coastal flooding, potential deterioration to the site/structure.	No	Historical value	Local	Н	Broader society	Extreme coastal flooding		No	Minimise disturbance from coastal management measures and protect from flooding where sustainable
2 Flooding	MNF48525	Medieval to post medieval ridge and furrow	In the event of increased coastal flooding, potential deterioration to the site/structure.	No	Historical value	Local	Н	Broader society	Extreme coastal flooding		No	Minimise disturbance from coastal management measures and protect from flooding where sustainable
2 Flooding	MNF44323	Medieval manorial earthworks	In the event of increased coastal flooding, potential deterioration to the site/structure.	No	Historical value	Local	Н	Broader society	Extreme coastal flooding		No	Minimise disturbance from coastal management measures and protect from flooding where sustainable
2 Flooding	MNF42989	Extensive Late Iron Age to Roman settlement	In the event of increased coastal flooding, potential deterioration to the site/structure.	No	Historical value	Regional	Н	Broader society	Extreme coastal flooding		No	Minimise disturbance from coastal management measures and protect from flooding where sustainable
2 Flooding	MNF1454	Medieval fishpond or mill leat	In the event of increased coastal flooding, potential deterioration to the site/structure.	No	Historical value	Local	Н	Broader society	Extreme coastal flooding		No	Minimise disturbance from coastal management measures and protect from flooding where sustainable
2 Flooding	MNF1457	Possible site of Thorpe Mill	In the event of increased coastal flooding, potential deterioration to the site/structure.	No	Historical value	Local	Н	Broader society	Extreme coastal flooding		No	Minimise disturbance from coastal management measures and protect from flooding where sustainable
2 Flooding	MNF1444	Site of possible medieval monastic cell or grange	In the event of increased coastal flooding, potential deterioration to the site/structure.	No	Historical value	Local	Н	Broader society	Extreme coastal flooding		No	Minimise disturbance from coastal management measures and protect from flooding where sustainable

PDZ Threat	ID	Description	Issue Associated with Feature	Affect policy?	Benefits Why is issue important	Scale	Issue Type / Theme	Who are the beneficiaries ?	What could effect its value?	Is there enough of this benefit?	Potential for substitution	Objective
2 Flooding	MNF1439	Late Saxon or medieval salt works	In the event of increased coastal flooding, potential deterioration to the site/structure.	No	Historical value	National (Group)	Н	Broader society	Extreme coastal flooding		No	Minimise disturbance from coastal management measures and protect from flooding where sustainable
2 Flooding	MNF39736	Possible water meadow	In the event of increased coastal flooding, potential deterioration to the site/structure.	No	Historical value	Local	н	Broader society	Extreme coastal flooding		No	Minimise disturbance from coastal management measures and protect from flooding where sustainable
2 Flooding	MNF16486	Ring ditch of unknown date	In the event of increased coastal flooding, potential deterioration to the site/structure.	No	Historical value	Local	Н	Broader society	Extreme coastal flooding		No	Minimise disturbance from coastal management measures and protect from flooding where sustainable
2 Flooding	MNF1455	Medieval to post medieval salt works	In the event of increased coastal flooding, potential deterioration to the site/structure.	No	Historical value	Local	н	Broader society	Extreme coastal flooding		No	Minimise disturbance from coastal management measures and protect from flooding where sustainable
2 Flooding	MNF48517	Cropmark of bank and ditch of unknown date	In the event of increased coastal flooding, potential deterioration to the site/structure.	No	Historical value	Local	н	Broader society	Extreme coastal flooding		No	Minimise disturbance from coastal management measures and protect from flooding where sustainable
2 Flooding	MNF43005	Probable Late Iron Age and early Roman field system	In the event of increased coastal flooding, potential deterioration to the site/structure.	No	Historical value	Local	Н	Broader society	Extreme coastal flooding		No	Minimise disturbance from coastal management measures and protect from flooding where sustainable
2 Flooding	MNF20199	Roman and medieval finds from a probable Late Iron Age to early Roman field system	In the event of increased coastal flooding, potential deterioration to the site/structure.	No	Historical value	Local	Н	Broader society	Extreme coastal flooding		No	Minimise disturbance from coastal management measures and protect from flooding where sustainable
2 Flooding	MNF44321	Earthwork of Bronze Age round barrow	In the event of increased coastal flooding, potential deterioration to the site/structure.	No	Historical value	Local	Н	Broader society	Extreme coastal flooding		No	Minimise disturbance from coastal management measures and protect from flooding where sustainable
2 Flooding	MNF44325	Cropmark of linear feature of unknown date	In the event of increased coastal flooding, potential deterioration to the site/structure.	No	Historical value	Local	Н	Broader society	Extreme coastal flooding		No	Minimise disturbance from coastal management measures and protect from flooding where sustainable
2 Flooding	MNF25752	Undated linear ditches recorded on Snettisham bypass	In the event of increased coastal flooding, potential deterioration to the site/structure.	No	Historical value	Local	Н	Broader society	Extreme coastal flooding		No	Minimise disturbance from coastal management measures and protect from flooding where sustainable
2 Flooding	MNF13591	Route of Lynn and Hunstanton Railway	In the event of increased coastal flooding, potential deterioration to the site/structure.	No	Historical value	Local	Н	Broader society	Extreme coastal flooding		No	Minimise disturbance from coastal management measures and protect from flooding where sustainable
2 Flooding	MNF1576	Complex cropmark site including medieval moated manor of Gelham Hall	In the event of increased coastal flooding,	No	Historical value	Local	Н	Broader society	Extreme coastal flooding		No	Minimise disturbance from coastal management measures and protect from flooding where sustainable
2 Flooding	MNF42977	Probable Roman field system and droveways	In the event of increased coastal flooding, potential deterioration to the site/structure.	No	Historical value	Local	Н	Broader society	Extreme coastal flooding		No	Minimise disturbance from coastal management measures and protect from flooding where sustainable
2 Flooding	MNF11829	Multi-period finds from probable Roman field systems	In the event of increased coastal flooding, potential deterioration to the site/structure.	No	Historical value	Local	Н	Broader society	Extreme coastal flooding		No	Minimise disturbance from coastal management measures and protect from flooding where sustainable
2 Flooding	MNF41312	Medieval pit and other features at Mill House	In the event of increased coastal flooding, potential deterioration to the site/structure.	No	Historical value	Local	Н	Broader society	Extreme coastal flooding		No	Minimise disturbance from coastal management measures and protect from flooding where sustainable
2 Flooding	MNF48467	Earthworks and cropmarks of post medieval drainage ditches and water meadows	In the event of increased coastal flooding, potential deterioration to the site/structure.	No	Historical value	Local	Н	Broader society	Extreme coastal flooding		No	Minimise disturbance from coastal management measures and protect from flooding where sustainable
2 Flooding		Sedgeford Conservation Area	In the event of increased coastal flooding, potential deterioration to the site/structure.	Yes	Historical value and landscape	National (Conservation A	Н	Broader society	Extreme coastal flooding		No	Avoid disturbance from coastal management measures and protect from flooding where sustainable
2 Flooding		Heacham Conservation Area	In the event of increased coastal flooding, potential deterioration to the site/structure.	Yes	Historical value and landscape	National (Conservation A	Н	Broader society	Extreme coastal flooding		No	Avoid disturbance from coastal management measures and protect from flooding where sustainable
2 Flooding	221421	The Round House	In the event of increased coastal flooding, potential deterioration to the site/structure.	Yes	Historical value and landscape	National (Listed Building)	Н	Broader society	Extreme coastal flooding		No	Avoid disturbance from coastal management measures and protect from flooding where sustainable
2 Flooding	221277	Sedgeford Hall	In the event of increased coastal flooding, potential deterioration to the site/structure.	Yes	Historical value and landscape	National (Listed Building)	Н	Broader society	Extreme coastal flooding		No	Avoid disturbance from coastal management measures and protect from flooding where sustainable
2 Flooding	221278	Barn	In the event of increased coastal flooding, potential deterioration to the site/structure.	Yes	Historical value and landscape	National (Listed Building)	Н	Broader society	Extreme coastal flooding		No	Avoid disturbance from coastal management measures and protect from flooding where sustainable
2 Flooding	221279	West Hall Farm House	In the event of increased coastal flooding, potential deterioration to the site/structure.	Yes	Historical value and landscape	National (Listed Building)	Н	Broader society	Extreme coastal flooding		No	Avoid disturbance from coastal management measures and protect from flooding where sustainable
2 Flooding	221199/MNF48295	Millbridge Nursing Home, 4 Lynn Road (formerly listed as Loo Water)	In the event of increased coastal flooding, potential deterioration to the site/structure.	Yes	Historical value and landscape	National (Listed Building)	Н	Broader society	Extreme coastal flooding		No	Avoid disturbance from coastal management measures and protect from flooding where sustainable
2 Flooding	30617	Moated site and associated earthworks 200m south west of St Nicholas' Church	In the event of increased coastal flooding	Yes	Historical value and landscape	National (Scheduled Mon	Н	Broader society	Extreme coastal flooding		No	Avoid disturbance from coastal management measures and protect from flooding where sustainable
2 Flooding	30618	Moated site and associated earthworks at Shernborne Hall	In the event of increased coastal flooding, potential deterioration to the site/structure.	Yes	Historical value and landscape	National (Scheduled Mon	Н	Broader society	Extreme coastal flooding		No	Avoid disturbance from coastal management measures and protect from flooding where sustainable
2 Foreshore	MNF57114	Site of Queen Alexandra's Bungalow	In the event of encroachment of the sea and erosion, loss of historic site.	No	Historical value	Local	Н	Broader society	Foreshore erosion		No	Where possible, minimise the use of coastal management measures that exacerbate the rate of foreshore erosion
2 Foreshore	MNF23145	Snettisham Scalp Boer War and World War Two military site	In the event of encroachment of the sea and erosion, loss of historic site.	No	Historical value	Regional	Н	Broader society	Foreshore erosion		No	Where possible, minimise the use of coastal management measures that exacerbate the rate of foreshore erosion
2 Foreshore	MNF45986	Site of pre-World War Two sea defences	In the event of encroachment of the sea and erosion, loss of historic site.	No	Historical value	Local	н	Broader society	Foreshore erosion		No	Where possible, minimise the use of coastal management measures that exacerbate the rate of foreshore erosion
2 Foreshore	MNF43024	Undated sea defences	In the event of encroachment of the sea and erosion, loss of historic site.	No	Historical value	Local	Н	Broader society	Foreshore erosion		No	Where possible, minimise the use of coastal management measures that exacerbate the rate of foreshore erosion
2 Foreshore	MNF43023	Post medieval to modern jetty	In the event of encroachment of the sea and erosion, loss of historic site.	No	Historical value	Local	Н	Broader society	Foreshore erosion		No	Where possible, minimise the use of coastal management measures that exacerbate the rate of foreshore erosion
2 Foreshore	MNF43026	Two possible World War Two buildings	In the event of encroachment of the sea and erosion, loss of historic site.	No	Historical value	Local	Н	Broader society	Foreshore erosion		No	Where possible, minimise the use of coastal management measures that exacerbate the rate of foreshore erosion
2 Foreshore	MNF45967	Thirteen irregular undated mounds, possible evidence of quarrying	In the event of encroachment of the sea and erosion, loss of historic site.	No	Historical value	Local	Н	Broader society	Foreshore erosion		No	Where possible, minimise the use of coastal management measures that exacerbate the rate of foreshore erosion
2 Foreshore	MNF43017	Undated parallel linear banks	In the event of encroachment of the sea and erosion, loss of historic site.	No	Historical value	Local	Н	Broader society	Foreshore erosion		No	Where possible, minimise the use of coastal management measures that exacerbate the rate of foreshore erosion
2 Foreshore	MNF43029	Late post medieval sea defence bank	In the event of encroachment of the sea and erosion, loss of historic site.	No	Historical value	Local	Н	Broader society	Foreshore erosion		No	Where possible, minimise the use of coastal management measures that exacerbate the rate of foreshore erosion
2 Foreshore	MNF45983	Undated mooring posts or remains of groyne	In the event of encroachment of the sea and erosion, loss of historic site.	No	Historical value	Local	Н	Broader society	Foreshore erosion		No	Where possible, minimise the use of coastal management measures that exacerbate the rate of foreshore erosion
2 Foreshore	MNF42976	Earthworks and cropmarks of possible post medieval salt production site	In the event of encroachment of the sea and erosion, loss of historic site.	No	Historical value	Local	Н	Broader society	Foreshore erosion		No	Where possible, minimise the use of coastal management measures that exacerbate the rate of foreshore erosion
2 Foreshore	MNF48498	Possible World War Two wall	In the event of encroachment of the sea and erosion, loss of historic site.	No	Historical value	Local	Н	Broader society	Foreshore erosion		No	Where possible, minimise the use of coastal management measures that exacerbate the rate of foreshore erosion
2 Foreshore	RCZA222	Peat and grey cley eroding (prehistoric landsurface)	In the event of encroachment of the sea and erosion, loss of prehistoric landsurface	No	Historical value	Regional	Н	Broader society	Foreshore erosion		No	Where possible, minimise the use of coastal management measures that exacerbate the rate of foreshore erosion
2 Foreshore	MNF45991	Undated wooden groyne on Hunstanton Beach	In the event of encroachment of the sea and erosion, loss of historic site.	No	Historical value	Local	Н	Broader society	Foreshore erosion		No	Where possible, minimise the use of coastal management measures that exacerbate the rate of foreshore erosion
3 Erosion	MNF1145	Mesolithic flint artefacts and Middle Saxon inhumations at Gasworks Pit	In the event of encroachment of the sea and	No	Historical value	Regional	Н	Broader society	Coastal erosion		No	Minimise disturbance from coastal management measures and
			erosion, loss of historic site.				l	1				protect from loss where sustainable.

PDZ	Threat	ID	Description	Issue Associated with Feature	Affect policy?	Benefits Why is issue important	Scale	Issue Type / Theme	Who are the beneficiaries ?	What could effect its value?	Is there enough of this benefit?	Potential for substitution	Objective
B	Erosion	MNF1267	Roman features and finds from cliff face at Hunstanton	In the event of encroachment of the sea and erosion, loss of historic site.	No	Historical value	Local	Н	Broader society	Coastal erosion		No	Minimise disturbance from coastal management measures and protect from loss where sustainable.
E	Erosion	MNF41909	World War Two bomb craters and slit trenches	In the event of encroachment of the sea and erosion, loss of historic site.	No	Historical value	Local	Н	Broader society	Coastal erosion		No	Minimise disturbance from coastal management measures and protect from loss where sustainable.
E	Erosion	MNF38402	Boston and Lincoln Squares	In the event of encroachment of the sea and erosion, loss of historic site.	No	Historical value	Local	Н	Broader society	Coastal erosion		No	Minimise disturbance from coastal management measures and protect from loss where sustainable.
E	Erosion		Hunstanton Conservation Area	In the event of encroachment of the sea and erosion, loss of historic site.	Yes	Historical value and landscape	National (Conservation Ar	Н	Broader society	Coastal erosion and coastal management measures		No	Avoid visual and physical disturbance from coastal management measures and protect from erosion where sustainable.
F	Flooding	MNF1145	Mesolithic flint artefacts and Middle Saxon inhumations at Gasworks Pit	In the event of increased coastal flooding, potential deterioration to the site/structure.	No	Historical value	Regional	Н	Broader society	Extreme coastal flooding		No	Minimise disturbance from coastal management measures and protect from flooding where sustainable
F	oreshore	MNF56632	New Hunstanton Pier	In the event of encroachment of the sea and erosion, loss of historic site.	No	Historical value	Local	Н	Broader society	Foreshore erosion		No	Where possible, minimise the use of coastal management measures that exacerbate the rate of foreshore erosion
F	oreshore	MNF1145	Mesolithic flint artefacts and Middle Saxon inhumations at Gasworks Pit	In the event of encroachment of the sea and erosion, loss of historic site.	No	Historical value	Regional	Н	Broader society	Foreshore erosion		No	Where possible, minimise the use of coastal management measures that exacerbate the rate of foreshore erosion
E	Erosion	MNF47480	Possible World War Two structure	In the event of encroachment of the sea and erosion, loss of historic site.	No	Historical value	Local	Н	Broader society	Coastal erosion		No	Minimise disturbance from coastal management measures and protect from loss where sustainable.
E	Erosion	MNF41921	Probable medieval and post medieval banks and ditches	In the event of encroachment of the sea and erosion, loss of historic site.	No	Historical value	Local	Н	Broader society	Coastal erosion		No	Minimise disturbance from coastal management measures and protect from loss where sustainable.
E	Erosion	MNF24939	World War Two gun emplacements at Hunstanton Coastal Battery	In the event of encroachment of the sea and erosion, loss of historic site.	No	Historical value	Local (Group)	Н	Broader society	Coastal erosion		No	Minimise disturbance from coastal management measures and protect from loss where sustainable.
E	Erosion	MNF41679	Hunstanton World War Two Coastal Battery	In the event of encroachment of the sea and erosion, loss of historic site.	No	Historical value	Local (Group)	Н	Broader society	Coastal erosion		No	Minimise disturbance from coastal management measures and protect from loss where sustainable.
E	Erosion	MNF23514	World War Two Royal Navy pillbox and observation tower	In the event of encroachment of the sea and erosion, loss of historic site.	No	Historical value	Local (Group)	Н	Broader society	Coastal erosion		No	Minimise disturbance from coastal management measures and protect from loss where sustainable.
E	Erosion	MNF46562	Undated pits or natural features	In the event of encroachment of the sea and erosion, loss of historic site.	No	Historical value	Local	Н	Broader society	Coastal erosion		No	Minimise disturbance from coastal management measures and protect from loss where sustainable.
E	Erosion	MNF4372	Two Bronze Age pits	In the event of encroachment of the sea and erosion, loss of historic site.	No	Historical value	Local	Н	Broader society	Coastal erosion		No	Minimise disturbance from coastal management measures and protect from loss where sustainable.
E	Erosion	MNF41689	World War Two gun emplacement	In the event of encroachment of the sea and erosion, loss of historic site.	No	Historical value	Local	Н	Broader society	Coastal erosion		No	Minimise disturbance from coastal management measures and protect from loss where sustainable.
E	Erosion	MNF1274	Post medieval field boundary bank or Roman road	In the event of encroachment of the sea and erosion, loss of historic site.	No	Historical value	Local	Н	Broader society	Coastal erosion		No	Minimise disturbance from coastal management measures and protect from loss where sustainable.
E	Erosion		Hunstanton Conservation Area	In the event of encroachment of the sea and erosion, loss of historic site.	Yes	Historical value and landscape	National (Conservation Ar	Н	Broader society	Coastal erosion and coastal management measures		No	Avoid visual and physical disturbance from coastal management measures and protect from erosion where sustainable.
E	Erosion	221212/MNF1291	St Edmund's Chapel	In the event of encroachment of the sea and erosion, loss of historic site.	Yes	Historical value and landscape	National (Listed Building)	Н	Broader society	Coastal erosion and coastal management measures		No	Avoid visual and physical disturbance from coastal management measures and protect from erosion where sustainable.
E	Erosion	221217/MNF1290	Hunstanton Lighthouse	In the event of encroachment of the sea and erosion, loss of historic site.	Yes	Historical value and landscape	National (Listed Building)	Н	Broader society	Coastal erosion and coastal management measures		No	Avoid visual and physical disturbance from coastal management measures and protect from erosion where sustainable.
F	oreshore	MNF38608	Wreck of the Sheraton, Hunstanton beach	In the event of encroachment of the sea and erosion, loss of historic site.	No	Historical value	Local	Н	Broader society	Foreshore erosion		No	Where possible, minimise the use of coastal management measures that exacerbate the rate of foreshore erosion
l F	Foreshore	MNF45993	World War Two concrete on Hunstanton beach	In the event of encroachment of the sea and erosion, loss of historic site.	No	Historical value	Local	Н	Broader society	Foreshore erosion		No	Where possible, minimise the use of coastal management measures that exacerbate the rate of foreshore erosion